



Article Urban Heat Islands in Bahrain: An Urban Perspective

Islam Elghonaimy ^{1,*} and Wisam E. Mohammed ²

- ¹ Department of Architecture and Interior Design, College of Engineering, University of Bahrain, Sakhir Campus P.O. Box 32038, Bahrain
- ² Department of Landscape Architecture, College of Architecture and Planning, Imam Abdulrahman Bin Faisal University, P.O. Box 1982, Dammam 31441, Saudi Arabia; wemahmoud@iau.edu.sa or wisam.mohammed@gmail.com
- * Correspondence: eslam_elghonaimy@yahoo.com

Received: 17 March 2019; Accepted: 10 April 2019; Published: 22 April 2019



Abstract: Cities across the Arab Gulf region, especially those in Bahrain, have undergone a notable transformation by virtue of the rapid urbanization of the region. Thus, the characteristics of these cities have encountered massive transformation. Accordingly, both governmental and non-governmental projects are authorized for collaborative work to meet the accelerating demands resulting from the increase in population in the Kingdom of Bahrain. However, such projects have been neglected due to other crucial environmental issues. For instance, these projects have resulted in excessive carbon dioxide gaseous emissions. Consequently, these cities are left to suffer from disregarded public spaces and a limited percentage of designed urban open spaces. The case in Bahrain can be summarized as suffering from an absence of the three pillars of sustainability. This has been a fertile ground for the emergence of various urban devastations, among which the "Urban Heat Island" phenomenon adversely affects the urban context of the city. This research investigates these problems, offering propositions to control Urban Heat Islands (UHIs) in Bahrain. Moreover, it aims to recognize the effect of Green Roof Systems in terms of sustainability in order to mitigate UHIs and reduce the threat of Global Warming.

Keywords: sustainability; heat island; green roof

1. Introduction

Arab Gulf region cities have similar significant economic, social and environmental characteristics. At the beginning of 1930, oil was discovered in the Arab Gulf region. Significant changes occurred to the social and economic characteristics, which have led to urban growth that caused significant problems in the Arab Gulf region in general and Bahrain in particular. In addition, it continues to experience increasing pressures associated with growth in industries at different levels [1]. With the large increase in population, inhabited areas have expanded with the rapid urban growth in Bahrain, which is mainly dependent on oil as a major economic catalyst and force.

Energy consumption is continually increasing to satisfy the accelerated needs of the urbanization process, which is relatively high compared to the World average. People in their daily activities attribute this increase in part to the subsidized energy prices, as well as to excessive use of resources. For example, oil production and refining comprise 56.4% of state revenue. In the last few years, dependence on oil has decreased and revenue from the non-oil sectors is gradually increasing. However, revenue from oil will dominate for years to come [2]. Unfortunately, based on the changing of economic resources, urban development is increasingly progressing in a nonstable manner.

However, the old housing areas have witnessed a variety of improvements. Due to its small size, the State experiences mixed development, industrial areas being located close to residential

areas. Consequently, the major impact attributable to energy generation was the changing of consumption patterns.

Accordingly, the residents' lives within such cities are at risk, due to the deteriorating standards of living resulting from haphazard urbanization. There is an ongoing increasing rate of non-renewable energy consumption in infrastructure issues and services and increased consumption of fossil fuels to operate electrical power plants, sewer plants treatments and water desalination plants, which are serving the civic activities. Besides, there is notable environmental pollution resulting from the adoption of improper methods of waste treatment within urban residential areas [3].

The growing consumption of energy to serve humanity's needs, which has disproportionately increased within urban areas, has caused many environmental problems. It has reinforced the urgency to adhere to sustainable urban development plans in many countries. Unfortunately, this problem is prevalent in modern cities in the Arab Gulf region, including Manama [4].

To provide some background information, Bahrain is an archipelago of 36 low-lying islands and shoals and is a nation of dynamic social and ecological systems, as well as a plethora of accompanying climate-related challenges [5]. Manama was selected to be the case study for this research because it is the capital of kingdom of Bahrain and one of the oldest urban settlements in the Arab Gulf region. However, the old housing areas have witnessed a variety of developments. Due to its small size, the State has experienced unplanned development, industrial areas being located close to residential areas. Consequently, the major impact was the changing of the consumption patterns cause by increased energy generation. Manama has many urban developing projects, each involving construction of many infrastructure projects. Moreover, many indicators have shown that there are environmental problems detected, which need urgent solutions to control such environmental problems. Urban heat islands (UHIs) and the impacts of Global warming have been sweeping phenomena in Manama and the Bahraini coastal cities [6]. A UHI is defined as an urban area distinguished by its high temperature compared to its surrounding neighborhood and countryside temperature. Lack of vegetation cover and impervious surface dominance are the main factors behind the rise of UHIs [7]. Unfortunately, there are not enough studies about UHIs and their impacts in Bahrain or other Arabian Gulf countries.

Like other settlements in the region, Manama has shown continuous urban expansion since the rise of the oil era. Bahrain is an island state, which means that it suffers from limitations of land for urban growth and it should adapt vertical urban expansion [8]. These conditions are perfect for a UHI to appear. These conditions were investigated and documented using remote sensing technology by Mohammed and Elghonaimy [9]. A UHI is detected within urban settlements when higher temperature recordings in some places exceed their surrounding areas [10].

Considering the world climatic changes, the UHI is a critical and complex consequent phenomenon, which can shorten human life expectancy, deteriorate the environmental quality and give rise to economic recession. The Economic Vision 2030 for Bahrain was launched in October 2008, striving to ensure the future economic sustainability of the Kingdom. To contribute to the realization of this Economic Vision, as well as the fulfilment of the Government Action Plan, a new eGov strategy was commissioned. This eGov strategy is considered a priority to control the consumption of non-renewable energy due to unauthorized urban development [4]. Moreover, The National Plan is proposed to manage the development of Bahrain, seeking to make it a prosperous and innovative country compatible with the 21st Century. The plan addresses several issues such as natural resource preservation, infrastructure development and housing reformation. It also denounces the lack of zoning and dearth of public open space, assuring the need for enhanced urban spaces. The National Plan of Bahrain has illustrated ten key strategies that deal with urban development, the control of real estate manipulation, natural resource protection and guaranteed public access to open space and the waterfront [11]. This research focuses upon studying Urban Heat Islands in Bahrain from an urban perspective, considering the impact of urban density and limitations of public spaces as main factors behind the rise of urban heat islands in Bahrain.

This research is part of a scientific project that aims to investigate the urban heat island from different aspects. Therefore, the objective of this research is to illustrate the accruing of urban heat islands in the Capital Governorate, Manama city. Moreover, the research reviews the urban activities to point out the main deficiencies giving rise to these urban heat islands and proposes adequate guidelines for controlling UHIs.

2. Methodology

2.1. Study Area

Manama City is the capital of the kingdom of Bahrain and one of the oldest cities in the Arab Gulf Region. Manama city, as shown in Figure 1, is located in the northeast corner of Bahrain. The population density in the kingdom of Bahrain is high. Manama city, as the capital city in the kingdom, has the most economical, social and cultural activities [12].

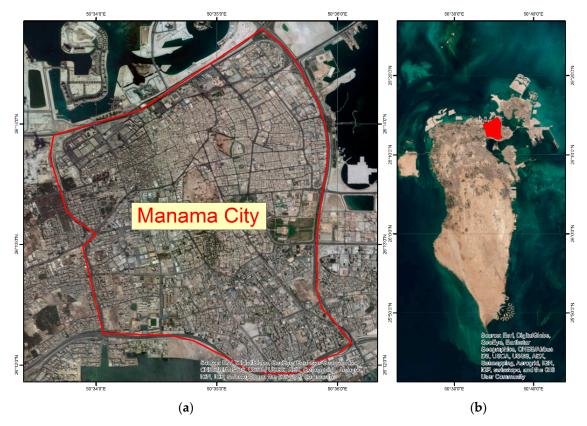


Figure 1. Study area. (a) Manama Capital City. (b) Location of Manama in the Kingdom of Bahrain.

2.2. Remote Sensing Data

For the purpose of this research, a multispectral remote sensing image collected by the Sentinel 2B MSI satellite was downloaded from the United States Geological Survey (USGS) Earth Explorer portal on 19 February 2018. The processing level of the data was level-1C, meaning that the data was orthorectified and radiometrically corrected. Bands number 2, 3, 4 and 8 were selected for use in this research work. These bands were selected because they cover the visible and near infrared regions in the electromagnetic spectrum and have a fine spatial resolution equal to 10 m that make these bands suitable for extracting land cover themes.

In addition, land surface temperature (LST) maps for the kingdom of Bahrain, which were produced by Mohammed and Elghonaimy [9], were used to investigate the spatial relationship between urban heat islands and other urban factors. Thematic maps were extracted from Landsat 8 TIR 10 band for winter 2017 and summer 2018. Considering the climate of Bahrain—long, hot, humid summers

and short, dry winters, with very short Spring and Autumn seasons no longer than two weeks for each—land surface temperature maps for the above-mentioned dates represent the surface temperature geographic patterns for most of the year. Sentinel 2B MSI and LST maps were cropped to match the Manama Metropolitan Area in the north of Bahrain.

2.3. Mapping Land Cover

To map land cover in the study area, a list of five classes was designed to describe land cover conditions, as shown in Table 1. Four training areas for each class were selected to represent the land cover class in order to create land cover signatures. The generated signatures were fed into the Spectral Angle Mapper Classifier in ENVI 5.3 software to produce a thematic land cover map.

Class	Description		
Vegetation	Any area covered with vegetation regardless of whether the origin of this vegetation is natural or cultivated.		
Buildings	Urbanized area regardless of its specific land use.		
Asphalt	Main roads paved using asphalt.		
Artificial Soil	Coastal areas reclaimed by soil imported from another place.		
Natural Soil	Dry and wet bare soil dominant with sand, clay, silt and exposed sand stones.		

Table 1. Land cover classification scheme used in this study.

To evaluate the accuracy of the classification process, 800 points were generated in ArcGIS 10.5 using Create Random Points tool. These points covered the study area and were distributed randomly. For each point, the land cover class on the ground was compared to that on the thematic land cover map. The result of this comparison was used to create an accuracy matrix, which was used to evaluate the accuracy of the produced land cover map.

2.4. Evaluation of Solid/Void Conditions

The following analytical approach depended on two hypotheses. The first hypothesis was that a "void" condition was defined as any pixel with no specific land use. The second hypothesis was that the classes that indicated artificial soil and natural soil could be re-described as void.

The analytical approach used in this work to evaluate the conditions of solid/void in the study area was developed based on the analytical strategy of forest fragmentation reported by Riitters et al. [13]. The model began with creation of a binary map to show solid versus void by reclassifying the land cover map. In the solid/void map, any pixel labelled with 0 represented a solid and any pixel labelled 1 represented a void.

Pixels of the classified land cover map were recoded, with all pixels belonging to artificial soil and natural soil recoded as one category and labelled void and all pixels belonging to the building, vegetation and asphalt categories recoded to zero and labelled as solid.

Figure 2 shows the concept of reclassifying the land cover thematic map to produce the solid/void binary map.

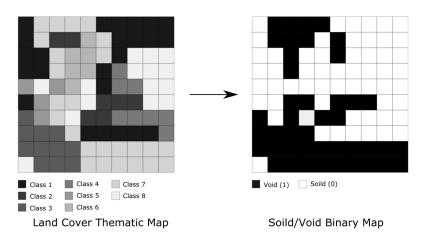


Figure 2. Conceptual chart showing the reclassification of land cover thematic map to solid/void binary map.

A 3×3 moving window was applied to the binary solid/void map to calculate the average pixel value in the window and then it was multiplied by the original value in the binary map. The average pixel value in the kernel of a 3×3 moving window represented the density of the void phenomena in this kernel. Multiplication by the kernel pixel value in the solid/void map removed from the calculation all pixels that represented solid phenomena that were labelled zero. This procedure produced a space density map for void phenomena, which is shown in Figure 3. The Focal Statistics tool in ArcGIS 10.5 was used to produce the average value kernel image and the space density map was produced by multiplying the average value kernel image by the solid/void binary map using the Raster Calculator tool in the same software.

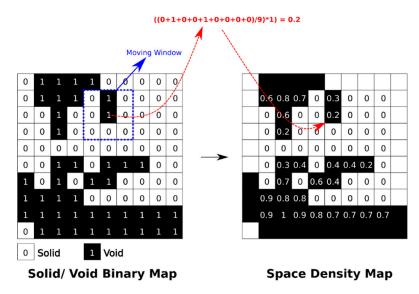


Figure 3. Conceptual chart showing the production of a space density map using moving window and average filter on a soil/void binary map.

Three types of space could be identified using the space density map, using the following simple rule:

$$Type = \begin{cases} Island Space & \text{if } 0 < \text{Density} \le 0.2 \\ Linear Space & \text{if } 0.2 < \text{Density} \le 0.4 \\ Patch Space & \text{if } 0.4 < \text{Density} \le 1 \end{cases}$$
(1)

This simple rule was applied using the Reclassify tool in ArcGIS 10.5 and a map was created that showed the anatomy of space in the study area.

3. Results

The rapid urban development and the economic changes in Bahrain cities in general and in Manama in particular, has led to urban concentration of activities. These urban development activities, in terms of quantity and quality, are characterized by the unplanned and haphazard distribution of land uses. Moreover, these developments suffer from the limited area of land for infrastructure and services to serve future urban expansion.

Consequently, Manama is suffering from the conflict between land uses in many ways, such as an imbalance between the needs and the available capabilities of land, overcrowded urban patterns and the unplanned mix of land uses, which are major urban problems. Furthermore, the skyline of the buildings in the area varies tremendously; where some buildings reach five stories high, others have only one floor, which leads to ventilation problems. The absence of proper housing conditions in the city's residential areas causes many environmental problems. Some indicators of the deterioration of the urban environment have also been found.

This conflict resulted from clashes between development policy, which targets huge changes, the strategic plans that limit urban areas and resources and the action plans implementing the Strategic Bahrain Master Plan. This clash led to missed coordination between the three levels and affected negatively the quality of urban life in Manama city, as outlined in the following sections.

3.1. Urban Heat Islands

As explained earlier, Manama, the capital of the Kingdom of Bahrain, is considered the main hub of social and economic activities in Bahrain and is significant in terms of political activities. Historically and geographically, Manama's significance extends to the cities across the Arab Peninsula in general. Moreover, from the analysis it was concluded that the scattered UHIs in Bahrain were presented clearly in general and in Manama in particular. For two different seasons, the study showed these thermal pockets in summer and winter for Land Surface Temperature (LST).

Figure 4 shows the distribution of land surface temperature over Manama City in the winter of 2017. The red spots point to these areas, which had exceptionally high temperature compared to their neighborhoods, considering the regular average temperature at this time of the year. Figure 5 shows the same phenomena in summer 2018.



Figure 4. Land surface temperature (LST) over Manama City in the Winter of 2017.



Figure 5. LST over Manama City in the summer of 2018.

Urban heat islands were defined, based on this data, to be the areas with the most extreme temperature in the area. The areas with land surface temperatures over 25 °C were labelled as winter urban heat islands and the areas with land surface temperatures over 45 °C were labelled as summer urban heat islands. Figures 6 and 7 show the urban heat islands in Bahrain city in winter and summer, respectively. It is evident that the areas of urban heat islands in the summer were larger than those in the winter. The area of urban heat islands in the winter was 0.4203 km², whereas in the summer it was 0.909 km².

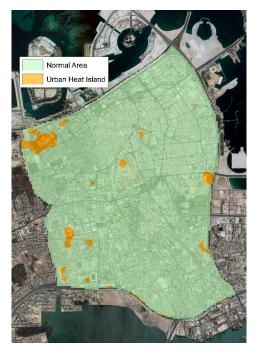


Figure 6. Urban heat islands over Manama City in the Winter of 2017.

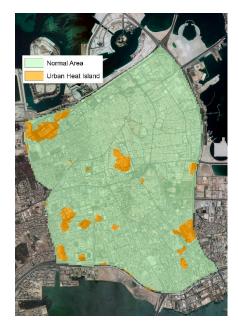


Figure 7. Urban heat islands over Manama City in the Summer of 2018.

3.2. Land Cover

From analyzing the site visits and observation of the collected data about the Capital governorate urban pattern, it is evident that Manama is suffering from conflict in land uses. This conflict resulted from the clash between the general policy and the action plans. Moreover, it showed that the city suffers from a shortage of proper design and use of the urban open spaces and greenery at various areas of the city, which is leading to an acceleration of the emergence of the heat islands phenomenon. In Figures 6 and 7, the study shows the exact pockets of the urban heat islands within the urban fabric.

The field study examined and analyzed the thermal images to understand the reasons for the location of these pockets. It showed that one of the main pockets is located in the Manama Central Market area due to the high concentration of air conditioners as well as the small packaging workshops in the surroundings (Figure 8).

Moreover, to the east, one of the pockets is located within the sewer treatment plant zone in the "Tobly" district. In addition, in the middle and the south, some pockets are scattered due to the deteriorating percentage of green areas as well as the low ratio of vacant parts in the area, which are shown in Table 2.



Figure 8. Deterioration of the urban conditions. (a) Only asphalt as pavement and the absence of vegetation in the roads; (b) vacant areas used as car parking with no greenery as well.

Furthermore, as explained earlier, this part of the city is the old part, which faces dramatic changes regarding its economic activities. Buildings in these areas are traditional buildings with no active thermal treatments. The frequent change of social structure affects the social activities as well. Accordingly, a change of roof use from places of social gathering and activities towards places for storage and waste became a major problem for building roofs. This misuse created hazardous situations in term of causing fires and other hazards in the area (Figure 9).



Figure 9. The use of roofs as storage and waste places.

Moreover, the use of inappropriate finishing materials for the roofs, which were made of cement tiles, with the absence of thermal insulation of building facades, played the main role in spreading these thermal pockets. Dark asphalt pavements scattered without greenery in the sidewalks or the middle road islands led to the same result [14] (Figures 10 and 11).

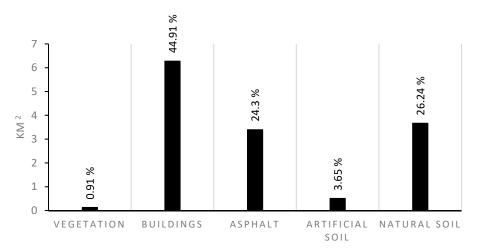


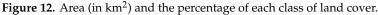
Figure 10. Improper finishing materials for pavement used in the dark asphalt places.



Figure 11. The use of the improper finishing materials for the roofs and building facades.

The rapid urbanization and change of land use patterns led to loss of one of the significant characteristics of the old city. Losing road orientations and changing the staggering of building heights led to a low percentage of airflow and increased the humidity in the area, which also increased the air temperature as well [14]. The area occupied by each land cover class in km² is shown in Figure 12, while Figure 13 shows the land cover thematic map for the study area. It is evident that the dominant terrestrial land cover class was the buildings class (45%), then the natural soil (26%) and then Asphalt (24%). Within the pilot study, Vegetation and artificial soil were tiny areas. They together represented about 5% of the total area of Bahrain.





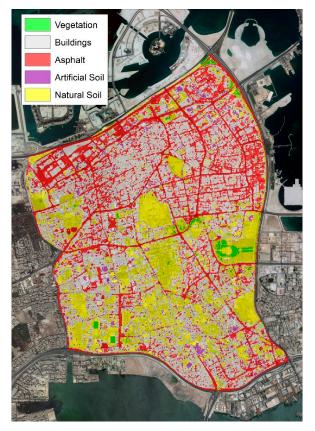


Figure 13. Land cover classes over Manama City.

Comparing the land cover pattern inside urban heat islands to their inside common area highlighted the relationship between urban heat island and some urban factors. Table 2 shows the area of the

land cover classes inside urban heat islands and inside the average field in square kilometer in winter, where Table 3 shows the same subject but in summer.

Table 2. Area of land cover classes inside urban heat islands (UHIs) and neighboring area in square kilometers in Winter.

Туре	Vegetation	Buildings	Asphalt	Artificial Soil	Natural Soil	Total
neighboring area	0.1206	6.1515	3.2661	0.5148	3.4902	13.5432
UHI	0.0027	0.1476	0.1188	0.0099	0.1305	0.4095
Total	0.1233	6.2991	3.3849	0.5247	3.6207	13.9527

Table 3. Area of land cover classes inside urban heat islands (UHIs) and neighboring area in square kilometers in Summer.

Туре	Vegetation	Buildings	Asphalt	Artificial Soil	Natural Soil	Total
neighboring area	0.1206	6.0408	3.2004	0.5022	3.1968	13.0608
UHI	0.0027	0.2583	0.1845	0.0225	0.4239	0.8919
Total	0.1233	6.2991	3.3849	0.5247	3.6207	13.9527

The area of UHIs in winter season in Manama city was about 0.4 km², which was less than 3% of the total Manama city area. The dominant land cover classes were Buildings, Asphalt and Natural Soil. Note that the area of vegetation in the urban heat islands was less than 0.02% of total area of Bahrain but inside the neighboring area, the percentage of vegetation was about 0.7% of Manama's area.

In the summer season, the area of urban heat islands in Manama city enlarged to 0.9 km^2 , which was about 6.4% of the Manama area. The dominant land cover classes were still Buildings, natural soil and Asphalt. The vegetation percentage was still less than 0.02% of the Manama area.

3.3. Solid and Void

Following what was explained earlier in Section 3.1, most of the urban pattern has become a "concrete forest" with a shortage of greenery. It was observed that most of the roofs lost some necessary features as well; however, the concept of "ECO" technology is essential in designing smart and green roofs. It is now one of the trends leading to sustainability in countries [15].

Figure 14 shows the solid/void binary map over the study area. It was evident that the eastern part of the study area, where the central and older parts of the Bahrain Metropolitan area are located, were predominantly solid. Conversely, in the western part, void spaces were dominant. The area occupied by solid was 9.67 km² or 69% of the Manama area, whereas the void was 4.3 km² or 31% of the Manama area.

Applying the simple rule mentioned in Equation (1) to the solid/void binary map produced the space density map, which was used to create a map of solid and void types that is shown in Figure 15. Figure 15 shows every solid/void type and their area in km². The dominant void type was patch space. However, the island and linear space types occupied a small area comparing to this area occupied by patch space.

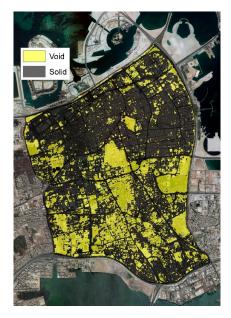


Figure 14. Distribution of solid and void areas over Manama city.

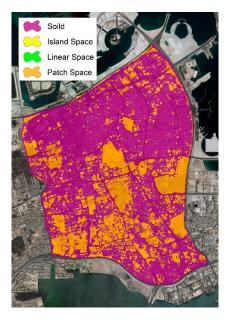


Figure 15. Types of solid and void areas over Manama city.

Overlaying solid and void maps to maps of urban heat islands in winter and summer showed the influence of solid and void areas in urban heat islands. Table 4 shows the area distribution of solid and void in urban heat islands and the neighboring area in winter, while Table 5 shows the same information but in the summer. The areas in these tables were calculated in square km.

In winter, inside urban heat islands, solid was 0.26 km^2 , whereas void was about 0.14 km^2 . This means that in winter, urban heat islands consisted of approximately twice the solid area as the void area. In summer, the area of urban heat islands increased and the solid occupied about 0.44 km^2 , which was similar to the void area (Figure 16).

Table 4. The areas of solid and void inside urban heat islands and inside neighboring areas in km² in the Winter.

Туре	Void	Solid
Neighboring area	4.1256	9.4176
UHI	0.1431	0.2664

Table 5. The areas of solid and void inside urban heat islands and inside neighboring areas in km² in the Summer.

Туре	Void	Solid
Neighboring area	3.8196	9.2412
UHI	0.4491	0.4428

Moreover, in the study areas, observations were made as to why urban heat islands were varying between the Central Market, infrastructure plants (water desalination, sewer treatments and power plants) and the scattered workshops and the small industrial activities (glass and metal workshops) [16].

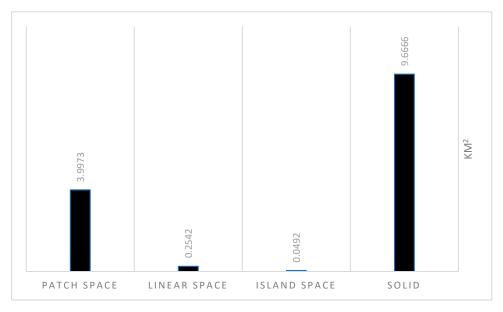


Figure 16. Solid and void type areas over Manama in km².

4. Discussion

Based on the previous results from the practical study, the UHI area in Manama City is less in the winter than in the summer, which means that the microclimate of Manama City is a hidden factor in the phenomenon of urban heat island increase.

UHIs of Manama city are distinguished by two main characteristics. First, there is a dominance of artificial land cover, like buildings and asphalt and little vegetation land cover (Figure 17).

Second, the void area is less than or equal to the solid area, which results in a problem in the ventilation of the urban heat islands. Roofs of buildings are the most exposed parts to environmental conditions in terms of heat absorbance and transmission towards buildings. Therefore, with the low ratio of greenery in the area, it is necessary to find a way to increase the missing greenery but the area suffers from the low percentage of vacant areas that could be used as parks (Figures 18 and 19).



Figure 17. Missing the "ECO" vision in the designing of the open spaces in the zone of the new buildings. (a) Missing the thermal insulation for buildings' facades; (b) the dominance of artificial land cover like asphalt and a scarcity of vegetation land cover.



Figure 18. The void area is less or equal than the solid area.



Figure 19. The absence of sustainability. (**a**) The use of asphalt to cover the open spaces even in the large areas. (**b**) The use of concert tiles in paving the playing areas.

Consequently, the concept of sustainability should be in the vision of the proposed solutions and should be considered while presenting the general guidelines for controlling urban heat islands in Manama. In particular, the "ECO" concept is significant in treating the roofs, facades and building materials of the power, sewer and potable water plants, as well as in methods of paving roads and using materials.

Moreover, there is an acute need to examine the UHI in Bahrain in general and in Manama in particular. Priority should be given to solving conflicts between developing policy and strategy plans and implementing action plans to manage Manama urban development as follows:

- i. Kingdom (Regional) level: The subject of controlling UHIs should be added to the annual review for the Bahrain national strategy 2030. In addition, accurate coordination between the infrastructure facilities and the urban activities should be organized.
- ii. City (Governmental) level:

- a. Enhancing the characteristics of the open spaces and developing landscape architecture work in terms of social, economic and environmental facilities.
- b. Removing the causal sources of thermal pockets in districts.
- c. Relocating the Central Market, scattered workshops and the small industrial activities in some areas (glass and metal workshops).
- iii. Districts (Neighborhood) level:
 - a. Considering a monitoring plan of thermal pockets within the urban context.
 - b. Preparing a 'comprehensive action' plan targeting the improvement of the vacant lands and the planned open spaces within the Manama urban context.
 - c. Increasing the greenery ratio in the study area could be done in many ways, such as designing a green envelop for buildings in terms of green roofs and green facades. In addition, having greenery for roofs and facades of the buildings is significant as an insulation system.
 - d. Organizing design guidelines for using green envelops for building roofs and facades to treat the existing concrete forest.
 - e. Using alternative materials for street paving different from the existing asphalt.

Author Contributions: The corresponding author, I.E., proposed the principal topic, spearheaded the field work and urban analysis and organized all the work. W.E.M. contributed to image processing, algorithm development and adaptation and GIS and mapping. Both authors participated in the writing and editing of the manuscript.

Funding: This research received no external funding.

Acknowledgments: Special thanks to the Deanship of Graduate Studies and Scientific research at the University of Bahrain for the academic support for this research paper via Scientific Research Project number 2014/8 and special appreciation to the respective research assistants, Architects Needa Javed and Huma Mohamed, for their efforts within the research.

Conflicts of Interest: The authors declare no conflict of interest.

References

- 1. Gulf Regional Planning Advisory Committee. *Gulf Regional Development Plan;* Gulf Regional Planning Advisory Committee: Manama, Bahrain, 2000.
- 2. United Nations. Bahrain country profile. In Proceedings of the Johannesburg Summit 2002, World Summit on Sustainable Development, Johannesburg, South Africa, 26 August–4 September 2002.
- 3. Henninger, S.; Elmarsafawy, H.; Tobias, K. Bahrain region greenery. *J. Environ. Prot.* **2015**, *6*, 929–934. [CrossRef]
- 4. Bahrain.bh. Kingdom of Bahrain: National eGovernment Strategy 2016, eGovernment towards a better life. Summary. Available online: https://www.bahrain.bh/wps/wcm/connect/fc54be3a-a0d6-43ef-9cbe-7ab640c58 1d3/New+eGovernment+Strategy+2012-2016.pdf?MOD=AJPERES (accessed on 3 February 2019).
- 5. Kingdom of Bahrain, General Commission for the Protection of Marine Resources, Environment & Wildlife. *Bahrain's Initial Communications to the United Nations Framework Convention on Climate Change*. Volume I: Main Summary Report. Available online: https://unfccc.int/resource/docs/natc/bahrnc1.pdf (accessed on 19 April 2019).
- 6. Elghonaimy, I.; Javed, N. Concomitant of global warming and land reclamation: Designing a new interface between human kind and sea. In Proceedings of the International Conference on Industrial Engineering and Operations Management (IEOM), Pretoria, South Africa, 29 October–1 November 2018; pp. 2175–2186.
- 7. Gartland, L. *Heat Islands: Understanding and Mitigating Heat in Urban Areas;* Earthscan: London, UK; Sterling VA, USA, 2012.
- 8. Geospatial Technologies and Human Rights Project. Investigating Land Use and Land Cover Change in Bahrain: 1987–2013. Available online: https://www.aaas.org/resources/investigating-land-use-and-land-cov er-change-bahrain-1987-2013 (accessed on 2 February 2019).

- Mohamed, W.; Elghonaimy, I. Green Roof: Facing global warming and Achieving Sustainable city in Arabian Gulf Regions; Scientific Research Project Number 2014/8; Funded by Deanship of Scientific Research; University of Bahrain: Zallaq, Bahrain, 2018.
- 10. Nuruzzaman, M. Urban heat island: Causes, effects and mitigation measures—A review. *Int. J. Environ. Monit. Anal.* **2015**, *3*, 67–73. [CrossRef]
- 11. SOM Consultancy Project for Bahrain. Bahrain National Planning Development Strategy. 2007. Available online: https://www.som.com/projects/bahrain_national_planning_development_strategy (accessed on 17 January 2019).
- 12. Elghonaimy, I. Landscape architecture role in mitigating negative climate change impacts upon urban environment. In Proceedings of the First Arabian Forum for Housing and Urban Developing, Subject of Quality of Urban Open Spaces and Streets, Cairo, Egypt, 20–22 December 2015.
- 13. Riitters, K.; Wickham, J.; O'Neill, R.; Jones, B.; Smith, E. Global-scale patterns of forest fragmentation. *Conserv. Ecol.* **2000**, *4*, 3. [CrossRef]
- 14. Elghonaimy, I. Visual pollution phenomena and sensitivity of residences in heritage city centers Case of: Old district of Manama city, Kingdom of Bahrain. *Int. J. Contemp. Urban Aff.* **2019**, *3*, 175–190. [CrossRef]
- 15. Al-muharraqi, K. *Bahrain National Planning Development Strategies;* Bahrain National Plan. Draft National Framework Plan; SOM, Ministry of Municipalities and Agriculture (MoMA): Manama, Bahrain, 2009. Available online: https://www.som.com/projects/bahrain_national_planning_development_strategy (accessed on 19 April 2019).
- 16. Elghonaimy, I.; Al-Haddad, M.H. Towards reviving the missing noble characteristics of traditional habitual social life: "Al-Farej" In Kingdom of Bahrain. *Int. J. Contemp. Urban Aff.* **2019**, *3*, 35–46. [CrossRef]



© 2019 by the authors. Licensee MDPI, Basel, Switzerland. This article is an open access article distributed under the terms and conditions of the Creative Commons Attribution (CC BY) license (http://creativecommons.org/licenses/by/4.0/).