



Article

A Proposed Land Exchange Algorithm for Eliminating the External Plot Patchwork

Żanna Stręk 10, Przemysław Leń 10, Justyna Wójcik-Leń 2, Paweł Postek 1,*, Monika Mika 30 and Leszek Dawid 4

- Department of Environmental Engineering and Geodesy, The Faculty of Production Engineering, University of Life Science in Lublin, Akademicka 13, 20-950 Lublin, Poland; zanna.krol@up.lublin.pl (Ż.S.); przemyslaw.len@up.lublin.pl (P.L.)
- Department of Environment and Agriculture, District Authority Office in Brzozów, 36-200 Brzozów, Poland; justynaa.wojcik@wp.pl
- Department of Land Surveying, Faculty of Environmental Engineering and Land Surveying, University of Agriculture in Krakow, 31-120 Kraków, Poland; momika@ar.krakow.pl
- Faculty of Civil Engineering, Environmental and Geodetic Sciences, Technical University of Koszalin, Śniadeckich 2, 75-453 Koszalin, Poland; leszek.dawid@tu.koszalin.pl
- * Correspondence: pawel.postek@up.lublin.pl

Abstract: In many countries of the world, rural areas are characterized by a defective spatial structure of agricultural land. The most frequent defects are large fragmentation and distribution of farmland. The fragmentation of land has been an issue widely described by many authors throughout the world. The problem of the distribution of land owned by individual farmers is slightly different, since due to the complexity of the problem this issue was not widely explored in Poland (plot patchwork) or in other countries of Europe and the world. Land fragmentation and distribution of plots in rural areas has a negative effect on the profitability and efficiency of agricultural production. Land consolidation and exchange is an operation facilitating spatial structure improvement. The authors attempted to develop a universal land exchange algorithm for eliminating the external plot patchwork. As it turns out, so far no land exchange algorithm has been developed. Specific analyses were carried out in Puchaczów commune, county of Łeczna, Lublin voivodeship in the eastern part of Poland, covering an area of 6907.80 ha, split into 15,211 plots. The chequerboard arrays method was used. The publication presents the algorithm and its practical application using a test sample. A result of the studies is a proposal concerning the exchange of land between landowners in the villages of the commune of Puchaczów. Using the algorithm, the area of individual lands in the commune, after the exchange, will increase by 172.09 ha, which is 2.5% for the area of individual lands, and 1.9% for the commune.

Keywords: spatial analysis; land fragmentation; land consolidation; plot patchwork; rural areas; GIS; algorithm



Citation: Stręk, Ż.; Leń, P.; Wójcik-Leń, J.; Postek, P.; Mika, M.; Dawid, L. A Proposed Land Exchange Algorithm for Eliminating the External Plot Patchwork. *Land* 2021, 10, 64. https://doi.org/ 10.3390/land10010064

Received: 24 November 2020 Accepted: 7 January 2021 Published: 13 January 2021

Publisher's Note: MDPI stays neutral with regard to jurisdictional claims in published maps and institutional affiliations.



Copyright: © 2021 by the authors. Licensee MDPI, Basel, Switzerland. This article is an open access article distributed under the terms and conditions of the Creative Commons Attribution (CC BY) license (https://creativecommons.org/licenses/by/4.0/).

1. Introduction

The excessive fragmentation of plots owned by a farm is one of the major factors adversely affecting the profitability of agricultural production [1]. The spatial arrangement of land owned by individual farmers in the rural areas of southern and southeastern Poland, developed by historical processes, is characterized by farms covering a small area of land and made up of fragmented and scattered plots. Fragmentation of plots, or in other words land fragmentation, is discussed both in the domestic literature [2–10] and international references [11–15]. Normally, excessive fragmentation of land has its roots in history and social and economic reality [10]. The present-day plot boundaries are a result of long-term transformations. In the reference literature, four types of land fragmentation are distinguished depending on the type of use, form of ownership, and geometric structure of plots (area, number of plots per farm, plot shape, plot elongation, lack of access to the plot, and distance from the farmer's dwelling) [12]. All the above-mentioned defects have a

Land 2021, 10, 64 2 of 15

very negative effect on agricultural production and income derived from such production. This is mainly due to the cost of transport, workload, and losses of crops connected with a small area and unfavourable plot shape [16–19]. However, it cannot be claimed that the fragmentation of land is an adverse phenomenon in all countries. The authors give some examples of where exogenous fragmentation is seen as an advantage. This is the case, for instance, in Ethiopia [20], China [21], and India [22].

In turn, long-term studies in Poland show that the plot patchwork is closely linked to the fragmentation of land (plot patchwork). It is one of the factors negatively affecting the organization, costs, and level of agricultural production [23]. With regard to the administrative division, an internal patchwork (within the limits of the village) and an external one can be distinguished. The external patchwork can occur both between respective villages and between communes, counties, voivodeships, and even between countries [24]. The analysis of the origin of plot patchworks in Poland and in other countries shows that this phenomenon is a result of a long-term historical process. Their emergence and development were a result of various causes of a legal, economic, and socio-economic nature [17,23–25]. The external patchwork is a negative phenomenon manifested in decreased labour efficiency due to time lost for accessing the scattered plots. This increases the cost of transport and, as a consequence, all agricultural production. A term associated with plot patchwork is "non-resident owners", coined by Rabczuk (1968) and later specified by Noga [23]. The division was introduced into local non-resident owners, who are owners whose land is not situated in the analyzed village in which they reside, and out-of-village non-resident owners whose land is situated in the analyzed village but who live elsewhere.

A land surveying tool used for improving the arrangement of land is the operation of consolidation and exchange of land which occurs both in Poland and many countries of Europe and the world: Netherlands [26], Cyprus [12], Slovakia [16], Czech Republic [27], China [28], Finland [29], and Northern Ghana [30], Ethiopia [31], Turkey [32]. Land consolidation is a rural management procedure aimed at creating more favourable management conditions in agriculture and forestry by improving the territorial structure of farms, forests and forestland, reasonable configuration of land, aligning the limits of real properties with the system of water irrigation structures, roads and terrain.

The problem in the procedure of land consolidation and exchange is the fact that consolidation mainly occurs within the administrative boundaries of villages. Then, the land of out-of-village non-resident owners is usually situated at the outer boundary of the village, which does not completely improve the existing plot patchwork of farms. It would be advisable to carry out land consolidation and exchange in a manner ensuring the possibility of land exchange between local non-resident owners. It should be added that in the past (in the years after World War II) exchange of land was carried out almost entirely in order to increase the surface area of land owned by the state or a cooperative. Few works were carried out to eliminate the external plot patchwork.

Such an understanding of the issue gives rise to the objective of this paper being the development and presentation of a universal land exchange algorithm for eliminating the external plot patchwork. The work contains a detailed analysis of the external plot patchwork in the study area. It pays attention to the spatial dimensions of the plot patchwork in developing the methodology of its elimination. The elimination of land, especially that owned by local non-resident owners, in the process of land exchange makes it possible to bring the land situated outside the village closer to the dwelling of the owner of such land. Previous solutions regarding land consolidation works involved only the study of out-of-village non-resident owners that, in principle, provide information about the existing defects but does not eliminate this phenomenon [23].

Study Area

General studies regarding the land of non-resident owners were carried throughout the county of Łęczna [7]. The overall area of the county (district) is 637 km² and consists of six communes (communes). The study of the size of land of non-resident owners used

Land 2021, 10, 64 3 of 15

the chequerboard arrays method which makes it possible to identify the land of out-of-village non-resident owners and that of local non-resident owners. The analysis covered all villages within the study area and three matrices were prepared for: The area of land, number of plots, and owners. Determining the area covered by the land of non-resident owners is essential to ensure the correct consolidation of land for the purposes of land exchange. The previous land consolidation works involved only a study of out-of-village non-resident owners in the village being consolidated, which does not form a basis for land exchange prior to consolidation. The commune of Puchaczów was selected for further specific surveys.

Specific surveys were carried out in eastern Poland in Lublin voivodeship, county of Łeczna, commune of Puchaczów (Figure 1). The study area is situated east of the city being the seat of the county. It consists of 15 villages. The surface area of the commune is 9158.0 ha, which accounts for 14.4% of the county surface area. The area of the commune is divided into 18,052 plots, each having an average surface area of 0.51 ha. At 31 December 2019, the commune had 5403 residents and a population density of 59 people per 1 km², which is less than the mean population density in Lublin voivodeship. The commune was selected on purpose since it is situated within the zone of impact of the municipality of Łeczna (county town) and the village of Bogdanka where a hard coal mine is located. These two locations specified above have a significant impact on the spatial structure of the private land. Therefore, the existing structure of fragmentation and dispersion of plots in the villages of that commune was analyzed in connection with the objective of the surveys, that is, determining the size of the plot patchwork and identifying the possibilities of eliminating the patchwork. The spatial location of the study area is illustrated in Figure 1.

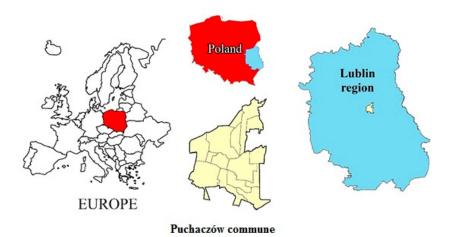


Figure 1. Spatial location of the study area in Poland.

The existing structure of fragmentation and dispersion of plots in the villages of the commune of Puchaczów was analyzed in connection with the objective of the surveys, that is, determining the size of the plot patchwork and identifying the possibilities of eliminating the patchwork. The determination of the size and its treatment revealed possibilities for land exchange. From a technical point of view, it is possible, but the basic criterion was making these possibilities real. In previous consolidation works until 1982, the external patchwork of plots owned by private individuals in the village could not be eliminated in the process of land exchange [33]. With the above-mentioned act, the legislator narrowed the notion of land exchange to the state-controlled economy only (farmer—state-controlled economy). In the process of consolidation, the problem of external plot patchwork was only partly corrected by bringing the land of non-resident owners to the boundaries of the village which they came from. Such solutions not only did not improve the management conditions but also partly deteriorated access to newly subdivided plots.

The act on consolidation and exchange of land [34] allows individuals to exchange their plots. However, the previously completed consolidation works did not involve land

Land 2021, 10, 64 4 of 15

exchange, which can also be observed in the study area. In order to accomplish the adopted aim of the study, data from the land and buildings register was used as the study material. The descriptive part of the land and buildings register provided information on: Ownership and use of land, soil quality classes of private agricultural land, number of private land property (register items), and number of plots. In addition, the land register was a source of information on: The number and place of residence of owners, overall surface area of land, and the number of constituent plots (size of land of out-of-village non-resident owners). The cadastral map was used in specific surveys to prepare a study of non-resident owners in two villages. It was a base map for visualizing the spatial distribution of land in the external plot patchwork. In addition, an inventory of all owners whose land is located outside their place of dwelling (external plot patchwork) was made. To this end, the following information was collected: Dwelling place of the owner, overall surface area of land owned, and number of plots.

2. Materials and Methods

The collected database of the analyzed villages was stratified using the chequerboard arrays method, identifying the size of plots of land owned by local and out-of-village non-resident owners. Next, a study of non-resident owners was carried out indicating the mutual relations between the surface area and structure of land in terms of possible practical applications of the land exchange process.

2.1. Fragmentation of Plots

In order to reflect the actual fragmentation of plots of private land in the study area, they were classified into eight groups according to the surface area. The analysis covered the fragmentation of agricultural real property and plots of private owners only. Surveys were carried out in eight size ranges since the average area of the plot does not reflect the adequate fragmentation in respective villages. The following surface areas were selected for analyses: Plots up to 0.10 ha, plots from 0.11 up to 0.30; 0.31–0.60 ha; 0.61–0.90 ha; 0.91–1.20 ha; 1.21–1.50 ha; 1.51–1.80 ha; and above 1.81 ha. A scrupulous analysis of the index of plots for each village was necessary for surveys presenting the fragmentation of private land. Based on this index, plots with a surface area falling within a respective size range were sought. From the point of view of agricultural production organization, the fragmentation of plots has a negative effect on the resulting income. The amount of income and, at the same time, the profitability of production is determined by the size but also shape and elongation of the plot. Theoretically, the number of plots per farm depends on the surface area of the farm, structure of agricultural land, soil quality classes, and natural terrain conditions.

Specific surveys revealed that in the surveyed commune (Figure 2), the largest number of plots fell within the range of 0.11–0.30 ha, accounting for as much as 34.0% of the number of private plots in the commune. The number of plots falling within this range is the lowest, i.e., accounts for 19.6%, in the villages of Nadrybie Wieś and Nadrybie Ukazowe.

One of the reasons behind the smallest fragmentation is that the consolidation of land in those villages took place before 1982. The highest share of plots in the size range 0.11–0.30 ha was noted in Szpica, where the plots account for 40.0%. This village, apart from having a highly fragmented land, has a very unfavourable arrangement of plots, most of which are excessively elongated, which has a negative effect on the organization of the farm's space and its economic performance. The lowest level is the size range of up to 0.10 ha, comprising 3537 plots, which accounts for 23.0% of their total number. The largest share was noted in the village of Puchaczów, being the seat of the commune, characterized by the dense building development, which results in the presence of multiple small building plots. The lowest share in this size range, i.e., 5.5%, was recorded in the village of Nadrybie Dwór. The next size range being 0.31–0.60 ha included 3080 plots, which accounts for 20.2% of their total surface area. From this range until the range 1.51–1.80, the share of the number of plots is observed to decrease along with the increase in the size range. In

Land 2021, 10, 64 5 of 15

the last range, the share of the number of plots increases to 3.3%. The largest number of plots in this range is found in the consolidated village Nadrybie Dwór (59 plots), which accounts for 23.1% of their total number in the village. The fragmentation of plots and the scattering of land is a significant problem that reduces the quality of work and life of people running farms. The studies carried out so far show that the result of excessive fragmentation is a higher cost of commuting to the field and lower income from cultivation. The exchange of land results in more rational land management and thus more effective cultivation. The Common Agricultural Policy (CAP) conducted by the European Union is focused on increasing the efficiency of agricultural production and technical progress, ensuring financial security for farmers, stabilizing the agricultural market and people living in rural areas with an appropriate level of income and living conditions. According to the European Commission, economic disparities between the current Member States, despite strong tendencies towards convergence, still persist.

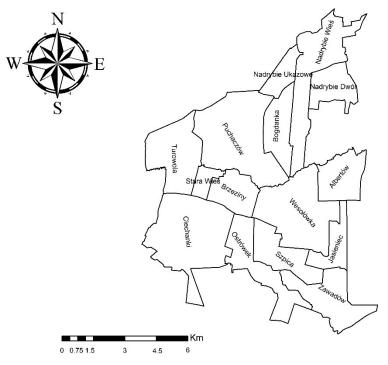


Figure 2. Spatial location of the Puchaczów commune.

2.2. Scattering of Private Plots

As the surveys show, in spite of the land consolidation works taking place in the commune of Puchaczów, the external plot patchwork was not eliminated. Detailed analyses showed that in the analyzed commune there are 3055 out-of-village non-resident owners, which accounts for 55.7% of the total number of private owners. In respective villages, the share of land of out-of-village non-resident owners is differentiated. The number of local non-resident owners from the commune of Puchaczów is also significant, as there are 1583 of them, which accounts for 28.9% of the number of private owners in that commune. A village with the largest number of non-resident owners is Wesołówka. Detailed surveys showed that 50.7% of private owners in that village come from other villages of the commune of Puchaczów. At the same time, the village is characterized by a very low share of the number of local non-resident owners (4.5%). In all the villages of the analyzed commune, the share of land of out-of-village non-resident owners from the study area remains at a fixed level. Only Wesołówka, as mentioned before, has a high share of land of out-of-village non-resident owners.

The spatial distribution of land of non-resident owners, using the example of the villages of Brzeziny and Turowola, is illustrated in Figures 3 and 4. The spatial distribution of land of out-of-village non-resident owners indicates that the plots are scattered throughout

Land 2021, 10, 64 6 of 15

the territory of the commune. The intensity with which they occur is evidence of a strong presence of owners from the town of Łęczna and the city of Lublin and those living in adjoining villages. At present, the phenomenon referred to as "spilling" of the city, or suburbanization, is more and more common. Surveys carried out in this area showed that most often these are professionally active people who move to the villages, which increases the share of people of productive age in rural areas [35]. The resettlement of city residents in rural areas is both a disadvantage and an advantage. On the one hand, it can be demonstrated that new residents generate income for the commune from local taxes, contribute to the development of enterprise and rural economy or even the cultural development of the residents of villages. On the other hand, such uncontrolled suburbanization causes disturbance to spatial order [36]. The continuous development of suburban zones gives rise to the need of transforming agricultural land into building grounds but the resources of land are limited.

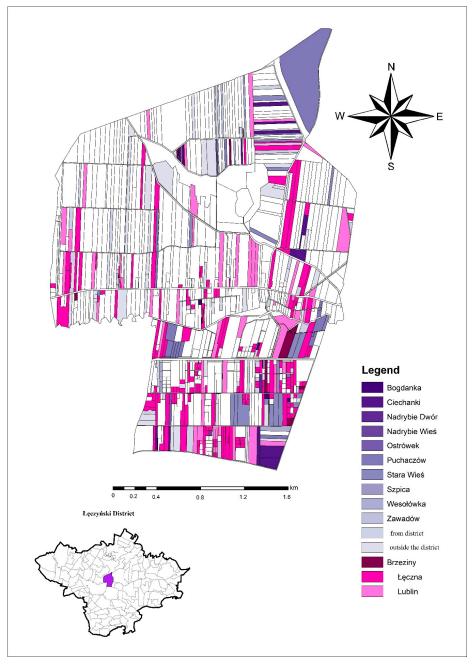


Figure 3. A study of out-of-village non-resident owners in the village of Turowola.

Land 2021, 10, 64 7 of 15

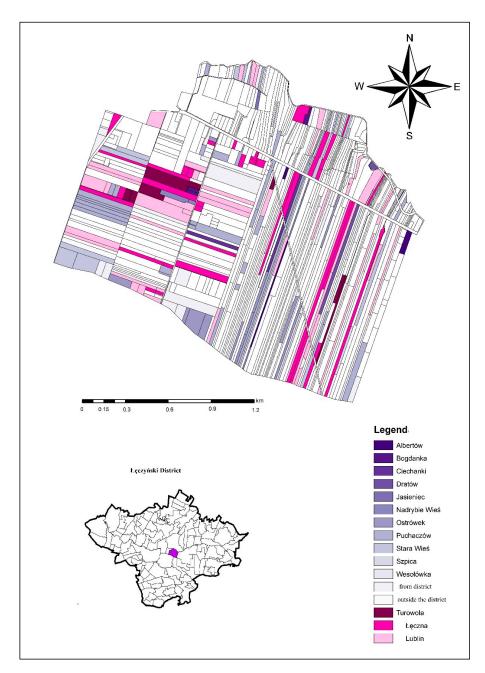


Figure 4. A study of out-of-village non-resident owners in the village of Brzeziny.

The spatial image of the structure of distribution of plots was developed using GIS tools. A significant phenomenon is the occurrence of land of out-of-village non-resident owners from the town of Łeczna and the city of Lublin, which points to a strong impact of these localities on the villages in the commune of Puchaczów. In the surveyed villages, there are 775 owners from the town of Łeczna and 385 from the city of Lublin. Their highest number is observed in the village of Turowola—owners from Łeczna account for 29.2% (155 people) and in the village of Stara Wieś owners from Lublin have a 12.4% share (18 people). The share of the residents of Łeczna and Lublin in the private land of the commune is due to the fact that these people are employed and live in the city and at the same time own building plots in the rural area or inherited the land from their parents. Recently, Turowola has been a village in which a great number of people decided to build their residential properties. Nowadays, the increase in income and transport mobility of city residents gives them the choice of living either in the city or in the country. A growing number of people make use of building plots situated in the villages in city suburbs.

Land 2021, 10, 64 8 of 15

Moreover, building houses in the suburbs make the city less crowded and generate its uncontrolled development [37].

Detailed data concerning the distribution of land of non-resident owners are presented in Table 1. The data show that the number of villages from which non-resident owners living in the county of Łeczna come from is from eight in Nadrybie Wieś to 29 in Wesołówka. Non-resident owners from more than 22 villages of the county have their plots in nine villages from the commune of Puchaczów. The number of non-resident owners who come from outside the study area and from the town of Łeczna and the city of Lublin is also significant. Their share ranges from 37% in Brzeziny to 69.4% in Puchaczów.

Table 1. Structure of distribution of land of non-resident owners in the study ar	rea.
--	------

No.	Village	Overall Number of Villages from Which Non-Resident	Number of Villag Local Non-Residen (from the Count	t Owners of Plots	Number of Localities Outside the Study Area, Including the Town of Łęczna and the City of Lublin		
		Owners of Plots Come from	Number of	%	Number of	%	
1	Nadrybie Wieś *	55	25	45.5	30	54.5	
2	Brzeziny	27	17	63.0	10	37.0	
3	Nadrybie Ukazowe *	19	8	42.1	11	57.9	
4	Stara Wieś	19	9	47.4	10	52.6	
5	Albertów *	41	25	61.0	16	39.0	
6	Bogdanka *	15	7	46.7	8	53.3	
7	Ciechanki	64	28	43.8	36	56.3	
8	Jasieniec	27	14	51.9	13	48.1	
9	Nadrybie Dwór *	33	11	33.3	22	66.7	
10	Ostrówek	50	24	48.0	26	52.0	
11	Puchaczów *	72	22	30.6	50	69.4	
12	Szpica	39	23	59.0	16	41.0	
13	Turowola **	60	25	41.7	35	58.3	
14	Wesołówka	49	29	59.2	20	40.8	
15	Zawadów	48	22	45.8	26	54.2	

^{*} Villages consolidated before 1982. ** Villages consolidated after 1982. Source: Own elaboration.

The surveys regarding the distribution of land of non-resident owners in the study area demonstrate that many people living outside the analyzed county own plots of land in that county. Table 1 does not show end totals, since localities from which non-resident owners come from recur in respective villages. If they were summed up, the result would be incorrect. The external plot patchwork (non-resident owners) in the villages of the analyzed commune, as indicated by the surveys, is a result of the rules of inheritance, dividing large estates into parcels and migration of people from rural areas to urban and industrial centers. The studies concerning the external plot patchwork show that plots of land of out-of-village and local non-resident owners in the villages of the commune of Puchaczów differ in size. Depending on the strength of impact between the villages, a higher or lower number of plots, the owners and area owned by non-resident owners is observed. Previous practice reveals that in a specific village there is no land of non-resident owners from all the surveyed villages. The external plot patchwork is surveyed using the chequerboard array method making it possible to separate the plots of land of local non-resident owners from those of out-of-village non-resident owners [38]. Due to the use of chequerboard arrays in the analysis and evaluation of the plot patchwork a matrix may be created at any level including one village, more than one village, a commune or more than one commune, depending on the level of detail we want to obtain [38]. The deficiency of land from respective villages is marked with an "x". Next, the matrix was ordered so that the biggest share of land of non-resident owners was arranged along the diagonal. Such an ordered matrix makes it possible to determine the relationship between villages and also for the whole analyzed area. Based on previous experience, it should be stated that using the above-described method in the treatment and balancing of the plot patchwork, it can be determined in a simple and clear manner how intense the scattering of private plots is. Patterns of plot patchwork occurring between villages make it possible

Land 2021, 10, 64 9 of 15

to develop a plot patchwork elimination programme. Based on detailed analyses a land exchange proposal was prepared.

2.3. Possibility of Elimination of External Plot Patchworks

Private land situated out of the dwelling place of its owners constitutes the external plot patchwork. The use of chequerboard arrays in analyzing and evaluating the presence of local and out-of-village non-resident owners provides a possibility of creating a matrix at any level- for a village, commune, county, and voivodeship. The level depends on the range of occurrence of the plot patchwork. The only drawback of this method can be when a matrix is being developed for multiple elements of the spatial structure of land to be analyzed (number of plots, items in the register, occupied surface area, plots of agricultural land, or soil quality classes).

However, the uniformity of matrices facilitates detailed analyses and assessments of such thematically uniform matrices to the extent of the mutual impact of villages and towns/cities covered by the matrix. It makes it possible to determine when the impact of a specific locality on another one is a result of the function it performs in the socioeconomic, cultural, and administrative system of the specific area. Plot patchworks inside the village are analyzed similarly to the external plot patchworks [39]. The external plot patchwork is a complex issue characterized by spatial distribution due to the dwelling places of landowners. The scattering of land in the agricultural space shows some patterns connected to the impact of cultural and religious centers, industrial centers, cities being the seat of counties and voivodeships on rural areas. The further the village is from such centers, the number and surface area of plots of land covered by the external plot patchwork decreases. The occurrence of external plot patchwork is a complex issue due to the fact that the land is either owned by local or out-of-village non-resident owners, which is illustrated in Figure 5.

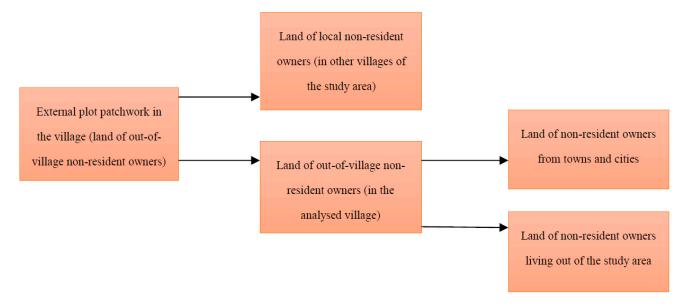


Figure 5. Division of land forming the external plot patchwork.

The occurrence of external plot patchwork is not limited by the administrative boundaries of communes. This situation is a result of marriages or migration to urban and industrial centers by people seeking jobs. The survey regarding the occurrence of land of non-resident owners and the review of reference literature shows some patterns in the concentration and location of non-resident owners around administrative and service centers (seat of the commune authorities), religious centers, and adjoining villages. A characteristic feature is adjoining villages with mutual relationships between the surface area of land owned (local and out-of-village non-resident owners). The status of occurrence of plots

Land 2021, 10, 64 10 of 15

of land of non-resident owners observed in the study area makes it possible to exchange them, e.g., between these villages. The surface area of land of local and out-of-village non-resident owners in the villages of the surveyed commune testifies to the possibility of land exchange. Such an exchange before the consolidation of land makes it possible to eliminate the external plot patchwork. Such an exchange of land, as shown by the surveys, will not only decrease the length of access to plots but at the same time in the consolidation process the households of the owner will increase by the area previously owned outside the boundaries of the village.

Figure 6 presents the proposed land exchange algorithm. This simple configuration can be presented as follows:

$$A - B - C = X \tag{1}$$

$$X - D + I = Y \tag{2}$$

$$Y + B + C = Z \tag{3}$$

where:

A—surface area of private land in the commune;

B—surface area of out-of-village non-resident owners living in towns and cities;

C—surface area of land of out-of-village non-resident owners living outside the analyzed county;

D—surface area of land of out-of-village non-resident owners living in the county;

I—surface area of land of local non-resident owners living in the county;

Z—surface area of private land after the exchange.

In the case of a lack of land in the village, the land of the State Treasury can be used and exchanged. It is proposed to include the land of non-resident owners not living in the county and living in towns and cities in the consolidation works but on the condition that they are leased to local farmers.

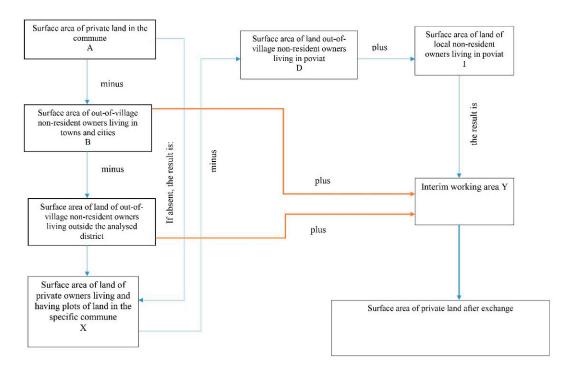


Figure 6. Land exchange algorithm.

The operation presented in the algorithm was used for calculating the exchange between out-of-village and local non-resident owners for the area of the county and the commune, which is presented further in the publication. Land 2021, 10, 64 11 of 15

3. Results and Discussion

The Use of the Algorithm in the Area of the Commune of Puchaczów

As demonstrated by Table 2, changes in the area of respective communes are not significant. The biggest change as a result of the exchange of land of non-resident owners can be observed in the commune of Puchaczów, i.e., 172.09 ha, which accounts for 1.9% of the area of this commune. In the communes of Łęczna and Milejów, as a result of the required exchange, the change in surface area would be respectively 79.25 and -159.14 ha, which for both communes corresponds to only 1.4% of their total area. The surface area of the commune of Cyców should decrease by 76.62 ha, which accounts for 0.5% of the total surface area of the commune. The smallest changes should take place in the communes of Ludwin -46.73 ha (0.4%) and Spiczyn 31.14 ha (0.4%).

Table 2. Proposed exchange of land in the county.

No.	Name of Commune	Number of Villages in the Commune	Surface Area of Private Land in the Commune [ha]	Expected Surface Area of Private Land in the Commune after Exchange	Change in the Surface Area of Private Land	Expected Surface Area of the Commune after Exchange	Change in the Surface Area of the Commune	
				ha	ha %	ha	ha %	%
1	Cyców	29	12,302.65	12,226.03	-76.62 -0.6	14,724.18	-76.62 -0	0.5
2	Ludwin	21	9278.37	9231.64	-46.73 -0.5	12,159.33	-46.73 -0	0.4
3	Łęczna	15	4845.74	4924.99	79.25 1.6	5694.17	79.25 1.	.4
4	Milejów	24	9591.63	9432.49	-159.14 -1.7	11,488.26	-159.14 -1	1.4
5	Puchaczów	15	6907.80	7079.89	172.09 2.5	9330.06	172.09 1.	.9
6	Spiczyn	12	6636.46	6667.60	31.14 0.5	8341.38	31.14 0.	.4
	Total	116	49,562.65	49,562.65	0.00 0.0	61,737.38	0.00 0.	.0

Source: Own elaboration.

Table 3 presents the applications of the algorithm to land exchange within the commune of Puchaczów. Considering the commune as a whole, both the surface area of private land and the surface area of the whole commune will not change considerably. The area of private land in the commune, after the exchange of land of non-resident owners between respective villages, will increase by 172.09 ha, which for the surface area of private land corresponds to 2.5%, and for the surface area of the commune to 1.9%. However, differences occur in respective villages. The biggest change in the percentage share was recorded in Stara Wieś 2. Due to the exchange, the surface area of the village will increase by 81.74 ha, which corresponds to as much as 61.6% of the overall surface area of this village. In terms of surface area, the biggest change will occur in Wesołówka, where the area of the village will be reduced by 368.20 ha, which accounts for 35.2% of the total surface area of this village. Another village subject to significant changes is Ostrówek the surface area of which after the exchange will be 163.64 ha, which accounts for 27% of its total surface area. Other changes in the surface area decrease to 11.21 ha in Turowola, which accounts for 1.6% of the total surface area of the village. Of course, considering the land owned by, for example, non-resident owners living in cities or outside the county, the changes would be greater, but such non-resident owners cannot be made to exchange their plots. It is proposed that the land owned by them was first leased, especially if this is agricultural land. However, very often non-resident owners living in cities have small building plots inherited from their parents or bought for leisure and building purposes [2,3,5].

In technical and legal terms, the exchange of land is feasible. However, in order to ensure that it can be performed prior to or in the course of consolidation of land, we are required to obtain the consent of non-resident owners to proceed with land exchange. The proposed exchange of land between the owners will bring the land closer to the farmer's place of residence. This will have a significant impact on the decrease in financial outlays for access to the field. The occurrence of external plot patchwork is not limited by the administrative boundaries of communes, which is demonstrated by specific surveys carried out in the commune of Puchaczów, presented in Table 3. This situation is a result of marriages or migration to urban and industrial centers by people seeking jobs. The survey

Land 2021, 10, 64 12 of 15

regarding the occurrence of land of non-resident owners and the review of reference literature shows some patterns in the concentration and location of non-resident owners around administrative and service centers (seat of the commune authorities), religious centers, and adjoining villages. A characteristic feature is adjoining villages with mutual relationships between the surface area of land owned (local and out-of-village non-resident owners).

No.	Village	Surface Area of Private Land in the Village [ha]	Expected Surface Area of Private Land in the Village after Exchange Private		area of	Expected Surface area of the Village after Exchange	Change in the Surface Area of the Village	
			ha	ha	%	ha	ha	%
1	Albertów	417.44	473.07	55.64	13.3	506.58	55.64	12.3
2	Bogdanka	301.13	285.11	-16.02	-5.3	518.33	-16.02	-3.0
3	Brzeziny	364.35	475.19	110.84	30.4	486.08	110.84	29.5
4	Ciechanki	914.02	882.54	-31.48	-3.4	1244.00	-31.48	-2.5
5	Jasieniec	273.96	267.60	-6.36	-2.3	292.07	-6.36	-2.1
6	Nadrybie Dwór	319.96	335.58	15.61	4.9	381.85	15.61	4.3
7	Nadrybie Ukazowe	206.33	280.66	74.33	36.0	295.70	74.33	33.6
8	Nadrybie Wieś	561.69	520.57	-41.13	-7.3	838.62	-41.13	-4.7
9	Ostrówek	572.12	735.76	163.64	28.6	769.97	163.64	27.0
10	Puchaczów	556.16	601.40	45.23	8.1	1216.56	45.23	3.9
11	Stara Wieś 2	122.82	204.57	81.74	66.6	214.37	81.74	61.6
12	Szpica	444.21	505.87	61.66	13.9	537.02	61.66	13.0
13	Turowola	621.90	633.12	11.21	1.8	728.93	11.21	1,6
14	Wesołówka	740.92	372.73	-368.20	-49.7	678.19	-368.20	-35.2
15	Zawadów	490.77	506.13	15.36	3.1	621.78	15.36	2.5
	Total:	6907.80	7079.89	172.09	2.5	9330.06	172.09	1.9

Source: Own elaboration.

These mutual relationships between the surface area of land owned by owners living in respective villages are presented in detail in a matrix including all villages in the analyzed county and in a matrix prepared for the commune of Puchaczów. The matrices constitute a fundamental database allowing the exchange of land between villages. A visual specification of the possibilities of proceeding with the exchange is the graphic illustration of the occurrence of land of local and out-of-village non-resident owners informing on the possibility of proceeding with the exchange between villages in the surveyed commune. On the other hand, the study of out-of-village non-resident owners contains detailed information about the spatial distribution of plots, which is illustrated in Figures 3 and 4. In the previous consolidation works, such a study was prepared for the village being consolidated but land exchange was not carried out. Such a study was only a formal, redundant appendix, since no interest was taken in the land owned by the participants of consolidation if such land was not situated in their dwelling place. Therefore, all the consolidation works in the study area are characterized by a high share of land of outof-village non-resident owners and residents of the consolidated villages still own land in other villages. In connection with this fact, land consolidation should be preceded by land exchange. To this end, the presence of land of non-resident owners must be analyzed using chequerboard arrays which will facilitate preparing the matrices. This will allow us to differentiate between the land of local non-resident owners and that of out-of-village non-resident owners.

The spatial illustration of a plot occurring in both villages, presented in Figure 3 for Turowola and in Figure 4 for Brzeziny, at the same time shows the land of out-of-village non-resident owners included in the legend. The land is simultaneously owned by out-of-village non-resident owners in one village and by local non-resident owners in the other village. The status of occurrence of plots of land of non-resident owners observed makes it possible to exchange them, e.g., between these villages. To sum up, the external plot patchwork, as demonstrated by the surveys concerning its spatial distribution, may

Land 2021, 10, 64 13 of 15

be eliminated by the exchange, lease, and sale of land. The operation presented in the algorithm was used for calculating the exchange between the out-of-village and local non-resident owners for the area of the county and the commune, which is presented in Tables 2 and 3.

4. Conclusions

The proposed land exchange algorithm, not only in the process of consolidation works, should be propagated among farmers as it provides a possibility of bringing the land closer to the owner's dwelling and designing larger surface areas of the registered plots. The algorithm was tested in the area of the Puchaczów commune in 15 villages. Detailed studies have shown that both the area of individual lands and the area of the entire commune will not change significantly. The area of individual land in the commune, after the exchange of land between individual villages, will increase by 172.09 ha, which is 2.5% for the area of individual lands and 1.9% for the area of the commune. On the other hand, differentiation occurs in individual villages. To sum up, the external plot patchwork, as demonstrated by the surveys concerning its spatial distribution, may be eliminated by the exchange, lease, and sale of land.

Until now, similar algorithms have not been used for the exchange of land. It is advisable to conduct further research, which will take into account such aspects as soil class, slope, road access, or land value. The designed algorithm can be used in other areas, which was confirmed by the analyses. However, research should be expanded. Surveys can be carried out to see if farmers are interested in the exchange of land. Additionally, it is advisable to check in which areas the land exchange should be carried out in the first place. Due to its complexity, this procedure cannot be performed in the entire area at the same time.

Author Contributions: Conceptualization, Ż.S.; methodology, Ż.S. and M.M.; software, P.P.; validation, P.L. and J.W.-L., formal analysis, Ż.S. and P.P.; investigation, P.L. and L.D.; resources, J.W.-L.; data curation, Ż.S.; writing—original draft preparation, Ż.S., M.M., and P.L.; writing—review and editing, Ż.S., M.M., and P.L.; visualization, P.P.; supervision, M.M.; project administration, L.D. All authors have read and agreed to the published version of the manuscript.

Funding: This research received no external funding.

Institutional Review Board Statement: Not applicable.

Informed Consent Statement: Not applicable.

Data Availability Statement: The data presented in this study are available on request from the corresponding author.

Conflicts of Interest: The authors declare no conflict of interest.

References

- 1. Latruffe, L.; Piet, L. Does land fragmentation affect farm performance? A case study from Brittany, France. *Agric. Syst.* **2014**, 129, 68–80. [CrossRef]
- 2. Noga, K.; Król, Ż. The Patchwork of Land as a Problem Restricting the Development of Rural Areas. *Barom. Reg. Anal. I Progn.* **2016**, *14*, 165–173.
- 3. Król, Ż.; Leń, P. Indyvidual plot patchwork determination of the urgency in realization consolidation and exchange of land. *Infrastruct. Ecol. Rural Areas* **2016**, *No II/1/2016*, 311–322.
- 4. Kwinta, A.; Gniadek, J. The description of parcel geometry and its application in terms of land consolidation planning. *Comput. Electron. Agric.* **2017**, *136*, 117–124. [CrossRef]
- 5. Leń, P. An algorithm for selecting groups of factors for priorization of land consolidation in rural areas. *Comput. Electron. Agric.* **2018**, 144, 216–221. [CrossRef]
- 6. Wójcik-Leń, J.; Sobolewska-Mikulska, K.; Sajnóg, N.; Leń, P. The idea of rational management of problematic agricultural areas in the course of land consolidation. *Land Use Policy* **2018**, *78*, 36–45. [CrossRef]
- 7. Stręk, Ż.; Noga, K. Method of delimiting the spatial structure of villages for the purposes of land consolidation and exchange. *Remote Sens.* **2019**, *11*, 1268. [CrossRef]
- 8. Postek, P.; Leń, P.; Stręk, Ż. The proposed indicator of fragmentation of agricultural land. Ecol. Ind. 2019, 103, 581–588. [CrossRef]

Land **2021**, 10, 64 14 of 15

9. Basista, I.; Balawejder, M. Assessment of selected land consolidation in south-eastern Poland. *Land Use Policy* **2020**, *99*, 105033. [CrossRef]

- 10. Janus, J.; Ertunc, E. The impact of differences in land fragmentation parameters on the planning, implementation, and evaluation of land consolidation projects. Case studies of Turkey and Poland. *Comput. Electron. Agric.* **2020**, 179. [CrossRef]
- 11. Van Dijk, T. Land consolidation as Central Europe's Panacea reassessed. In Proceedings of the Symposium on Modern Land Consolidation, Volvic (Clermont-Ferrand), France, 10–11 September 2004; Available online: http://www.fig.net/commission7/france_2004/papers_symp/ts_01_vandijk.pdf (accessed on 1 October 2020).
- 12. Demetriou, D. *The Development of an Integrated Planning and Decision Support System (IPDSS) for Land Consolidation;* Springer International Publishing: Cham, Switzerland, 2014.
- 13. Guo, B.; Jin, X.; Yang, X.; Guan XLin, Y.; Zhou, Y. Determining the effects of land consolidation on the multifunctionlity of the cropland production system in China using a SPA-fuzzy assessment model. *Eur. J. Agron.* **2015**, *63*, 12–26. [CrossRef]
- 14. Sklenicka, P.; Janovska, V.; Salek, M.; Vlasak, J.; Molnarova, K. The Farmland Rental Paradox: Extremel and ownership fragmentation as a new form of land degradation. *Land Use Policy* **2014**, *38*, 587–593. [CrossRef]
- 15. Tomić, H.; Mastelić, I.S.; Roić, M. Land consolidation suitability ranking of cadastral municipalities: Information-based decision-making using multi-criteria analyses of official registers' data. *ISPRS Int. J. Geoinf.* **2018**, *7*, 87. [CrossRef]
- 16. Hudecova, L.; Geisse, R.; Gasincova, S.; Bajtala, M. Quantification of Land Fragmentation in Slovakia. Geod. List 2017, 4, 327–338.
- 17. Niroula, G.S.; Thapa, G.B. Impacts and causes of land fragmentation, and lesson learned from land consolidation in South Asia. *Land Use Policy* **2005**, 22, 358–372. [CrossRef]
- 18. Colombo, S.; Perujo-Villanueva, M. Inefficiency due to parcel fragmentation in olive orchards. *Acta Hortic* **2018**, *1199*, 159–164. [CrossRef]
- 19. Manjuantha, A.V.; Anik, A.R.; Speelman, S.; Nuppenau, E.A. Impact of land fragmentation, farm size, land ownership and crop diversity on profit and efficiency of irrigated farms in India. *Land Use Policy* **2013**, *31*, 397–405. [CrossRef]
- 20. Knippenberg, E.; Jolliffe, D.; Hoddinott, J. *Land Fragmentation and Food Insecurity in Ethiopia*; Policy Research Working Paper 2018; World Bank Group: Washington, DC, USA, 2018; Available online: https://openknowledge.worldbank.org/bitstream/handle/10986/30286/WPS8559.pdf?sequence=1 (accessed on 1 October 2020).
- 21. Jin, X.; Shao, Y.; Zhang, Z.; Resler, L.M.; Campbell, J.B.; Chen, G.; Zhou, Y. The evaluation of land consolidation policy in improving agricultural productivity in China. *Sci. Rep.* **2017**, *7*, 1–9. [CrossRef]
- 22. Munnangi, A.K.; Lohani, B.; Misra, S.C. A review of land consolidation in the state of Uttar Pradesh, India: Qualitative approach. *Land Use Policy* **2020**, *90*, 104309. [CrossRef]
- 23. Noga, K. *Analysis of the Intervillage Plot Patchwork on the Example of Villages Situated in the Upstream Catchment of the River Soła;* Scien. Sess. 7. Issue 7. Scien. Booklets No. 133; University of Agriculture: Kraków, Poland, 1977; pp. 154–170.
- 24. Rabczuk, I. The problem of non-resident owners in the poviat of Proszowice, Kraków voivodeship. In *Current Issues in Rural Management Surveying*; SGP: Warsaw, Poland, 1968; pp. 65–70.
- 25. Bentley, J.W. Economic and ecological approaches to land fragmentation: In defense of a much-maligned phenomenon. *Annu. Rev. Anthropol.* **1987**, *16*, 31–67. [CrossRef]
- 26. Stańczuk-Gałwiaczek, M.; Sobolewska-Mikulska, K.; Ritzema, H.; van Loon-Steensma Jantsje, M. Integration of water management and land consolidation in rural areas to adapt to climate change: Experiences from Poland and the Netherlands. *Land Use Policy* 2018, 77, 498–511. [CrossRef]
- 27. Muchová, Z.; Jusková, K. Stakeholders' perception of defragmentation of new plots in a land consolidation project: Given the surprisingly different Slovak and Czech approaches. *Land Use Policy* **2017**, *66*, 356–363. [CrossRef]
- 28. Xiao, W.; Mills, J.; Guidi, G.; Rodrigez-Gonzalvez, P.; Gonizzi Barsanti, S.; Gonzalez-Aguilera, D. Geoinformatics for the conservation and promotion of cultural heritage in support of the UN Sustainable Development Goals. *ISPRS J. Photogramm. Remote Sens.* 2018, 142, 389–406. [CrossRef]
- 29. Hiironen, J.; Riekkinen, K. Agricultural impacts and profitability of land consolidations. *Land Use Policy* **2016**, *55*, 309–317. [CrossRef]
- 30. Asiama, K.; Bennett, R.; Zevenbergen, J. Land consolidation for Sub-Saharan Africa's customary lands: The need for responsible approaches. *Am. J. Rural Dev.* **2017**, *5*, 39–45. [CrossRef]
- 31. Gedefaw, A.A.; Atzberger, C.; Seher, W.; Mansberger, R. Farmers Willingness to Participate In Voluntary Land Consolidation in Gozamin District, Ethiopia. *Land* **2019**, *8*, 148. [CrossRef]
- 32. Yaslioglu, E.; Akkaya Aslan, S.T.; Kirmikil, M.; Gundogdu, K.S.; Arici, I. Changes in Farm Management and Agricultural Activities and Their Effect on Farmers' Satisfaction from Land Consolidation: The Case of Bursa–Karacabey, Turkey. *Eur. Plan. Stud.* 2009, 17, 327–340. [CrossRef]
- 33. Act of 24 January, 1968. Act on Land Consolidation and Exchange (Journal of Laws 1968, No. 3, Item 13). Available online: http://prawo.sejm.gov.pl/isap.nsf/download.xsp/WDU19680030013/O/D19680013.pdf (accessed on 30 October 2020).
- 34. Act of 26 March, 1982. Act on Land Consolidation and Exchange (consolidated Text, Journal of Laws 2019, Item 861). Available online: http://prawo.sejm.gov.pl/isap.nsf/download.xsp/WDU19820110080/U/D19820080Lj.pdf (accessed on 30 October 2020).
- 35. Źróbek-Różańska, A.; Zysk, E. Real estate as a subject of spatial conflict among central and local authorities. *Real Estate Manag. Valuat.* **2015**, 23, 88–98. [CrossRef]

Land 2021, 10, 64 15 of 15

36. Źróbek-Różańska, A.; Źróbek, S.; Źróbek, R. Urban Sprawl and the Problems of Changes of Land Use on the Fringe Areas of Towns. In Proceedings of the International Conference on Environmental Engineering, Vilnius, Lithuania, 22–23 May 2014.

- 37. Chen, G.; Hadjikakou, M.; Wiedmann, T.; Shi, L. Global warming impact of suburbanization: The case of Sydney. *J. Clean. Prod.* **2018**, 172, 287–301. [CrossRef]
- 38. Noga, K. *Topology of Mountain Villages for the Needs of Rural Management Works. Land Surveying*; Scientific Papers No. 155; University of Agriculture: Kraków, Poland, 1979; Volume 6, pp. 17–29.
- 39. Noga, K. Methodology of Programming and Implementation of Consolidation and Exchange of Land Works in the Complex Formulation; Szkoła wiedzy o Terenie: Kraków, Poland, 2001.