



Article

The Role of Aquatic Refuge Habitats for Fish, and Threats in the Context of Climate Change and Human Impact, during Seasonal Hydrological Drought in the Saxon Villages Area (Transylvania, Romania)

Doru Bănăduc ^{1,*,†}, Alexandru Sas ², Kevin Cianfaglione ³, Sophia Barinova ⁴ and Angela Curtean-Bănăduc ^{1,†}

- Applied Ecology Research Center, Lucian Blaga University of Sibiu, I. Raţiu Street 5-7, RO-550012 Sibiu, Romania; angela.banaduc@ulbsibiu.ro
- ² Ecotur Sibiu NGO, Rahova Street, 43, RO-550345 Sibiu, Romania; alexandru.sas@europe.com
- UMR UL/AgroParisTech/INRAE 1434 Silva, Université de Lorraine, Faculté des Sciences et Techniques, BP 70239, 54506 Vandoeuvre-lés-Nancy, France; kevin.cianfaglione@univ-lorraine.fr
- Institute of Evolution, University of Haifa, Mount Carmel, Abba Khoushi Avenue 199, Haifa IL-3498838, Israel; sophia@evo.haifa.ac.il
- * Correspondence: ad.banaduc@yahoo.com; Tel.: +40-722604338
- † The first and the last authors have equal contributions.

Abstract: In spite of the obvious climate changes effects on the Carpathian Basin hydrographic nets fish fauna, studies on their potential refuge habitats in drought periods are scarce. Multiannual (2016–2021) research of fish in some streams located in the Saxon Villages area during hydrological drought periods identified, mapped, and revealed the refuge aquatic habitats presence, management needs, and importance for fish diversity and abundance for small rivers. The impact of increasing global temperature and other human activities induced hydrologic net and habitats alteration, decreased the refuge habitats needed by freshwater fish, diminished the fish abundance, and influenced the spatial and temporal variation in fish assemblage structure in the studied area. The sites more than one meter in depth in the studied lotic system were inventoried and all 500 m of these lotic systems were also checked to see what species and how many individuals were present, and if there is was difference in their abundance between refuge and non-refuge 500 m sectors. The scarce number of these refuges due to relatively high soil erosion and clogging in those basins and the cumulative effects of other human types of impact induced a high degree of pressure on the fish fauna. Overall, it reduced the role of these lotic systems as a refuge and for reproduction for the fish of downstream Târnava Mare River, into which all of them flow. Management elements were proposed to maintain and improve these refuges' ecological support capacity.

Keywords: drought; lotic systems; refuge habitats; fish; risk management



Citation: Bănăduc, D.; Sas, A.; Cianfaglione, K.; Barinova, S.; Curtean-Bănăduc, A. The Role of Aquatic Refuge Habitats for Fish, and Threats in the Context of Climate Change and Human Impact, during Seasonal Hydrological Drought in the Saxon Villages Area (Transylvania, Romania). *Atmosphere* 2021, 12, 1209. https://doi.org/10.3390/ atmos12091209

Academic Editors: Andrzej Walega and Agnieszka Ziernicka-Wojtaszek

Received: 31 July 2021 Accepted: 10 September 2021 Published: 16 September 2021

Publisher's Note: MDPI stays neutral with regard to jurisdictional claims in published maps and institutional affiliations.



Copyright: © 2021 by the authors. Licensee MDPI, Basel, Switzerland. This article is an open access article distributed under the terms and conditions of the Creative Commons Attribution (CC BY) license (https://creativecommons.org/licenses/by/4.0/).

1. Introduction and Background

Water, the fundamental factor of initiation, persistence, and evolution of life on Earth is ever-present; it influences everything and is a key to comprehending the universe in general [1,2], including the biodiversity structure, distribution, and ecological state [3–11]. In this framework, the relevance of small water bodies for biodiversity and ecosystem services is not negligible [12,13].

Climate change is one of the most known crises to all-encompassing environmental, economic, social, and human health conditions [14–17] modern human have ever challenged [18]. The simulations conducted using global climate models uncover that the most important factors that induce this planetary phenomena are natural (variations in solar radiation, volcanic activity, and aerosol concentrations) and anthropogenic (fluctuation

in the content of the atmosphere due to human actions); only the amassing effect of the two factors can provide a reason for the transformations noticed in the world average temperature in the last century and a half [19,20], despite the fact that this is only a small part of the extent of fluctuations in climatic parameters, even including the planet ocean level [21].

It is accepted that inland water conditions are closely connected with weather and atmospheric temperature fluctuations, so climate change may have forceful direct and indirect effects on freshwater biota [22].

The most recent IPCC Climate Report, "Code Red for Humanity", emphasizes undeniable proofs accompanying the reality that warming has sped up in recent decades; the planet warming is affecting all regions on Earth, and additional heating is anticipated for the next century. Many of the modifications becoming irreversible climate impacts will certainly exacerbate [23]. Another effect of climate change is the alteration of hydrologic cycles; with rising intensity and frequency of extreme events such as droughts, this scenario could influence freshwater biota, generating changes in phenology, life cycles, and dispersion areas, and even the extinction of sensitive species [24]. Accelerated climate change is estimated to influence the biodiversity of huge areas forcefully, with changes in the presence and distribution of numerous species, the decline of the taxonomic richness, and the vanishing of entire ecosystems [25]. There is much proof that global warming is threatening the biodiversity of our planet, including fish [26–32], a significant taxonomic group under permanent high global human-impact threats and risks [33–45].

In this global warming scenario, freshwater ecosystems are highly vulnerable and their communities could experience significant impacts. Some new research highlights that freshwater biodiversity has declined quicker than both marine and terrestrial [46].

Due to the fact that in the above-mentioned recent United Nations report that the researched Carpathian area will be characterized by heat waves and severe drought periods [46], and the freshwater biota is under a accentuated risk in general, the aim of this study was to provide information about the state of the local fish species refuge habitats in the context of climate change and human impact effects.

Climate change forecasts for Europe are not an exception and it is clear that air temperatures will rise because of the impact of human activities on the atmosphere [47–49]. The predictions are also clear that the contemporary precipitation regime will be modified and altered and will vary from one area to another beyond the normal known seasonal patterns, with drought episodes becoming accentuated [50], and severe and even extreme climatic crisis are anticipated [51].

The climate system heating is unquestionable due to the relatively uninterrupted long-term warming trend since the mid-20th century, which may be correlated with anthropogenic influence [52–54].

Drought is an effect-dependent phenomenon [55], and considerable human impact is at least partly culpable for the harshness of the contemporary frequent and persistent drought episodes [56] generating a very intricate hydro-climatic risk affecting the natural and anthropogenic systems [57]. More than that, the heat wave magnitude is projected to rise everywhere in future [58].

Climate change-associated issues are some of the most contentious scientific issues of the present day. At this time of the climate change situation, the temperature increases all around [54], even in unanticipated ranges on Earth [59–63], and drought, decreasing altered flows on streams, which is a significant driver for aquatic ecosystems' ecological status [64], aquatic biodiversity [65], and even their potential economic use [66,67] appear and remains even in what are considered "safe" geographical areas. From this viewpoint, the Carpathian Basin was considered, bringing their synergic effects together with other human impact types that could also have consequences on functional traits of aquatic assemblages in terms of the abundance and distribution of their species [68–75].

Carpathian Basin climate change trends exceed the Earth warming rate since the 1950s of the last century through rising temperature and precipitation and drier spring, summer,

and autumn seasons [76–79]. For example, in the last century, a 0.8 °C increase in surface temperature and a 60–80 mm decrease in precipitation were registered [80].

In the last decades, the Carpathian Basin has experienced very persistent and accentuated droughts, a trend connected with climate change, inducing remarkable drying in this region, particularly in the summer, in the chiefly exposed south-eastern sectors that have had environmental and socio-economic effects [81].

In the general climate change circumstances, the Carpathian Basin and its valuable biosphere are considered to be very sensitive. Drought is one of the important climate-related detrimental natural phenomena, and it has been appearing with increasing frequency, severity, and extent in the last decades [82,83].

The causes of fast expansion of the drought in the South-Eastern Carpathian basin are: the rise of the yearly average temperature by $0.3\,^{\circ}$ C, the rise in number of tropical days (>30 $^{\circ}$ C), the diminishing of winter days (<0 $^{\circ}$ C), the diminishing of precipitation, and the lessening of runoff. As results: reduced inflows to aquatic ecosystems, decreased stream-flows in a most of basins, reduced recharge of groundwater, high repetitiveness and period of the drying up of lotic systems (principally those smaller than 500 km²), and the stream flow drought which has arisen more often since 2000 [84,85].

Climate changes disturb ecosystems and cause potential threats and risks regarding their natural products and services; in these circumstances, human society should anticipate and adapt in time to these major global challenges [60].

The ephemeral and small lotic systems are the most abundant and hydrologically dynamic of all freshwater ecosystems, existing across most of our planet, including rivers in alpine and hilly zones as well as temperate regions [86–88].

The Carpathian Mountains' geographic typical features (i.e., form, orientation, latitude, and altitude) were and are essential elements which played a key driving role concerning the fish species' presence, dispersion, evolution, and their populations' ecological status [89]. In the recent climate change pattern for the hydrological nets, is the drought a new game changer in the Carpathian area? What will be the effect of this type of change on small lotic low-flow systems' habitats and their fish populations, which are already under high stress from human impact? How can we be proactive and identify such risk hotspots and how can we design proper management plans for these threatened lotic systems in order to diminish these climate-induced negative effects?

This research intended to deal with several local case studies of small lotic systems based on which similar areas can benefit by the proposed habitats and fish population risk assessment, monitoring, and management elements. Such a research-targeted area, the so-called "Saxon Villages" area/Southern Transylvania Tableland, in South-East Transylvania (Romania), is one of these types of identified areas where climate change can lead to great pressures both on the water-related habitats and biodiversity.

The research area is located in the arena-like Transylvanian Depression. Encircled by the South-Eastern Carpathians, the middle Târnava Mare River basin sector is located in the central-south part of the Transylvanian Plateau, particularly in the central Târnave Plateau, populated by more than seven million people [90], and its lotic systems are under both historical and modern diverse human-impact negative effects [91–93].

The geological basis is under a deep Neogene bed, formed by the southern segment of the Central Transylvanian massif, composed of crystalline schists, over which were accumulated Miocene, Pliocene, and Quaternary soft structures. The interfluvial areas are topped by dispersed Sarmatian marls-clays, sands, and tuffs. The most frequent is the Pliocene (Pannonian) structure, characterized by marl-clays and sands [94–98].

From the geomorphologic viewpoint, the base of the researched area was the river meadow suspended above the Târnava Mare riverbed and the lower terraces, creating transversely fragmented hilly surfaces. The energy relief is lessened, with a maximum of 100 m, and the regular fragmentation degree is 05–07 km/km² [94–98].

The climatic regime, connected with the sector of the hilly area with a moderatecontinental climate, is defined by warm summers with rather low precipitation, and Atmosphere **2021**, 12, 1209 4 of 56

winters with warmer periods. The circulation of the atmosphere is characterized by the high frequency of western and north-western temperate-oceanic air masses, chiefly in summer. Less often, south-west and south Mediterranean air masses appear, and northern Arctic masses less often. The annual average temperatures lie between +8 °C and +9 °C, with absolute values of +37 °C and -32 °C. The average July temperatures vary between +18 °C and +20 °C, and those of January between -3 °C and -4 °C. The atmospheric precipitation has an annual quantity of 500–700 mm [94–98].

In the study area of the Târnava River basin, the torrential character of the superficial flow has high maximum flows in rainy periods and common minimum low-flows, with rundry during drought [94–98]. In the field activities, in the August months of the 2016–2021 study period, the drought and heat waves kept the general trend of the last decades; moreover, the years 2019 and 2020 were the hottest years since 1961 [99–103].

The studied lotic systems, Dupuş (5 km length, 10 km² basin surface, 0.024 m³/s multiannual flow—2016–2021), Biertan (17 km, 58 km², 0.124 m³/s), Valchid (16 km, 56 km², 0.120 m³/s), Laslea (22 km, 111 km², 0.345 m³/s), Mălâncrav (14 km, 41 km², 0.100 m³/s), and Felţa/Florești (9.6 km, 17 km² 0.041 m³/s) belong to the southern Târnava Mare Basin. This basin's aquatic and riverine habitats and associated biodiversity are under the influence of the impacts of multiple and diverse human activities [104–113].

The rather new extended-heat summers and warmer winters increased the temperature of rivers, decline snowpack, and the accessibility water and its related resources to riverine human communities. In addition, the present higher human pressure, contrasting with the traditional past environmentally friendly practices of natural resources use, on water resources finally induced a decrease in water quality and quantity.

Recurrently, the accent of drought-connected effects are pushed onto human-centric water resources and agricultural, socioeconomic, and migration aspects due to the related economic losses and social tension [114–117], and avoiding the related and primary triggering features of droughts, namely the meteorological and hydrological elements.

This study addressed some of the ecological dimensions of frequent and prolonged droughts, and their lasting structural effects on some aquatic habitats and their fish communities, which are communities with high relevance for the studied lotic systems' ecological status under climate change/drought seasons' constant pressure.

The human indirect (climate changes/drought) and direct influence (water overuse, water pollution, habitats fragmentation and destruction, scarcity of refuge habitats, wetland and riverine areas mismanagement, stimulating over sedimentation, etc.) are key aspects of understanding many of the drought effects on the researched lotic systems.

Other objectives of this study were to reveal some landscape (geographical, cultural, and natural heritage) values and traditional best-practices loss effects in the new climatic change situation and to identify new threats and the different types of human impact affecting some lotic system fish fauna, based upon specially designed scientific research. In the beginning of the twenty-first century, the human-nature relationship is far from balanced and with significant and variable negative effects on the biodiversity, including the whole Danube Basin [118–133], to which the studied area belongs.

It is very likely that the tendency of climate change in the twenty-first century will be very much alike that of the end of the twentieth century, manifested by rising values of extreme maximum temperatures and heat waves [76–85]; this reiterates the need for applied studies by identification of problems and proposals of integrated management plans for the ecological support systems for human society and its enterprises.

This study had as a main aim to identify and map the lotic refuges in drought periods, and also the sectors where these should be rehabilitated or made. Adjacent monitoring and management elements were proposed for the studied lotic systems' natural processes recovery. It must be highlighted that no such research approach regarding the south-east Carpathians small rivers fish refuge habitats has previously been realized.

Atmosphere **2021**, 12, 1209 5 of 56

2. Materials and Methods

This study was based on a fish samples assessment, from 2016 to 2021, in summer drought periods, at five rivers, on every 500 m sector, in the west of the Saxon Villages area (Figure 1). The sites more than one meter in depth in the studied lotic systems were measured and inventoried, walking in all the riverbeds length. The near downstream 500 mlong stretches of these lotic systems were also checked to see what fish species and how many individuals thereof are present, and if there is a difference in their abundance between refuge and non-refuge 500 m sectors. The fish numbers in the identified refuge habitats (lotic habitats with a depth of minimum one meter and a length of maxim 10 m) were compared with the near downstream 500 m-long lotic sector fish number of individuals and presented. The major method limitation is that it is relatively cronophagous; the river's entire length should be walked by the researchers through the riverbed.

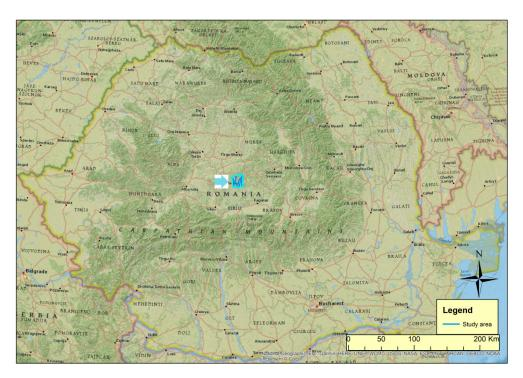


Figure 1. The study area location on the South-Eastern Carpathians basin (Romania).

The sampling highlights the presence of aquatic refuge habitats and fish communities' richness in and near the refuge habitats.

During the drought season, field studies concerning the habitats were carried out on Dupuş, Biertan, Valchid, Laslea, Mălâncrav, and Felţa/Florești rivers (Figure 2).

The fish assemblages' survey presented, through time/on effort (one hour/500 m), these quantitative samplings, which were gathered with a hand-net.

For the fish communities' quantitative structure, the used description was: the individuals' number in the unit of time/effort unit—average value for the samples of the same station, for six years of the study, on each identified refuge habitat and its downstream near-500-m sector.

The sampled fish were identified, counted, and released immediately back into their natural habitats. Different habitat characteristics data (refuge depth, banks description, land use, substrate, banks height, minor riverbed width, GPS coordinates, vegetation, and human impact) were collected (Tables A1–A6).

This research proposed some in situ adapted management elements for the recovery, at least partially, of the previous ecologic status of the lotic systems' habitats in the area and of their associated fish species communities.

Atmosphere **2021**, 12, 1209 6 of 56

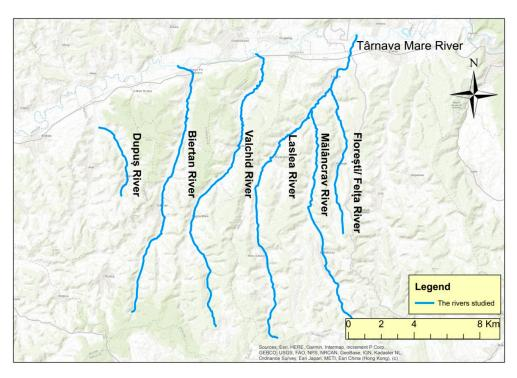


Figure 2. The studied lotic systems.

3. Results

3.1. Dupuş River

Based on the field inventory, on the Dupuṣ River, only one refuge was identified with a depth of 150 cm (i.e., Figure 3), and the other non-refuge sectors (i.e., Figure 4) had different depths between 10 to 80 cm.

In the Dupuş River, three fish species have permanent populations: *Gobio gobio* (Linnaeus, 1758) (9 total caught individuals), *Barbus meridionalis* Risso 1827 (6), and *Squalius cephalus* (Linnaeus, 1758) (3).

The ratio between the total number of fish between the refuge habitat of maximum 10 m length and the adjacent/downstream non-refuge sector of 500 m length was two to one.



Figure 3. Dupuş River refuge habitat.

Atmosphere **2021**, 12, 1209 7 of 56



Figure 4. Dupuş River non-refuge sector.

The single identified refuge habitat is present in the lower third of the river (Scheme A1) revealing the drought-related risks for the biodiversity in at least two thirds of the river sectors.

Given the shallow depth of the Dupus River and the vulnerabilities that occur for fish during periods of drought, the building of artificial refuges for fish from about 500 to 500 m is proposed. In total, it would be necessary to build a number of 12 such refuges with a depth of at least one meter (Scheme A1).

3.2. Biertan River

Based on the field inventory, on the Biertan River, only three refuges were identified with a depth of 100–120 cm (i.e., Figure 5); the other non-refuge sectors (i.e., Figure 6) had different depths between 5 and 100 cm.



Figure 5. Biertan River refuge habitat.

Atmosphere **2021**, 12, 1209 8 of 56



Figure 6. Biertan River non-refuge sector.

In the Biertan River, 11 fish species have permanent populations: *Squalius cephalus* (Linnaeus 1758) (total caught individuals 21), *Alburnus alburnus* (Linnaeus 1758) (7), *Alburnoides bipunctatus* (Bloch 1782) (20), *Chondrostoma nasus* (Linnaeus 1758) (8), *Gobio gobio* (Linnaeus 1758) (19), *Barbus barbus* (Linnaeus 1758) (9), *Barbus meridionalis* Risso 1827 (23), *Carassius gibelio* (Bloch 1782) (5), *Barbatula barbatula* (Linnaeus 1758) (11), *Sabanejewia romanica* (Băcescu 1943) (31), and *Sabanejewia aurata* (De Filippi 1863) (14).

The ratio between the number of fish between the refuge habitats of maximum 10 m in length and the adjacent/downstream non-refuge sectors of 500 m length was six to one.

The identified refuge habitats are present only in the lower one-fifth sector of the river (Scheme A2), revealing the drought-related risks for the biodiversity in four-fifths of the river sectors.

Given the shallow depth of the Biertan River and the vulnerabilities that occur for fish during periods of drought, it is proposed to build artificial refuges for fish from about 500 to 500 m. In total, it would be necessary to build a number of 34 such refuges with a depth of at least one meter (Scheme A2).

3.3. Valchid River

Based on the field inventory, on the Valchid River, 27 refuge habitats were identified with a depth of 100–160 cm (i.e., Figure 7); the other non-refuge sectors (i.e., Figure 8) had different depths between 5 and 100 cm.

In the Valchid River, 10 fish species have permanent populations: *Squalius cephalus* (Linnaeus 1758) (total caught individuals 28), *Alburnus alburnus* (Linnaeus 1758) (6), *Alburnoides bipunctatus* (Bloch 1782) (22), *Chondrostoma nasus* (Linnaeus 1758) (3), *Gobio gobio* (Linnaeus 1758) (26), *Barbus barbus* (Linnaeus 1758) (3), *Barbus meridionalis* Risso 1827 (30), *Barbatula barbatula* (Linnaeus 1758) (19), *Sabanejewia romanica* (Băcescu 1943) (20), and *Sabanejewia aurata* (De Filippi 1863) (19).

The ratio between the number of fish and the refuge habitats of maximum 10 m in length and the adjacent/downstream non-refuge sectors of 500 m length was seven to one.

Refuge habitats are present in four-fifths of the lower and middle parts of the river, and should be extended to the upper part and multiplied so that at every 500 m there is at least one.

Given the general depth of the Valchid River and the vulnerabilities that occur for fish during periods of drought, the building of artificial refuges for fish from about 500 to 500 m is proposed. In total, it would be necessary to build a number of 17 such refuges with a depth of at least one meter (Scheme A3).

Atmosphere **2021**, 12, 1209 9 of 56



Figure 7. Valchid River refuge habitat.



Figure 8. Valchid River non-refuge sector.

3.4. Laslea River

Based on the field inventory, on the Laslea River, only four refuge habitats were identified with a depth of 100–120 cm (i.e., Figure 9); the other non-refuge sectors (i.e., Figure 10) had different depths between 5 and 120 cm.

In the Laslea River, seven fish species have permanent populations: *Alburnus alburnus* (Linnaeus 1758) (total caught individuals 9), *Chondrostoma nasus* (Linnaeus 1758) (8), *Gobio gobio* (Linnaeus, 1758) (40), *Barbus meridionalis* Risso 1827 (42), *Barbatula barbatula* (Linnaeus 1758) (44), *Sabanejewia romanica* (Băcescu 1943) (60), and *Sabanejewia aurata* (De Filippi, 1863) (31).

The ratio between the number of fish between the refuge habitats of maximum 10 m in length and the adjacent/downstream non-refuge sectors of 500 m length was 12 to 1.

Atmosphere **2021**, 12, 1209 10 of 56



Figure 9. Laslea River refuge habitat.



Figure 10. Laslea River non-refuge sector.

Refuge habitats are rarely present on two-thirds of the lower and middle parts of the river, and should be extended to the upper part of it and also multiplied so that at every 500 m there is at least one.

Given the general depth of the Laslea River and the vulnerabilities that occur for fish during periods of drought, it is proposed to build artificial refuges for fish from about 500 to 500 m. In total, it would be necessary to build a number of 37 such refuges with a depth of at least one meter (Scheme A4).

3.5. Mălâncrav River

Based on the field inventory on the Mălâncrav River, only three refuge habitats were identified with a depth of $100-110~\rm cm$ (i.e., Figure 11); the other non-refuge sectors (i.e., Figure 12) had different depths between 10 and 100 cm.

Atmosphere **2021**, 12, 1209 11 of 56



Figure 11. Mălâncrav River refuge habitat.



Figure 12. Mălâncrav River non-refuge sector.

In the Mălâncrav River, four fish species have permanent populations: *Squalius cephalus* (Linnaeus 1758) (total caught individuals 12), *Gobio gobio* (Linnaeus, 1758) (8), *Barbus meridionalis* Risso 1827 (22), and *Barbatula barbatula* (Linnaeus 1758) (13).

The ratio between the number of fish between the refuge habitats of maximum 10 m in length and the adjacent/downstream non-refuge sectors of 500 m length was four to one.

Refuge habitats are rarely present throughout the length of the river, but should be more numerous, with at least one every 500 m.

Given the general depth of the Mălâncrav River and the vulnerabilities that occur for fish during periods of drought, the building of artificial refuges for fish from about 500 to 500 m is proposed. In total, it would be necessary to build a number of 21 such refuges with a depth of at least one meter (Scheme A5).

3.6. Felţa River

Based on the field inventory on the Felţa/Floreşti River, only two refuge habitats were identified with a depth of 100 cm (i.e., Figure 13)' the other non-refuge sectors (i.e., Figure 14) had different depths between 10 and 100 cm.



Figure 13. Felţa River refuge habitat.



Figure 14. Felţa River non-refuge sector.

In Felţa/Floreşti River 3 fish species have permanent populations: *Squalius cephalus* (Linnaeus 1758) (total caught individuals 14), *Gobio gobio* (Linnaeus, 1758) (24), and *Barbus meridionalis* Risso 1827 (10).

The ratio between the number of fish between the refuge habitats of maximum 10 m length and the adjacent/downstream non-refuge sectors of 500 m in length was three to one.

The only two identified refuge habitats were in the lower third of the river (Scheme A6), revealing the drought related risks for the biodiversity in at least two middle and upper-third sectors of the river.

Given the general depth of the Felţa River and the vulnerabilities that occur for fish during periods of drought, the building of artificial refuges for fish from about 500 to 500 m is proposed. In total, it would be necessary to build a number of 12 such refuges with a depth of at least one meter (Scheme A6).

4. Discussion

4.1. Identified Ecological State Elements

Practically all fish species have a definite range of habitat preference delineated by abiotic attributes such as substrate, depth, velocity, floods, temperature, dissolved oxygen, etc. [134–141]. The spawning periods of fish also differ with respect to such distinct ecological elements as stagnant or running water, as well as altitude, temperature, quality of water, and etc. A fundamental property of fecundity is its raise during the development of the fish; a big fish produces more eggs than a small one [142,143]. If no relative large habitats, including refuge-type habitats, exist, no large fish can exist, and consequently reduced fecundity of fish populations can appear in the rivers.

As stream discharge lessens, decreasing water quantitative and qualitative characteristics may exceed resilience limits, pushing fish to search for and use refuge habitats. These can be characterized as sites where the adverse effects of disruption are absent or reduced than in more damaged sectors. For example, as discharge diminishes, the fish species which prefer riffles leave and search for refuge in pools. In these general circumstances, it is self-evident that the refuge habitats play a critical role in reducing the disruptive effects of drought in terms of individual endurance of fish and population survival. However, the quality of the pools varies in relation with many elements such as abiotic suitability, trophic opportunities, predation risks, etc.

Drought drying is a critical disruption circumstance in many small streams creating irregular or isolated lotic habitats [144]. We assessed and found that, based on the ratio between the fish numbers in refuge habitats and in the near lotic sectors, the remaining pools act as needed refuge habitats, especially during drought episodes.

In the researched area, there are two fish species of conservative interest, namely *Barbus meridionalis* Riso, 1827 and *Sabanejewia aurata* (De Filipi, 1863). The barbels, Ord. Cypriniformes; Fam. Cyprinidae are influenced by stream habitat quality such as, for example, drought periods [145]. *Barbus meridionalis* species terra typica is the Mureş River basin to which the studied Târnava River tributaries belong. This fish is a bottom-dweller, relatively fresh, cool, and well saturated with oxygen water species. It prefers hard substrate [134]. The loaches, Ord. Cypriniformes; Fam. Cobitidae are also influenced by the streams' habitat quality, inclusive of drought effects [146]. *Sabanejewia aurata* is a mainly nocturnal, demersal, freshwater, bottom-feeder species. The sand presence in the riverbed is an important habitat precondition, with individuals spending extended periods in the sand. Its presence in muddy or silted areas is rare. It needs a quite warm water temperature especially in the summer season, but not over 20 °C [134].

When habitat characteristics match the favored range, anticipated fish species will appear in good abundance [147]. The first fact, which was observed in the research in the field, was that in hydrological drought periods, the number of fish was higher in the identified refuge habitats, a critical aspect for fish conservation, in contrast with transitional lotic sectors and especially in riffles, which are usually the first habitats to dewater at low flows. It is clear that the pools offer refuge from the most negative effects of drought (i.e., isolations and stranding of fish). Specifying a niche is equivalent to defining habitat conditions [148,149] that allow a species to remain in space and time. That is why proper habitats in general and especially the highly needed refuge habitats should be identified, characterized, and inventoried for considering present-future climate changes.

Together with flow fluctuations and low flow prolonged periods, a second stressor which can be important for the fish communities' deteriorated ecological status is the temperature, which can differ among river sectors with refuge habitats bordered by dense riparian vegetation and sectors with no such refuge habitats and no or rare vegetation. These sectors are exposed to the sun heat and have a higher temperature and evaporation rate; in consequence, both the water's quality and quantity decrease.

The rise in frequency and magnitude of hydrological droughts has quantitative and qualitative negative effects, lowering the refuge habitats' surface and volume, the lateral connectedness between rivers and floodplains, the longitudinal connectedness, and the

quality of water. Drought also impacts the relative habitat availability (i.e., ratio of pools to riffles), reproduction sectors and activities, and diminishes the trophic base support surfaces. The shallow habitats may dry pools, decreasing them in dimension, but still hold water for longer after the surface flow ends. Drought also intensifies density-dependent biotic interactions such as competition and predation, as fish are congested into a smaller volume of water.

A fall in fish numbers among refuge-sampled habitats goes along with descending discharge and growth in the sampled refuge habitat areas.

Over the course of the summer low-flow period, numbers of fish in the sampled non-refuge habitats were lower in comparison with the refuge habitat, indicating degradation in abiotic and biotic conditions linked with drought.

Interest and struggle are increasing on improving environments that are human-dominated [150]. In this study, the skewed natural fish communities' structure, or even disappearance/local extinction of some fish species on some studied lotic systems sectors, had complex causes, among which climate change and human impact synergy in these basins can play a central role, inducing as a mitigation measure the completion of the needed refuge habitats proposed herein.

The traditional land and water use best practices in the studied area, i.e., lotic systems with natural courses, using the phreatic rather than the river water for household needs, thick riverine natural vegetation (especially *Alnus incana*, *Telekia speciosa*, and *Chrysosplenium alternifolium* Erika Schneider-Binder *in verbis*), terraces with vineyards with anti-erosional effects on slopes, full coverage with forests on the tops of the hills, soft agricultural practices in small family farms in lowland areas, raising of cows, etc., were replaced by new, modern activities with negative effects on the environment.

The traditional best practices related with the land and water use were replaced by new ones which are aggressive with the aquatic environment: habitat fragmentation with riverbed barriers with no fish ladders or passages; aquatic lotic habitats over sedimentation due to improper riverine forestry and agricultural area use; the riverine vegetation destruction on some sectors reduces their capacity to retain sediments carried down by floods from the basin; overgrazing mainly with sheep and, to a lesser degree, with cows also induces sediment mobilization in the basin; the relatively big riverine industrial farms and the small family farms overflowing their animal manure direct into the river without any cleaning treatment; household water and solid waste overflows without any treatment; the lotic natural courses being affected in some sectors by modifications of the course, banks, and riverine habitats; the escape of alien fish from adjacent fish farms/ponds, etc.

All these quantitative shortages in refuge habitats and the qualitative problems induce significant pressure on fish fauna in the context of climate change and should be addressed with specific in situ adapted management measures.

The shortage of refuge habitats did not allow the presence of proper conditions for fish related first to the needed hard and coarse sand substrata due to fine sediments and mud over sedimentation and clogging, and second with water temperature and oxygenation due to the rising of water temperature and decreasing of oxygenation in lotic sectors not protected by riverine vegetation, exposed to direct sun heat, without refuges, and which are shallow

Human activities in drought conditions, which synergically induces erosion regularly, deliver massive quantities of fine sediments into streams and rivers, forming large static bodies of sediment known as sand slugs, which smother in-stream habitat, alter community structures, and decrease biodiversity [151–153]. Based on our findings of such droughts plus a high variety of human impacts in the studied area, a strategic basin management should be designed and put into action to accomplish effective and viable aquatic refuge habitats used for the associated fish communities. Correct protection of the fish populations should rely on the protection of their environment through integrated management, which should solve the following identified problems: riparian zones were reduced on the surface or removed by the agriculture expansion and destructive agriculture works,

Atmosphere **2021**, 12, 1209 15 of 56

lessening river shading and raising aquatic habitat temperatures and decreasing water oxygenation; severe sedimentation problems due to basin erosion, channel cuttings and strong weather water runoff raised by the insufficiency or absence in some sectors of riparian vegetation; accentuated erosion and sedimentation issues that develop from a lack of riparian vegetation along long sectors of river corridors and which can lead to gravel bed siltation, critical to the insectivorous fish species; disturbed hydrologic regimes in some sectors by water over extraction and use; the man-made stream barriers which have repercussions on the ability of fish to move among refuge habitats; lasting inputs of pollutants; habitat loss-induced native fish species decline; stream sectors channelization and isolation from their alluvial plain, important for cyprinids; habitat deficit easing fish overcrowding circumstances, which lead to occurrences and outbreaks of diseases; etc.

Based on the biological and ecological characteristics of the two sampled fish species of conservative interest and on the identified problems in relation with this species throughout the six years of monitoring activities, some management directions can be highlighted so that basin managers can have the key information and recommendations needed to preserve a good quantitative and qualitative conservation status of the local water resources and fish populations in synergic climate change and anthropogenic impact conditions.

Drought is a natural disruption including aquatic ecosystems in terms of physical and chemical water quality, increased fish death rates, and decreased fish birth rates and/or expanding migration rates, and can be an important factor in destruction of aquatic communities; for fish to remain in affected lotic systems, they must have refuge from interfering factors. Refuges' dimension, commonness, and connectedness play an important role in fish populations' ecological status and persistence. Population dynamics of fish using refuges during drought are best modeled by modified source-sink dynamics, but such dynamics are likely to change with spatial scale [154–158].

For the studied lotic systems, habitats, and their fish populations ecological status recovery, as a part of "a best practice" management of the researched area, relatively numerous new refuge habitats should be created and properly managed: nine times more than the existing number on the Dupuş River, 10 times more on the Biertan River, 0.4 times more on the Valchid River, 10 times more on the Laslea River, eight times more on the Mălâncrav River, and six times more on the Felţa River. Among all of these rivers, the Valchid River state reveals a potential good status to be reached by all lotic systems in the area. We can understand now how this area's conditions were in the past, and why, in some localities, coat of arms waterfowls were present (Erika Schneider-Binder *in verbis*).

A complex, integrated, and permanent monitoring system should be implemented in the studied area, based on the fact that the physic-chemical and biological variables can show and anticipate the human impact actions and climate change effects on lotic systems' basin ecologic status and perspectives [159]. For the efficiency of the proposed monitoring activities, people with appropriate fish-related taxonomic skills should be involved [160].

The torrential nature of the superficial flow in the studied lotic ecosystem basins set off high maximum flows especially in rainy periods and minor flows, with very low-flow episodes, during drought periods of the year [98], periods which are more numerous and longer under the present climate changes. The researched area's geomorphologic processes are of high amplitude, have a high frequency, and an intensity of manifestation that confers on them a risk character on the local geomorphosystems [151], especially in the relatively new appearance of climate change effects, including on the refuge habitats of fish.

Sediment motion, flow, amassing, and clogging are influential phenomena in lotic habitats and their associated fish communities due to their significance for: riverbed features, river channel morphology and stability, and refuge habitats availability and quality. In the studied area, the sediment entrainment, transport, and deposition induced a significant refuge habitat loss with associated fish communities, decreasing living conditions. This situation is stimulated especially in the climate change context of change in flow regime, respectively, the diminishing of the water flow in the drought periods, through affecting entrainment, transport, and deposition processes. Changes in the frequency, duration, and

magnitude of flows competent to move the pre-existent bed materials have significance for substrate character formation and maintenance. For example, if riffles are not sufficiently flushed on a regular enough basis, fine sediment deposits amass in the interstices among the gravels and rocks, lowering or even removing the interstitial micro-habitats. Over the longer term, the hydrographical net substrate is buried, depth sectors/refuge habitats are clogged, and some disappear, and all of this leads to the loss of a natural series of river sectors along with the refuge habitats. Reductions in the frequency, duration, and magnitude of flows sufficient for transporting tributary sediment inputs further downstream have significance for river channels sedimentology and morphology, as sediment bars tend to expand, including in the confluence areas with tributaries, reducing fish access and mobility to long sectors of habitats and their resources.

The geomorphologic balance adjustment and sustenance in the studied area can be dealt with in an anthropic way by a set of measures for the prevention and diminishing of the effects of geomorphologic risk processes, but the witnessing of their manifestation remains for long periods, and needs a reconversion of the lands and a realistic management of the soil and sediments in the resilience limits of the area [151].

4.2. Fish Fauna Refuge Habitats Management Elements Proposals

It must be highlighted that no such research approach regarding the south-east Carpathians small rivers fish refuge habitats was previously realized.

Appropriate basin management measures should begin from the following elements: water is part of the environment and for that reason, different users can adapt only to the surplus quantity that is naturally available from rivers. In nature, there is more water in riverine systems than is needed for support of the riverine ecosystems; if the main features of the natural flow regime can be identified and adequately maintained in a changed flow regime, then the valuable biota should be preserved.

The management measures should mostly include: basin soil stabilization and conservation, slopes and tributaries erosion diminishing measures, treatment of point sources, etc.

The silting of deep stream habitats is a natural physical phenomenon which cannot be avoided, but by understanding the effects of hydro-morphological pressure due to a lack of basin sediment management, mitigation of this situation's effects on fish refuge habitats can be obtained based on basin sediment management measures: buildups of sediments could be managed by physical intervention like mechanical raking or excavation; restoration of more natural levels of sediment inputs reduce the demand imposed on streams to transport and rework elevated sediment loads; creating outside-of-river-beds storage ponds in which, through some mobile diversion dams, the high-flow period water will be channeled for the deposition of sediments before they can clog the refuge habitats; and all the torrent and soil erosion control works in the basin should be carried out.

Numerous forestry management measures can be useful for basin sediment management: the forest stands' vertical and horizontal structure should be as close as possible to its natural model (multi-layers, groups, and patches) in order to reduce soils being destabilized because of slope characteristics, loss of moisture, loss of large canopy cover, loss of root strength, and etc.; permanent watercourses will be protected by commercial intervention with a minimum 50-m-wide stripe on both sides of the watercourse. It is important to keep and respect the natural dynamics of habitats (i.e., reed beds, sedges and forests), together with their necromass (i.e., died wood), in banks (i.e., major/minor riverbed and alluvial terraces) and in water. The cross-over, in accidental or extraordinary cases when it cannot be avoided, will be made over the shortest distance on installations adopted to keep the water clean and soil erosion at a minimum; riparian forest and the natural bushy and grassy, local vegetation and flora will be strictly protected; any timber harvesting or transport activity is recommended to take place on a frozen substrate, covered by snow and/or ice and on well-maintained forestry roads with a layer of mineral aggregates on top of the road; the network of forestry roads must be optimally dimensioned for maximum efficiency with the minimum amount of damage; existing roads should be preserved and

Atmosphere **2021**, 12, 1209 17 of 56

maintained in order to avoid or minimize erosion, sediment transport, and accumulation in the area; building of new forestry roads should be avoided; ecologically friendly, low-impact logging technologies (oxen, horses, cableway-skidders) are always preferred; timber will not be removed from forests during or after precipitation while the soil is moist; skid-roads will always be designed, built, and monitored in order to avoid soil-erosion as much as possible, ensure the protection of permanent and temporary watercourses, and protect remaining trees; sensitive areas like potential land-slide zones, talus, cliffs, steep slopes, etc., will be identified, protected (excepted from logging), and monitored; it will be prohibited to store timber (even for short periods of time) in the riverbed, on its banks, and on the minimum 50-m-wide protection stripes adjacent to both perennial and ephemeral waterways. All the vegetation within the protection belts shall remain intact; intervention cuttings will be applied in openings with a diameter up to a tree height, from which the old trees can be completely removed; timber harvesting will not exceed 10% of the volume of the stand (exceptions can be allowed in special accidental situations, for example windfalls and/or snowfalls, etc.), and the harvest volume will be correlated with the condition of the stand, the dynamics of natural regeneration, and with assigned conservation requirements; logging techniques will be adopted to minimize the level of injuries to the remaining trees and soil; if there are stands in which the natural regeneration is very difficult or stands are affected by calamities, replanting or direct sowings will be carried out using only seminological material of local origin or, if not possible, from identical ecotypes; timber harvesting access corridors should run parallel to the lotic and lentic ecosystems; pioneer species will not be extracted as they are important for soil improvement; illegal logging will be controlled with the aim of eradicating illegitimate logging activities; during logging and timber transport activities, sediment traps will be installed on the main watercourses (with around 500 m distance between them), and will be cleaned as often as necessary, with their evacuation/transport in areas that do not influence the degree of sedimentation in waterways; construction/monitoring/maintenance of drainage ditches for liquid and sediment flows from the transport routes designed to manage excessive and rapid precipitation events that are characteristic of the mountain area; installation of sediment traps (with around 500 m distance between them) on ditches used to evacuate liquids from the transport routes, cleaned as often as necessary, with the anticipation that the proposed sediment traps will stop, or at least diminish, the potential of these channels' networks to be an unwanted sediment delivery system directly to downstream water bodies; leafy branches and debris left over from the logging will be placed on remaining stumps; full reforestation of the watershed with canopy projection over 0.8 (to reduce the kinetic energy of raindrops on the soil surface, surface runoff from precipitation, air currents, solar radiation, and minimize large temperature differences, etc.) and a subsequent forest management regime; excluding human activity in the riverbed of watercourses and preserving permanent or temporary riparian wetlands as natural sediment traps during periods of increased precipitations and high flows; the construction of new bridges, if needed, should not narrow the waterway to avoid increasing water speed and its capacity for erosion and sediment transport to downstream sectors; ecological restoration of sediment deposits formed at high waters in the riparian areas by fixing sediments or planting on sedimentary areas will prevent sediments from moving downstream in subsequent episodes of high flows; efforts should be made to favor existing flora, undergrowth, shrubs, and the herbaceous bed; it is acceptable to intervene with sowing or planting in critical areas; leaving the stumps in situ; and controlling waste management [152,153].

Sediment management in watersheds is necessary for their water quality, but indirectly, sediments are also the sources of other problems. Sediments are not unmixed and can be adhered to or can bear pollutants. To prevent such situations, various measures can be enforced: monitoring tributary torrents, slopes, and banks, etc., specifically those prone to accidental or permanent erosion; in sectors with accidental erosion, its effects can be drop off with blankets, sandbags, gravel bags, rugs, plastic materials barricades, etc., until the ecological state is secured through ecological rehabilitation and reconstruction;

development of dense, vegetated fencerows, due to their function as sediment traps; banning the extraction of mineral resources in the basin; banning damming or regulating riverbeds, with the exception of debris basins, settling ponds, and other similar structures which can catch and retain sediments, which should then be frequently cleaned up; banning burning vegetation and trimmings; banning grazing and watering domestic animals in the forest; in pastoral lands, grazing will be organized to prevent the destruction of flora, soil compaction and the onset of erosion phenomena and will even be banned in sensitive seasons or sectors; a ban on the substitution forests and pastures with intensive agriculture lands; small-scale family farms are preferable to big-scale, industrial farms; and natural water filtration sectors and retention ponds should be protected and created and largely used in localities and in opposition solid sectors, growth runoff, and the transportation of sediments should be reduced, particularly hard sectors linked with the construction of buildings and roads infrastructure [152,153].

The general indiscipline with the dispositions commanding the wastewater management and the deficiency of dilution is one of the main causes for some of the researched sectors' environmental bad situations. In this circumstance some management elements are suggested: rising water use performance through general use of contour meters and trustworthy transport pipelines; the development of a hazardous waste site assessment and monitoring unit; the protected lotic sectors must be big and abundant enough to admit the river natural self-cleaning processes to work; the lotic ecosystems must be used like ecological capital seeking to decrease the costs for water cleaning technologies and low-cost fish protein for local consumers.

The present hydrotechnical works' impact should be reduced following some main management directions: increasing the river assimilative capacity thorough its restoration activities; revitalization of the traditions for land protection and use; avoiding the impact of wetland loss; and restoration of sectors of typical lotic ecosystems.

The riverine land exploitation should follow some main directions in this respect: determining the policies for cultivation of multi-year cultures; rehabilitation of the riverine forest corridor, hoping also in areas where the forest and other ecosystems in contact can be allowed to evolve according to natural dynamics; prohibiting access to the upper parts of the catchment areas so that spontaneous perennial vegetation could regenerate in good conditions and limit erosion damages; and rotating sylviculture and grazing (diminishing forestry, agriculture, and livestock impacts) with regard to seasonal conditions, especially on the river adjacent areas.

To sustain the protection of the conservative interest fish species and their habitats, their shelters should to be protected from all man-related aggression; the fact that proper protection is a useful help to the economic development of the rural communities should be highlighted; and complementarily should exist between human society's development and conservation.

The collector river, The Târnava Mare River, which belongs, together with some of its tributaries, to the Natura 2000 Sighişoara-Târnava Mare protected area, cannot be properly managed if its tributaries are not in the ecological state to offer permanent refuge habitats for fish reproduction, development at early growing stages, feeding, and refuge in periods of accidental pollution and high flows.

The elements of the design used for the management of these river basins management can be followed as a general suggested model for other similar Carpathian Basin river basins of conservation interest facing similar environmental issues.

5. Conclusions

The global increasing temperature and other human activities impact induced the hydrologic net and habitats alteration, with a decrease of needed refuge habitats for freshwater fish, diminishing the fish distribution and abundance in the studied area.

In the new climate change scenario, an ongoing pattern in the context of the alreadypresent human impact stress, especially the small hydrological nets, their lotic refuge

habitats, and associated fish fauna are under a significant increasing environmental and anthropogenic risk due to an accentuated, new game changer, the drought/low flows, even in what have been, until recently, considered safe geographical areas like the Carpathian Basin.

New proactive special in situ adapted assessment, monitoring, and management integrated systems should be designed and implemented in such risky, potential hot spots to prevent and mitigate these present and future negative effects for the conservation and restoration of fish communities.

Poor water and land use imposed long-term effects on natural lotic systems, namely a change in the physical structure and substratum cover of fish habitat and the fish themselves. This is due to the human-induced, increase in fine sediment clogging in the refuge habitats of fish, which had an adverse effect on them, a process in a continuous acceleration due to climate change-induced diminishing of liquid flow on streams.

A composite model of climatic and anthropogenic induced threats and pressures of the researched river basins has significantly jeopardized the ecological status of its fish. As indirect (climate changes) and direct (various human activities in the basin) human impact affects the lotic habitats, they have become, in some sectors, critically altered or degraded, and the fish populations of conservative interest, and others, have been affected.

For the studied lotic systems' fish populations ecological status recovery, relatively numerous new refuge habitats for fish should be created: nine times more than the existing number on the Dupuş River, 10 times more on the Biertan River, 0.4 times more on the Valchid River, 10 times more on the Laslea River, eight times more on the Mălâncrav River, and six times more on the Felţa River.

The habitat managers are required to specifically monitor the extent to which the changes in physical structures and cover for fish refuge habitats will affect these fish populations in the future, and a key management element should be the refuge habitats' proper management and the creation of others.

The proposed fish refuge habitat monitoring and the creation of new ones should increase the fish survival rate and the recovery of species populations experiencing climate change-induced environmental disturbance.

Author Contributions: Conceptualization, D.B. and A.C.-B.; methodology, D.B., A.S., K.C., S.B. and A.C.-B.; software, A.S.; validation, D.B. and A.C.-B.; formal analysis, D.B., A.S., K.C., S.B. and A.C.-B.; investigation, D.B., A.S. and A.C.-B.; resources, D.B., A.S. and A.C.-B.; data curation, D.B. and A.S.; writing—original draft preparation, D.B., A.S., K.C., S.B. and A.C.-B.; writing—review and editing, D.B. and A.C.-B.; visualization, D.B., A.S., K.C., S.B. and A.C.-B.; supervision, A.C.-B.; project administration, D.B.; funding acquisition, A.C.-B. All authors have read and agreed to the published version of the manuscript. The first and the last authors have equal contributions.

Funding: The APC was funded by Lucian Blaga University of Sibiu, Applied Ecology Research Center, and Hasso Platner Foundation research action LBUS-RC 2020-01-12.

Institutional Review Board Statement: Not applicable.

Informed Consent Statement: Not applicable.

Data Availability Statement: The data presented in this study are available within the article.

Acknowledgments: The project was financed by Lucian Blaga University of Sibiu, Applied Ecology Research Center, and Hasso Platner Foundation research action LBUS-RC 2020-01-12. The first and the last authors thank to their students (Ceauşu M., Tchoumta R. and Nagapin S.) for their active involvement in the field activities. Last but not least the authors thank for the editorial English language support to Baumgartel D., writer/editor in Lausanne, Switzerland, and to Atmosphere journal editors and reviewers support.

Conflicts of Interest: The authors declare no conflict of interest. The funders had no role in the design of the study; in the collection, analyses, or interpretation of data; in the writing of the manuscript, or in the decision to publish the results.

Appendix A

Table A1. Dupuş River Habitat Characteristics.

Station Code	R-Refuge/M- Downstream Refuge Sector	Refuge Depth (cm)	Banks Description	Land Use	Substrate	Banks Height (m)	Fish Presence	Minor Riverbed Width (cm)	GPS Coordinates	Others
A1D0	R	35	Arboreal layer	Arable	Oozy	3		70	46°10′46.0″ N 24°28′20.6″ E	Lush vegetation and branches in the riverbed
AD1	R	80	Arboreal layer	Arable	Oozy	0.5		70	46°10′41.6″ N 24°28′39.2″ E	100 m upstream accumulation lake with fish, probably holiday house, rush, floodplain
A1D2	R	50	Arboreal layer	Arable	Oozy	1	+	100	46°10′36.6″ N 24°28′57.3″ E	Downstream 100 m from the lake, lush vegetation, plastic wastes
A1D3	R	150	Arboreal layer	Arable	Oozy	0.5		120	46°10′24.9″ N 24°29′06.6″ E	Meander, sheep farm, metal, plastic, textile waste
A1D4	R	30	Arboreal layer	Grassland	Oozy	0.5		60	46°10′24.9″ N 24°29′06.7″ E	Lush vegetation
A1D5	R	60	Arboreal layer	Arable	Oozy	3		60	46°10′11.0″ N 24°29′18.1″ E	Bridge, furniture waste
A1D6	R	30	Arboreal layer	Arable	Oozy	3		50	46°10′00.0″ N 24°29′27.0″ E	Rush
A1D7	M	20	Arboreal layer	Arable	Sandy	2	+	60	46°09′51.5″ N 24°29′32.6″ E	Sheep farm
A1D8	M	20	Shrub layer	Arable	Oozy	2		60	46°09′38.8″ N 24°29′41.1″ E	Rush, Plastic wastes
A1D9	M	20	Shrub layer	Arable	Oozy	2		40	46°09′25.5″ N 24°29′37.6″ E	Wool waste, construction (brick, tile), at the entrance in Dupus village
A1D10	M	15	Shrub layer	In locality	Oozy	1.5		30	46°09′15.7″ N 24°29′41.7″ E	Minor riverbed with grass vegetation

Table A1. Cont.

Station Code	R-Refuge/M- Downstream Refuge Sector	Refuge Depth (cm)	Banks Description	Land Use	Substrate	Banks Height (m)	Fish Presence	Minor Riverbed Width (cm)	GPS Coordinates	Others
A1D11	M	15	Shrub layer	In locality	Sandy	2		35	46°09′06.3″ N 24°29′43.7″ E	
A1D12	M	15	Shrub layer	In locality	Sandy	1.5		35	46°08′54.9″ N 24°29′36.7″ E	
A1D13	M	15	Shrub layer	Arable	Oozy	2		35	46°08′47.3″ N 24°29′25.8″ E	At the exit of the village, branches in the riverbed
A1D14	M	10	Shrub layer and arboreal	Pasture	Oozy	0.5		20	46°08′38.3″ N 24°29′23.3″ E	Rush, cattle farm, close to the river source

Table A2. Biertan River Habitat Characteristics.

Station Code	R-Refuge/M- Downstream Refuge Sector	Refuge Depth (cm)	Banks Description	Land Use	Substrate	Banks Height (m)	Fish Presence	Minor Riverbed Width (cm)	GPS Coordinates	Others
A2B0	R	75	Arboreal layer and grass	Arable	Oozy	5	+	200	46°12′50.3″ N 24°32′04.7″ E	Confluence with Tarnava Mare (close to the road and railway
A2B1	R	35	Shrub and arboreal layer	Arable	Oozy	4		150	46°12′51.3″ N 24°32′04.1″ E	
A2B2	R	50	Arboreal layer	Arable	Oozy	4		200	46°12′45.4″ N 24°32′08.0″ E	Plastic waste
A2B3	R	60	Shrub layer	Arable	Oozy	2		150	46°12′46.3″ N 24°32′17.4″ E	Waste metal, plastic, textiles
A2B4	R	55	Shrub layer	Arable	Oozy	2		150	46°12′46.0″ N 24°32′17.5″ E	Rush, polystyrene, plastic waste
A2B5	R	55	Grass layer	Arable	Oozy	3		300	46°12′44.4″ N 24°32′23.9″ E	Concreted banks, near the railway bridge
A2B6	M	25	Grass layer	Pasture	Oozy, concreted	3		400	46°12′42.3″ N 24°32′30.1″ E	Banks and bed of the river concreted on a length of 30 m
A2B7	R	40	Grass layer	Arable and pasture	Oozy	2		100	46°12′42.3″ N 24°32′30.8″ E	Reeds, gardens
A2B8	R	60	Grass layer	Arable and In locality	Oozy	2		150	46°12′40.5″ N 24°32′40.3″ E	Entrance to Saros on Tarnave
A2B9	R	35	Grass layer	In locality	Oozy	2		150	46°12′40.5″ N 24°32′40.5″ E	In the village, Saros on Tarnave, drenate banks, stone nets
A2B10	R	65	Grass layer	In locality	Oozy	2		150	46°12′32.7″ N 24°32′46.8″ E	Sewer holes, untreated wastewater, plastic waste, manure dumps
A2B11	R	60	Grass layer	In locality	Oozy	2	+	100	46°12′27.9″ N 24°32′45.7″ E	Sewer holes, untreated wastewater, plastic waste, manure dumps
A2B12	R	50	Grass layer	In locality	Oozy	2		100	46°12′22.5″ N 24°32′44.6″ E	Discharge of wastewater, traces and smell of detergents

Table A2. Cont.

Station Code	R-Refuge/M- Downstream Refuge Sector	Refuge Depth (cm)	Banks Description	Land Use	Substrate	Banks Height (m)	Fish Presence	Minor Riverbed Width (cm)	GPS Coordinates	Others
A2B13	R	100	Grass layer	In locality	Oozy	1.5		100	46°12′18.2″ N 24°32′41.8″ E	Discharge of wastewater
A2B14	R	45	Grass layer and shrub	In locality	Oozy	1.5		100	46°12′18.2″ N 24°32′41.8″ E	Plastic waste, rush
A2B15	R	40	Grass layer	In locality	Oozy	1.5	+	100	46°12′09.0″ N 24°32′39.7″ E	
A2B16	R	60	Grass layer	In locality and pasture	Oozy	1.5	+	100	46°12′07.7″ N 24°32′39.2″ E	Pumping from the river for irrigation
A2B17	R	55	Grass layer	Pasture	Oozy	2		150	46°11′58.0″ N 24°32′40.9″ E	Plastic waste
A2B18	R	40	Shrub layer	Pasture	Oozy	2		150	46°11′52.7″ N 24°32′37.9″ E	
A2B19	R	70	Shrub layer	Pasture	Oozy	2	+	200	46°11′52.1″ N 24°32′38.6″ E	
A2B20	R	90	Arboreal layer	Arable	Oozy	1.5		150	46°11′45.2″ N 24°32′39.0″ E	Sector with meanders and fallen trees in the minor riverbed
A2B21	R	100	Arboreal layer	Arable	Oozy	1.5		150	46°11′42.0″ N 24°32′31.3″ E	Plastic waste
A2B22	R	60	Arboreal layer	Arable	Oozy	2		150	46°11′42.2″ N 24°32′31.1″ E	Hard to reach, twigs
A2B23	R	65	Arboreal layer	Arable	Oozy	2		150	46°11′36.1″ N 24°32′32.7″ E	
A2B24	М	25	Arboreal layer	Arable	Oozy	2		150	46°11′28.4″ N 24°32′30.9″ E	Plastic waste
A2B25	R	95	Arboreal layer	Arable	Oozy	2		150	46°11′28.2″ N 24°32′30.7″ E	Fallen branches in the minor riverbed, many nettles, traces of deer crossing

Table A2. Cont.

Station Code	R-Refuge/M- Downstream Refuge Sector	Refuge Depth (cm)	Banks Description	Land Use	Substrate	Banks Height (m)	Fish Presence	Minor Riverbed Width (cm)	GPS Coordinates	Others
A2B26	R	80	Arboreal layer	Arable	Oozy	1.5		150	46°11′25.6″ N 24°32′31.3″ E	Meandered sector, with high meanders, low flow speed
A2B27	R	55	Arboreal layer	Arable	Oozy	2		150	46°11′21.4″ N 24°32′35.1″ E	Meandering, bridge crossing
A2B28	R	25	Shrub layer	Arable and grass	Oozy	2		200	46°11′14.2″ N 24°32′30.0″ E	
A2B29	R	80	Shrub layer	Arable and grass	Oozy	2		200	46°13′16.6″ N 24°33′01.7″ E	Plastic waste
A2B30	R	40	Arboreal layer	Arable and grass	Oozy	1.5		200	46°13′16.6″ N 24°33′01.7″ E	
A2B31	R	120	Arboreal layer	Arable and grass	Oozy	1.5		200	46°11′06.7″ N 24°32′32.4″ E	Large meanders, sheepfold without animals probably present by cows
A2B32	R	45	Grass layer and arboreal	Arable	Oozy	1.5		150	46°11′09.3″ N 24°32′27.3″ E	Floodplain
A2B33	R	40	Grass layers and arboreal	Arable	Oozy	5.5		150	46°13′16.9″ N 24°33′01.8″ E	
A2B34	M	25	Arboreal layer	Arable	Oozy	3		150	46°13′16.9″ N 24°33′01.8″ E	
A2B35	R	55	Shrub layer	Arable	Oozy	2		150	46°10′55.1″ N 24°32′26.5″ E	
A2B36	R	70	Shrub layer	Arable and grassland	Oozy	2		200	46°10′44.7″ N 24°32′27.1″ E	
A2B37	R	80	Arboreal layer	Arable and grassland	Oozy	3		200	46°10′44.7″ N 24°32′27.1″ E	
A2B38	R	30	Arboreal layer	Arable	Oozy	5		200	46°10′31.2″ N 24°32′21.1″ E	

Table A2. Cont.

Station Code	R-Refuge/M- Downstream Refuge Sector	Refuge Depth (cm)	Banks Description	Land Use	Substrate	Banks Height (m)	Fish Presence	Minor Riverbed Width (cm)	GPS Coordinates	Others
A2B39	R	45	Arboreal layer	Arable	Oozy	6		150	46°10′31.2″ N 24°32′21.1″ E	Landslide, denuded shore, meander, poultry farm across the street
A2B40	R	70	Arboreal layer	Arable	Oozy	5		200	46°13′05.2″ N 24°32′42.2″ E	Wildly
A2B41	R	70	Arboreal layer	Arable and grassland	Oozy	4		150	46°13′04.3″ N 24°32′58.4″ E	
A2B42	R	40	Shrub layer	Arable	Oozy	4		150	46°09′51.7″ N 24°32′06.1″ E	Wildly
A2B43	R	60	Grass layer and arboreal	Arable	Oozy	4		150	46°09′58.3″ N 24°32′07.8″ E	Plastic waste, fallen trees in the minor riverbed
A2B44	R	60	Grass layer and arboreal	Arable	Oozy	4		150	46°09′49.0″ N 24°32′04.1″ E	
A2B45	M	20	Shrub layer and arboreal	Arable and pasture	Rocky	2		150	46°09′47.4″ N 24°32′04.6″ E	Construction and plastic waste, possible sheep farm, traces of wool on branches
A2B46	R	40	Arboreal layer	Arable	Oozy	4		150	46°09′33.3″ N 24°31′56.4″ E	
A2B47	R	45	Shrub layer and arboreal	Arable	Oozy	4.5		200	46°09′16.1″ N 24°31′47.1″ E	Wild, hard to reach, closed by shrub vegetation
A2B48	R	65	Shrub layer	Arable	Oozy	4		200	46°09′10.1″ N 24°31′43.9″ E	
A2B49	R	45	Shrub layer	Arable	Oozy	4		200	46°09′04.2″ N 24°31′40.7″ E	Steep banks
A2B50	R	120	Shrub layer	Arable	Oozy	1.5		200	46°08′58.6″ N 24°31′37.1″ E	Many plastics waste, twig dam, cloudy water
A2B51	R	40	Shrub layer	Arable	Oozy	3		150	46°08′39.2″ N 24°31′24.6″ E	

Table A2. Cont.

Station Code	R-Refuge/M- Downstream Refuge Sector	Refuge Depth (cm)	Banks Description	Land Use	Substrate	Banks Height (m)	Fish Presence	Minor Riverbed Width (cm)	GPS Coordinates	Others
A2B52	M	25	Shrub layer	In locality	Oozy	2		150	46°08′32.7″ N 24°31′20.5″ E	
A2B53	R	35	Grass layer	In locality	Oozy	2		150	46°08′34.5″ N 24°31′21.8″ E	
A2B54	M	25	Shrub layer	In locality	Oozy	2		150	46°08′32.7″ N 24°31′20.5″ E	
A2B55	M	25	Shrub layer	In locality	Oozy	2		150	46°08′18.4″ N 24°31′26.8″ E	In the village, bridge under construction, river channeled through pipes
A2B56	M	20	Shrub layer	In locality	Oozy	2		150	46°08′05.3″ N 24°31′14.8″ E	
A2B57	M	25	Shrub layer	In locality	Oozy	1.5		150	46°08′05.3″ N 24°31′14.8″ E	
A2B58	R	35	Shrub layer	Arable	Oozy	2		150	46°08′04.3″ N 24°31′09.2″ E	
A2B59	R	35	Arboreal layer	Arable	Oozy	2		150	46°08′02.8″ N 24°31′05.1″ E	
A2B60	R	35	Arboreal layer	Arable	Oozy	1.5		150	46°07′59.3″ N 24°31′01.5″ E	
A2B61	R	35	Shrub layer	Arable and grassland	Oozy	1.5		100	46°07′13.8″ N 24°29′59.2″ E	
A2B62	R	30	Shrub layer	Arable	Oozy	2		100	46°06′59.2″ N 24°29′41.8″ E	
A2B63	R	55	Arboreal layer	Pasture	Oozy	2		150	46°06′46.8″ N 24°29′30.3″ E	Twigs in the minor riverbed
A2B64	R	30	Arboreal layer	Arable	Oozy	2		150	46°06′47.4″ N 24°29′29.7″ E	Underarm clay
A2B65	R	40	Arboreal layer	Arable	Oozy	2		100	46°06′31.7″ N 24°29′06.8″ E	Cow farm

Table A2. Cont.

Station Code	R-Refuge/M- Downstream Refuge Sector	Refuge Depth (cm)	Banks Description	Land Use	Substrate	Banks Height (m)	Fish Presence	Minor Riverbed Width (cm)	GPS Coordinates	Others
A2B66	R	35	Grassy layer	Arable	Oozy	2		55	46°06′29.2″ N 24°29′05.4″ E	
A2B67	R	35	Grass layer	Arable	Oozy	2		60	46°06′23.8″ N 24°28′57.0″ E	
A2B68	R	30	Grass layer	Arable	Oozy	2		80	46°06′13.2″ N 24°29′00.5″ E	
A2B69	М	25	Grass layer	In locality and Arable	Oozy	1.5		55	46°06′10.2″ N 24°29′00.3″ E	
A2B70	М	25	Grass layer	In locality and Arable	Oozy	1	-	55	46°05′56.7″ N 24°28′48.7″ E	Green water, eutrophication
A2B71	М	25	Grass layer	In locality and Arable	Oozy	1		55	46°05′59.0″ N 24°28′52.5″ E	Plastic waste
A2B72	М	15	Grass layer	In locality and Arable	Oozy			55	46°05′58.1″ N 24°28′52.3″ E	Discharges of domestic water directly into the river
A2B73	М	20	Grass layer and arboreal	In locality	Oozy	1.5		55	46°05′37.7″ N 24°28′35.9″ E	Discharge of domestic water directly into the river
A2B74	M	15	Grass layer	In locality and arable	Oozy	1.5		55	46°05′35.5″ N 24°28′35.4″ E	
A2B75	М	15	Grass layer and shrub	Pasture	Oozy	2		55	46°05′14.4″ N 24°28′37.7″ E	
A2B76	R	35	Grass layer	Pasture	Oozy	2		70	46°04′60.0″ N 24°28′34.8″ E	Plastic and electronic waste
A2B77	M	15	Grass layer	Pasture	Oozy	0.5		50	46°05′00.7″ N 24°28′31.3″ E	Wetland, rush
A2B78	М	5	Arboreal layer	Pasture and Forest		0.5		-	46°04′27.5″ N 24°28′40.2″ E	Spring area

Table A3. Valchid River habitat characteristics.

Station Code	R-Refuge/M- Downstream Refuge Sector	Refuge Depth (cm)	Banks Description	Land Use	Substrate	Banks Height (m)	Fish Presence	Minor Riverbed Width (cm)	GPS Coordinates	Others
A3V0	R	60	Shrub and arboreal layer	Pasture and arable	Oozy	5	+	300	46°13′10.7″ N 24°35′52.9″ E	Valchid confluence with Tarnava Mare, near to the road
A3V1	R	35	Shrub and arboreal layer	Pasture and arable	Oozy	1	+	200	46°13′13.0″ N 24°35′48.9″ E	
A3V2	R	51	Concreted banks	Pasture and arable		3		200	46°13′12.1″ N 24°35′51.9″ E	River channeled on a portion of 5 m, upstream banks and concrete riverbed, road, railway
A3V3	R	27	Concreted banks	Arable		4		800	46°13′12.0″ N 24°35′52.1″ E	Succession of concrete thresholds of about 60 cm
A3V4	R	45	Grassy layer	Arable	Oozy	4		250	46°13′08.5″ N 24°35′56.7″ E	Boulder Dam
A3V5	R	100	Shrub layer	Arable	Oozy	4		200	46°13′08.2″ N 24°35′59.1″ E	
A3V6	R	80	Arboreal layer	Arable	Oozy	6	+	200	46°13′07.1″ N 24°36′01.3″ E	
A3V7	R	100	Grassy and arboreal layer	Arable	Oozy	4.5	+	200	46°13′06.6″ N 24°36′05.0″ E	
A3V8	R	120	Grassy layer, Exposed shore, without trees	Arable	Oozy	1.5		200	46°13′06.3″ N 24°36′08.8″ E	Low flow rate
A3V9	R	130	Shrub layer	Arable	Oozy	2		200	46°13′02.8″ N 24°36′07.0″ E	
A3V10	M	no refuges, fleeting	Grassy layer and denuded banks	Arable	Oozy	1.5		200	46°12′58.2″ N 24°36′07.2″ E	
A3V11	R	110	Arboreal layer	Arable	Oozy	1		200	46°13′34.4″ N 24°37′52.6″ E	
A3V12	R	35	Arboreal layer	Arable	Oozy	1.5		200	46°12′53.9″ N 24°36′04.9″ E	

Table A3. Cont.

Station Code	R-Refuge/M- Downstream Refuge Sector	Refuge Depth (cm)	Banks Description	Land Use	Substrate	Banks Height (m)	Fish Presence	Minor Riverbed Width (cm)	GPS Coordinates	Others
A3V13	R	85	Arboreal layer	Arable	Oozy	2		200	46°12′53.6″ N 24°36′05.9″ E	
A3V14	R	40	Arboreal layer	Arable	Oozy	2		250	46°12′47.6″ N 24°36′04.9″ E	
A3V15	R	150	Arboreal layer	Arable	Oozy	2		250	46°12′45.5″ N 24°36′03.8″ E	Cloudy water
A3V16	R	100	Arboreal layer	Arable	Oozy	3		200	46°12′45.6″ N 24°36′03.8″ E	
A3V17	R	120	Arboreal layer	Arable	Oozy	2		200	46°12′43.3″ N 24°36′03.4″ E	Beaver dam
A3V18	R	102	Arboreal layer	Pasture	Oozy	2		150	46°12′43.0″ N 24°36′03.4″ E	
A3V19	R	120	Arboreal layer	Arable	Oozy			200	46°12′42.3″ N 24°36′04.1″ E	
A3V20	R	35	Arboreal layer	Pasture	Oozy	2		150	46°12′37.1″ N 24°36′03.9″ E	Household waste (plastic, pet, cardboard, textiles)
A3V21	R	50	Arboreal layer	Pasture	Oozy	3		200	46°13′25.7″ N 24°36′36.1″ E	
A3V22	R	30	Arboreal layer	Pasture	Gravel, ballast	2		150	46°12′39.4″ N 24°36′10.3″ E	
A3V23	М	Shallow depth	Arboreal layer	Pasture	Gravel, ballast	2		150	46°12′39.4″ N 24°36′10.3″ E	
A3V24	R	55	Arboreal layer	Pasture	Oozy	3		100	46°12′24.3″ N 24°36′01.0″ E	
A3V25	R	65	Arboreal layer	Pasture	Oozy	3		100	46°12′20.4″ N 24°36′03.3″ E	
A3V26	R	45	Arboreal layer	Pasture	Oozy	1.5		100	46°13′06.9″ N 24°36′26.9″ E	Secondary arm

Table A3. Cont.

Station Code	R-Refuge/M- Downstream Refuge Sector	Refuge Depth (cm)	Banks Description	Land Use	Substrate	Banks Height (m)	Fish Presence	Minor Riverbed Width (cm)	GPS Coordinates	Others
A3V27	R	70	Arboreal layer	Pasture	Oozy	2		100	46°13′16.9″ N 24°36′32.1″ E	
A3V28	R	50	Arboreal layer	Pasture	Oozy	2		200	46°13′22.3″ N 24°36′34.8″ E	
A3V29	R	100	Arboreal layer	Arable	Oozy	2		150	46°13′29.4″ N 24°36′38.5″ E	Foam stain of 1 m ² , waste (pet, bran), fallen trees
A3V30	R	160	Arboreal layer	Arable	Oozy	2		150	46°12′10.1″ N 24°35′48.5″ E	
A3V31	R	120	Arboreal layer	Arable	Oozy	4		150	46°12′06.2″ N 24°35′47.1″ E	Low flow rate, 50 cm course width
A3V32	R	60	Arboreal layer	Pasture	Oozy	2		100	46°12′05.3″ N 24°35′43.7″ E	Low flow rate, course width of 50 cm, forest
A3V33	R	80	Arboreal layer	Arable	Oozy	2		150	46°12′03.3″ N 24°35′41.9″ E	
A3V34	R	90	Arboreal layer	Arable	Oozy	3		150	46°12′01.7″ N 24°35′40.3″ E	
A3V35	R	70	Arboreal layer	Arable	Oozy	3		180	46°11′59.9″ N 24°35′38.7″ E	
A3V36	R	120	Arboreal layer	Arable	Oozy	2		220	46°11′57.6″ N 24°35′34.7″ E	
A3V37	М	25	Arboreal layer	Arable				200	46°11′55.7″ N 24°35′30.0″ E	Sheepfold
A3V38	R	130	Arboreal layer	Arable	Oozy	3		150	46°11′55.7″ N 24°35′29.7″ E	Sheepfold
A3V39	R	130	Arboreal layer	Arable	Oozy	3	+	180	46°11′56.6″ N 24°35′30.9″ E	

Table A3. Cont.

Station Code	R-Refuge/M- Downstream Refuge Sector	Refuge Depth (cm)	Banks Description	Land Use	Substrate	Banks Height (m)	Fish Presence	Minor Riverbed Width (cm)	GPS Coordinates	Others
A3V40	R	75	Arboreal layer	Arable	Oozy	1.5	+	150	46°11′52.7″ N 24°35′20.9″ E	Sheepfold, culvert, in the summer the level drops by half, minimum flow provided almost all the time, in 2020 much weaker flow than so far in 2021
A3V41	R	70	Arboreal layer	Arable	Oozy	2	+		46°11′49.5″ N 24°35′17.9″ E	
A3V42	R	35	Arboreal layer	Arable and Pasture	Oozy	2	+	150	46°11′49.5″ N 24°35′18″ E	
A3V43	R	100	Arboreal layer	Arable and Pasture	Oozy	2	+	180	46°11′46.8″ N 24°35′15.6″ E	
A3V44	R	85	Arboreal layer	Arable and Pasture	Oozy	2	+	50	46°11′38.3″ N 24°35′09.4″ E	
A3V45	R	75	Arboreal layer	Arable and Pasture	Oozy	1.5		150	46°11′38.3″ N 24°35′10″ E	No human settlements, only three sheep farms
A3V46	R	60	Arboreal layer	Arable and Pasture	Oozy	2			46°11′34.0″ N 24°34′58.6″ E	Many twigs in the water
A3V47	R	70	Arboreal layer	Arable and Pasture	Oozy	2		100	46°11′29.8″ N 24°35′04.7″ E	Waste (plastic, cardboard, electro-household)
A3V48	R	45	Arboreal layer	Arable	Oozy	2		150	46°11′19.7″ N 24°35′02.1″ E	
A3V49	R	100	Arboreal layer	Arable	Oozy	2		150	46°11′14.8″ N 24°35′04.7″ E	Waste (plastic)
A3V50	R	100	Arboreal layer	Arable	Oozy	2		100	46°11′14.8″ N 24°35′04.7″ E	
A3V51	R	180	Arboreal layer	Arable, orchard	Oozy	3		150	46°11′14.8″ N 24°35′04.7″ E	
A3V52	R	175	Arboreal layer	Arable	Oozy	2			46°11′14.0″ N 24°35′08.4″ E	

Table A3. Cont.

Station Code	R-Refuge/M- Downstream Refuge Sector	Refuge Depth (cm)	Banks Description	Land Use	Substrate	Banks Height (m)	Fish Presence	Minor Riverbed Width (cm)	GPS Coordinates	Others
A3V53	R	150	Arboreal layer	Arable	Oozy	2		150	46°10′57.6″ N 24°35′09.5″ E	
A3V54	R	160	Arboreal layer	Arable	Oozy	2		200	46°10′57.2″ N 24°35′09.6″ E	Dam of twigs
A3V55	R	45	Arboreal layer	Arable	Oozy	2			46°10′58.9″ N 24°35′08.1″ E	
A3V56	R	45	Arboreal layer	Arable	Oozy	2			46°10′54.5″ N 24°35′07.2″ E	
A3V57	R	109	Arboreal layer	Arable	Oozy	1.5		170	46°10′45.1″ N 24°35′10.2″ E	Cattle farm
A3V58	R	57	Arboreal layer	Arable	Oozy	2		120	46°10′42.7″ N 24°35′07.7″ E	Waste, we are approaching human settlements
A3V59	R	110	Arboreal layer	Arable	Oozy	3		120	46°10′38.9″ N 24°35′07.4″ E	
A3V60	R	30	Arboreal layer	Arable, In locality	Oozy	2		110	46°10′35.1″ N 24°35′06.0″ E	
A3V61	R	115	Arboreal layer	Arable, In locality	Oozy	2		150	46°10′28.2″ N 24°35′06.7″ E	Behind the houses, gardens
A3V62	М	25	Arboreal layer	In locality	Oozy/ Gravel	1.5		160	46°10′23.1″ N 24°35′05.6″ E	
A3V63	M	5	Grassy layer	In locality	Oozy/ Gravel	0.5		100	46°10′11.9″ N 24°34′58.0″ E	
A3V64	R	25	Grassy layer	In locality	Oozy	1.8		150	46°10′09.2″ N 24°34′55.8″ E	
A3V65	R	40	Shrub layer	Arable	Oozy	1		100	46°10′09.2″ N 24°34′55.8″ E	
A3V66	R	27	Grassy layer	In locality	Oozy	1.5		150	46°09′59.7″ N 24°34′48.1″ E	

Table A3. Cont.

Station Code	R-Refuge/M- Downstream Refuge Sector	Refuge Depth (cm)	Banks Description	Land Use	Substrate	Banks Height (m)	Fish Presence	Minor Riverbed Width (cm)	GPS Coordinates	Others
A3V67	R	80	Grassy and arboreal layer	In locality	Oozy	2		150	46°10′00.4″ N 24°34′50.2″ E	
A3V68	R	40	Arboreal layer	Arable	Oozy	0.5		150	46°09′52.0″ N 24°34′44.1″ E	
A3V69	R	100	Arboreal layer	Arable	Oozy	1		120	46°09′52.0″ N 24°34′44.1″ E	
A3V70	R	130	Arboreal layer	Arable	Oozy	1		120	46°08′20.8″ N 24°33′02.6″ E	
A3V71	R	55	Arboreal layer	Arable	Oozy	3		120	46°09′39.0″ N 24°34′40.5″ E	
A3V72	R	110	Arboreal layer	Arable	Oozy	5		120	46°08′13.2″ N 24°32′53.4″ E	Fallen trees in the water
A3V73	R	100	Shrub and arboreal layer	Arable	Oozy	3		150	46°09′16.6″ N 24°34′16.8″ E	
A3V74	M	20	Arboreal layer	Arable	Oozy	4		110	46°08′15.2″ N 24°32′55.9″ E	
A3V75	R	100	Arboreal layer	Arable	Oozy	3		110	46°08′18.9″ N 24°32′57.7″ E	
A3V76	R	130	Arboreal layer	Arable	Oozy	2		150	46°08′15.1″ N 24°32′55.8″ E	
A3V77	R	65	Arboreal layer	Arable	Oozy	2		150	46°08′12.8″ N 24°32′52.7″ E	
A3V78	R	70	Arboreal layer	Arable	Oozy	2		120	46°09′08.4″ N 24°34′08.1″ E	
A3V79	M	25	Shrub and arboreal layer	Arable	Oozy	2		100	46°08′41.8″ N 24°33′26.1″ E	
A3V80	R	80	Shrub and arboreal layer	Pasture	Oozy	3		120	46°08′41.8″ N 24°33′26.1″ E	

Table A3. Cont.

Station Code	R-Refuge/M- Downstream Refuge Sector	Refuge Depth (cm)	Banks Description	Land Use	Substrate	Banks Height (m)	Fish Presence	Minor Riverbed Width (cm)	GPS Coordinates	Others
A3V81	R	85	Shrub and arboreal layer	Pasture	Oozy	2		150	46°08′14.6″ N 24°32′55.1″ E	
A3V82	М	60	Shrub and arboreal layer	Pasture	Oozy	2		120	46°08′25.3″ N 24°33′09.3″ E	
A3V83	R	70	Shrub and arboreal layer	Pasture	Oozy	2	+	120	46°08′18.1″ N 24°32′59.7″ E	
A3V84	R	95	Shrub and arboreal layer	Pasture	Oozy	3		100	46°08′16.5″ N 24°32′57.5″ E	
A3V85	R	50	Shrub and arboreal layer	Arable	Oozy	2		110	46°08′15.3″ N 24°32′56.0″ E	
A3V86	R	120	Shrub and arboreal layer	Arable	Oozy	2		120	46°08′34.9″ N 24°33′15.8″ E	Wood dam
A3V87	M	30	Shrub and arboreal layer	Arable	Oozy	3		50	46°08′26.0″ N 24°33′06.8″ E	Construction waste (rubble, brick, plastic and paper packaging)
A3V88	R	100	Shrub and arboreal layer	Arable	Oozy	3		120	46°08′16.3″ N 24°32′56.9″ E	
A3 A3V89	R	55	Shrub and arboreal layer	Arable	Oozy	2		120	46°08′09.4″ N 24°32′55.8″ E	
V90	R	60	Shrub and grassy layer	In locality	Oozy	2		120	46°08′01.3″ N 24°32′54.4″ E	Plastic waste
A3V91	R	40	Shrub and grassy layer	In locality	Oozy	2		100	46°07′53.7″ N 24°32′51.6″ E	Denuded banks
A3V92	М	25	Shrub and grassy layer	In locality	Oozy	2		100	46°07′56.0″ N 24°32′50.3″ E	L bank denuded
A3V93	M	25	Shrub and grassy layer	In locality	Oozy	2		100	46°07′50.6″ N 24°32′51.8″ E	Denuded banks, trees cut off from the shore, the banks have undergone works

Table A3. Cont.

Station Code	R-Refuge/M- Downstream Refuge Sector	Refuge Depth (cm)	Banks Description	Land Use	Substrate	Banks Height (m)	Fish Presence	Minor Riverbed Width (cm)	GPS Coordinates	Others
A3V94	R	45	Shrub and grassy layer	In locality	Oozy	1		50	46°07′44.1″ N 24°32′46.4″ E	
A3V95	М	30	Shrub and grassy layer	Arable	Oozy	3		50	46°07′20.3″ N 24°32′57.3″ E	
A3V96	R	45	Shrub and arboreal layer	Arable	Oozy	2		50	46°07′20.1″ N 24°32′57.4″ E	
A3V97	R	35	Shrub and arboreal layer	Arable	Oozy	2	+	50	46°07′20.1″ N 24°32′57.4″ E	Plastic waste
A3V98	R	80	Shrub and arboreal layer	Pasture	Oozy	3		100	46°07′19.0″ N 24°32′58.8″ E	Plastic waste
A3V99	R	80	Shrub and arboreal layer	Pasture	Oozy	1		70	46°07′19.0″ N 24°32′58.8″ E	Cutting trees on the shore, in summer almost dry sector (shepherd)
A3V100	М	10	Grassy layer	Pasture	Oozy	0.5		40	46°06′57.4″ N 24°32′58.5″ E	
A3V101	М	5	Grassy layer and shrub	Pasture	Oozy	3		40	46°06′47.0″ N 24°33′29.9″ E	
A3V102	M	5	Shrub and arboreal layer	Pasture	Oozy	4		30	46°06′35.4″ N 24°33′21.0″ E	We approach the spring, the river branches into several streams, low flow, wetland
A3V103	M	5	Shrub and arboreal layer	Pasture	Oozy	1		20	46°06′23.9″ N 24°33′37.6″ E	Near the spring, unidentified refuges, plastic waste, forest road

 Table A4. Laslea River Habitat Characteristics.

Station Code	R-Refuge/M- Downstream Refuge Sector	Refuge Depth (cm)	Banks Description	Land Use	Substrate	Banks Height (m)	Fish Presence	Minor Riverbed Width (cm)	GPS Coordinates	Others
A4L0	R	60	Arboreal layer	Pasture and arable	Oozy	5	+	200	46°13′53.1″ N 24°40′29.8″ E	Confluence of Laslea with Tarnava Mare
A4L1	R	45	Arboreal layer	Pasture and arable	Oozy	5		200	46°13′53.2″ N 24°40′29.5″ E	
A4L2	R	45	Arboreal layer	Pasture and arable	Oozy	5		200	46°13′53.2″ N 24°40′29.5″ E	Significant ripisilva vegetation, meadow, hard to reach
A4L3	R	35	Arboreal layer	Pasture and arable	Oozy	3		200	46°13′39.4″ N 24°40′24.3″ E	
A4L4	R	30	Concreted banks	Arable	Oozy	4			46°13′22.7″ N 24°40′13.3″ E	Concreted banks
A4L5	M	10	Concreted banks	Arable	Concreted	4		500	46°13′23.2″ N 24°40′13.4″ E	Banks and bed concreted on a portion of 100 m
A4L6	R	35	Shrub and grassy layer	Arable	Oozy	2			46°13′16.6″ N 24°40′14.9″ E	
A4L7	R	120	Arboreal layer	Arable	Oozy	2		150	46°13′15.3″ N 24°40′15.9″ E	Dam of twigs, plastic waste, rubble, and packaging waste constructions
A4L8	M	25	Shrub and grassy layer	Arable	Oozy	2		150	46°13′15.3″ N 24°40′15.9″ E	Concrete banks on a portion of 10 m
A4L9	R	100	Arboreal layer	Arable	Oozy	2		150	46°13′11.5″ N 24°40′12.2″ E	Meander, plastic waste
A4L10	R	35	Arboreal layer	Pasture	Oozy	1.5		100	46°13′04.1″ N 24°40′07.2″ E	Rubber, plastic waste
A4L11	R	40	Arboreal layer	Pasture	Oozy	1.5		70	46°12′59.7″ N 24°40′05.7″ E	Angus cows farm, denuded banks, bathing cows
A4L12	R	45	Shrub layer	Pasture	Oozy	1		70	46°12′53.2″ N 24°40′03.3″ E	Plastic waste, polystyrene

Table A4. Cont.

Station Code	R-Refuge/M- Downstream Refuge Sector	Refuge Depth (cm)	Banks Description	Land Use	Substrate	Banks Height (m)	Fish Presence	Minor Riverbed Width (cm)	GPS Coordinates	Others
A4L13	R	45	Shrub layer	Pasture	Oozy	1		70	46°12′44.4″ N 24°39′57.3″ E	Angus cows farm, denuded banks, bathing cows, passers-by
A4L14	R	35	Grassy layer	In locality	Oozy	2		50	46°12′25.6″ N 24°39′26.4″ E	
A4L15	M	25	Grassy layer	In locality	Oozy	2		60	46°12′25.5″ N 24°39′26.5″ E	
A4L16	R	35	Arboreal layer	In locality	Oozy	2		50	46°12′06.6″ N 24°39′16.9″ E	
A4L17	R	30	Shrub layer	Arable	Oozy	2		70	46°11′59.2″ N 24°39′14.4″ E	At the exit of Laslea, branches and grasses fallen into the water
A4L18	R	50	Arboreal layer	Arable	Oozy	2		60	46°11′56.3″ N 24°39′01.7″ E	Meandering, branches, and grasses fallen into the water
A4L19	R	35	Arboreal layer	Arable	Oozy	2		70	46°11′46.1″ N 24°38′47.5″ E	Plastic waste, polystyrene, nettles
A4L20	R	40	Arboreal layer	Arable	Oozy	3		60	46°11′46.1″ N 24°38′47.5″ E	Sheep farm, riverbed closed with electric fence on a portion of 500 m
A4L21	R	50	Arboreal layer	Arable	Oozy	3		60	46°11′30.5″ N 24°38′33.3″ E	Waste plastics, meanders
A4L22	R	35	Arboreal layer	Arable	Oozy	3		60	46°11′29.1″ N 24°38′30.7″ E	Twigs fallen into the water
A4L23	R	35	Arboreal layer	Arable and Pasture	Oozy	3		60	46°11′28.8″ N 24°38′24.1″ E	Meandering
A4L24	R	55	Arboreal layer	Arable	Oozy	2		60	46°10′47.0″ N 24°37′41.9″ E	
A4L25	R	55	Arboreal layer	Arable	Oozy	1		150	46°10′45.9″ N 24°37′38.9″ E	Sheep farm, low flow, branches fallen into the water

Table A4. Cont.

Station Code	R-Refuge/M- Downstream Refuge Sector	Refuge Depth (cm)	Banks Description	Land Use	Substrate	Banks Height (m)	Fish Presence	Minor Riverbed Width (cm)	GPS Coordinates	Others
A4L26	R	30	Arboreal layer	Arable	Oozy	1		50	46°10′35.5″ N 24°37′20.7″ E	
A4L27	R	45	Arboreal layer	Arable	Oozy	1		50	46°10′26.4″ N 24°37′04.7″ E	
A4L28	R	60	Shrub layer	Pasture	Oozy	1		60	46°10′17.2″ N 24°36′54.1″ E	
A4L29	M	25	Arboreal layer	Arable	Oozy	2		60	46°10′17.3″ N 24°36′54.4″ E	Waste from plastic, rubble, wood, textiles
A4L30	M	25	Arboreal layer	Arable	Oozy	3		60	46°09′51.9″ N 24°36′37.8″ E	Entrance to Roandola, hard to reach, a lot of vegetation, mostly nettles, large quantities of plastic waste, polystyrene, textiles, furniture, electronic, manure storage, animal manure
A4L31	R	45	Shrub layer	Arable	Oozy	4		60	46°09′52.9″ N 24°36′51.8″ E	Household waste
A4L32	R	60	Arboreal layer	Arable and Pasture	Oozy	4		60	46°09′44.1″ N 24°36′19.1″ E	Meandering, household waste, many nettles, lush vegetation
A4L33	M	25	Arboreal layer	Arable and Pasture	Oozy	0.5		100	46°09′12.1″ N 24°35′59.4″ E	Meander, passing animals, sheep farm, municipal waste
A4L34	R	40	Shrub and arboreal layer	Arable and Pasture	Oozy	1		80	46°09′03.6″ N 24°35′55.0″ E	Lush vegetation, hard to reach, confluence with Malancrav
A4L35	R	100	Shrub and arboreal layer	Arable and Pasture	Oozy	3		70	46°08′53.6″ N 24°35′47.8″ E	Lush vegetation, hard to reach, gas pipe passes over the riverbed, municipal waste
A4L36	M	30	Arboreal layer	Arable and Pasture	Oozy	3		70	46°08′53.6″ N 24°35′48.1″ E	Lush vegetation
A4L37	R	35	Grassy and shrub layer	Arable and Pasture	Oozy	3		60	46°08′33.3″ N 24°35′48.0″ E	The left bank is close to the hill, the coast, the steep bank, the rush, and the floodplain

Table A4. Cont.

Station Code	R-Refuge/M- Downstream Refuge Sector	Refuge Depth (cm)	Banks Description	Land Use	Substrate	Banks Height (m)	Fish Presence	Minor Riverbed Width (cm)	GPS Coordinates	Others
A4L38	R	60	Grassy and shrub layer	Arable and Pasture	Oozy	2	+	60	46°08′04.4″ N 24°35′50.0″ E	Lush vegetation, floodplain
A4L39	М	25	Arboreal layer	Arable and Pasture	Oozy	2		70	46°07′37.4″ N 24°35′53.0″ E	
A4L40	M	25	Arboreal layer	Arable and Pasture	Oozy	3		70	46°07′37.4″ N 24°35′53.0″ E	Lush vegetation, nettles
A4L41	R	30	Arboreal layer	In locality	Oozy	1		70	46°06′54.8″ N 24°36′01.1″ E	
A4L42	М	20	Shrub layer	In locality	Oozy	2		70	46°06′33.4″ N 24°36′22.6″ E	Plastic waste, branches fallen into the water
A4L43	R	40	Grassy and shrub layer	In locality and Arable	Oozy	1		70	46°06′18.2″ N 24°36′22.6″ E	Reservoir
A4L44	M	20	Shrub layer	Arable	Oozy	1		60	46°06′07.1″ N 24°36′27.9″ E	200 m upstream of the lake, forest road, rush, wetland
A4L45	M	20	Shrub layer	Arable	Oozy	1		60	46°05′56.8″ N 24°36′32.4″ E	Rush, wetland
A4L46	M	25	Shrub layer	Arable and Pasture	Oozy	1		50	46°05′54.1″ N 24°36′32.5″ E	Cow farm
A4L47	M	25	Shrub layer	Arable and Pasture	Oozy	1		50	46°05′51.1″ N 24°36′33.6″ E	Rush, wetland
A4L48	R	20		Arable and Pasture	Oozy	1		50	46°05′46.5″ N 24°36′34.1″ E	
A4L49	R	20	Grassy and shrub layer	Arable and Pasture	Oozy	1		50	46°05′40.8″ N 24°36′34.3″ E	
A4L50	R	15	Shrub and arboreal layer	Arable and Pasture	Oozy	1		30	46°05′39.7″ N 24°36′35.9″ E	Close to the spring
A4L51	R	10	Shrub layer and arboreal	Pasture	Oozy	1		20	46°05′35.4″ N 24°36′36.3″ E	Nearby spring

Table A5. Mălâncrav River Habitat Characteristics.

Station Code	R-Refuge/M- Downstream Refuge Sector	Refuge Depth (cm)	Banks Description	Land Use	Substrate	Banks Height (m)	Fish Presence	Minor Riverbed Width (cm)	GPS Coordinates	Others
A5M0	R	40	Arboreal layer	Arable and pasture	Oozy	2		80	46°11′23.4″ N 24°38′20.6″ E	
A5M1	R	50	Arboreal layer	Arable and pasture	Oozy	2		80	46°10′57.3″ N 24°38′30.8″ E	
A5M2	R	40	Arboreal layer	Arable and pasture	Oozy	2		80	46°10′16.4″ N 24°38′40.7″ E	Bridge, lush vegetation, ripisilva
A5M3	R	90	Arboreal layer	Arable and pasture	Oozy	2		60	46°10′07.1″ N 24°38′39.0″ E	
A5M4	R	30	Arboreal layer	Arable and pasture	Oozy	5		200	46°09′50.9″ N 24°38′36.2″ E	Ripisilva 50 m high
A5M5	R	110	Arboreal layer	Arable and pasture	Oozy	5		250	6°09′09.7″ N 24°38′27.0″ E	Cow farm, plastic waste
A5M6	M	20	Arboreal layer	Arable and pasture	Oozy	4		250	46°08′57.3″ N 24°38′32.0″ E	Bank close to the hill, steep, logging, plastic waste
A5M7	R	50	Arboreal layer	Arable	Oozy	2		70	46°08′20.9″ N 24°38′19.7″ E	Lush vegetation, floodplain
A5M8	R	60	Arboreal layer	Arable	Oozy	4		70	46°08′20.7″ N 24°38′19.7″ E	Bank close to the hill, steep, logging, plastic waste
A5M9	R	110	Arboreal layer	Arable	Oozy	4		150	46°07′53.3″ N 24°38′22.9″ E	Meandering, lush vegetation, floodplain
A5M10	R	80	Arboreal layer	Arable	Rocky	3		100	46°07′33.5″ N 24°38′40.6″ E	Pass, construction waste
A5M11	R	75	Arboreal layer	Arable	Oozy	0.5		100	46°07′33.5″ N 24°38′40.6″ E	
A5M12	M	40	Shrub layer	Arable	Oozy	2		80	46°07′06.0″ N 24°38′54.4″ E	
A5M13	M	35	Shrub layer	Arable	Oozy	2		70	46°06′23.9″ N 24°39′02.0″ E	Municipal waste

Table A5. Cont.

Station Code	R-Refuge/M- Downstream Refuge Sector	Refuge Depth (cm)	Banks Description	Land Use	Substrate	Banks Height (m)	Fish Presence	Minor Riverbed Width (cm)	GPS Coordinates	Others
A5M14	R	75	Arboreal layer	Arable	Oozy	0.5		100	46°05′53.3″ N 24°39′25.2″ E	Entrance to Malancrav village, foam water, smell of detergents, sheep farm
A5M15	M	25	Shrub layer	In locality	Oozy	2		80	46°05′49.0″ N 24°39′34.7″ E	
A5M16	M	20	Shrub layer	In locality	Oozy	2		80	46°05′41.9″ N 24°39′50.7″ E	
A5M17	M	25	Shrub layer	In locality	Oozy	2		70	46°05′41.4″ N 24°40′06.3″ E	Municipal waste
A5M18	R	110	Shrub layer	Arable and pasture	Oozy	2		70	46°05′42.0″ N 24°40′27.6″ E	At the exit of Malancrav, the pig farm, Roma community, large quantities of waste, meandered
A5M19	R	40	Shrub layer	Arable and pasture	Oozy	1.5		60	46°05′43.8″ N 24°40′40.0″ E	Sheep farm
A5M20	R	30	Shrub layer	Arable and pasture	Oozy	1		60	46°05′42.7″ N 24°40′53.1″ E	
A5M21	M	20	Shrub layer	Arable and pasture	Oozy	1		40	46°05′40.6″ N 24°40′59.0″ E	
A5M22	M	20	Shrub layer	Arable and pasture	Oozy	1		30	46°05′36.8″ N 24°41′08.1″ E	Nearby spring

Table A6. Floreşti/Felţa River Habitat Characteristics.

Station Code	R-Refuge/M- Downstream Refuge Sector	Refuge Depth (cm)	Banks Description	Land Use	Substrate	Banks Height (m)	Fish Presence	Minor Riverbed Width (cm)	GPS Coordinates	Others
A6F0	R	60	Shrub layer	Pasture	Oozy	3		100	46°12′03.9″ N 24°39′16.1″ E	
A6F1	R	60	Shrub layer	Pasture	Oozy	5		100	46°12′02.5″ N 24°39′20.3″ E	Municipal waste, at the exit of Laslea
A6F2	R	60	Arboreal layer	Pasture	Oozy	5		100	46°11′58.1″ N 24°39′23.2″ E	
A6F3	R	95	Arboreal layer	Pasture	Oozy	0.5		70	46°11′42.9″ N 24°39′31.7″ E	Cow farm, hop plantation
A6F4	R	40	Arboreal layer	Pasture	Oozy	1		70	46°11′28.5″ N 24°39′39.6″ E	
A6F5	R	100	Shrub layer and arboreal	Arable	Oozy	1		70	46°11′03.9″ N 24°39′43.3″ E	Municipal waste, hop plantation, lush vegetation, burdock
A6F6	R	45	Shrub layer and arboreal	Arable	Oozy	1		70	46°10′41.1″ N 24°39′55.8″ E	
A6F7	R	100	Arboreal layer	Arable	Oozy	0.5		100	46°10′23.7″ N 24°40′04.4″ E	Meandering, lush vegetation
A6F8	R	35	Arboreal layer	Arable	Oozy	0.5		80	46°10′22.7″ N 24°40′03.7″ E	
A6F9	R	30	Arboreal layer	Arable	Oozy	0.5		80	46°10′05.7″ N 24°40′02.7″ E	
A6F10	R	45	Arboreal layer	Arable	Oozy	0.5		60	46°10′03.0″ N 24°40′00.4″ E	100 m upstream chalet, bed closed with electric wire
A6F11	M	25	Arboreal layer	Arable and Pasture	Oozy	0.5		70	46°09′52.6″ N 24°39′53.7″ E	Plastic waste, twigs in the riverbed, cattle
A6F12	R	60	Arboreal layer	Arable and Pasture	Oozy	0.5		70	46°09′52.6″ N 24°39′53.7″ E	
A6F13	R	30	Arboreal layer	Arable and Pasture	Oozy	0.5		70	46°09′40.8″ N 24°39′45.5″ E	Meandering

Table A6. Cont.

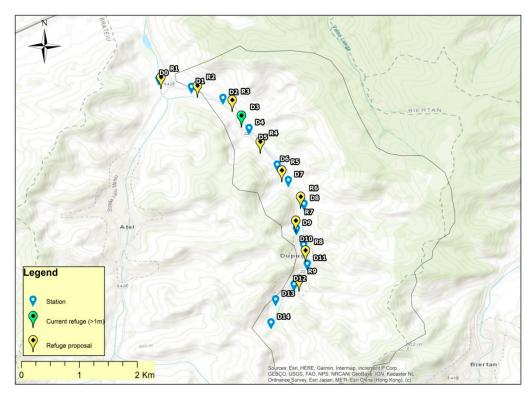
Station Code	R-Refuge/M- Downstream Refuge Sector	Refuge Depth (cm)	Banks Description	Land Use	Substrate	Banks Height (m)	Fish Presence	Minor Riverbed Width (cm)	GPS Coordinates	Others
A6F14	M	25	Arboreal layer	Arable and Pasture	Oozy	0.5		70	46°09′27.1″ N 24°39′37.8″ E	
A6F15	M	20	Arboreal layer	Pasture	Oozy	3		60	46°09′19.5″ N 24°39′36.8″ E	Farm cattle, twigs in the riverbed, passing cows
A6F16	R	60	Arboreal layer	Pasture	Oozy	0.5		60	46°09′01.3″ N 24°39′31.1″ E	
A6F17	R	25	Arboreal layer	Pasture	Oozy	1.5		80	46°08′47.4″ N 24°39′30.6″ E	Lush vegetation
A6F18	M	25	Arboreal layer	In locality	Oozy				46°08′36.0″ N 24°39′36.2″ E	
A6F19	M	25	Arboreal layer	In locality	Oozy	1		50	46°08′23.9″ N 24°39′35.3″ E	Cemetery
A6F20	R	65	Shrub layer	In locality	Oozy	0.5		50	46°08′21.7″ N 24°39′38.0″ E	
A6F21	R	40	Shrub layer	Arable	Clayey	0.5		70	46°08′18.6″ N 24°39′41.0″ E	At the exit of the village, construction waste, branches in the riverbed
A6F22	R	45	Arboreal layer	Arable and Pasture	Oozy	0.5		60	46°08′15.9″ N 24°39′43.7″ E	Cattle farm
A6F23	M	20	Arboreal layer	Pasture	Oozy	2		50	46°08′15.8″ N 24°39′43.9″ E	Step from twigs and trunk, meander, farm cows
A6F24	M	15	Arboreal layer	Pasture	Oozy	4		60	46°08′06.0″ N 24°39′50.0″ E	
A6F25	M	15	Shrub and arboreal layer	Pasture	Oozy	5		50	46°08′00.8″ N 24°39′51.0″ E	Steep banks, lush vegetation
A6F26	M	15	Shrub layer	Pasture	Oozy	4		35	46°07′55.2″ N 24°39′49.9″ E	

Table A6. Cont.

Station Code	R-Refuge/M- Downstream Refuge Sector	Refuge Depth (cm)	Banks Description	Land Use	Substrate	Banks Height (m)	Fish Presence	Minor Riverbed Width (cm)	GPS Coordinates	Others
A6F27	M	15	Shrub and arboreal layer	Pasture	Rocky	4		35	46°07′50.5″ N 24°39′50.1″ E	Plastic waste
A6F27	M	15	Arboreal layer	Forest	Rocky	6		20	46°07′46.6″ N 24°39′49.8″ E	Logging
A6F28	M	15	Arboreal layer	Forest	Rocky	5		25	46°07′41.6″ N 24°39′51.8″ E	Logging
A6F29	M	15	Arboreal layer	Pasture	Oozy	3		25	46°07′35.1″ N 24°39′52.2″ E	
A6F30	M	20	Arboreal layer	Pasture	Oozy	3		25	46°07′31.8″ N 24°39′52.4″ E	
A6F31	M	15	Arboreal layer	Pasture	Oozy	2		20	46°07′26.4″ N 24°39′52.9″ E	Cattle farm
A6F32	M	15	Arboreal layer	Pasture	Oozy	2		15	46°07′20.2″ N 24°39′53.4″ E	Nearby spring

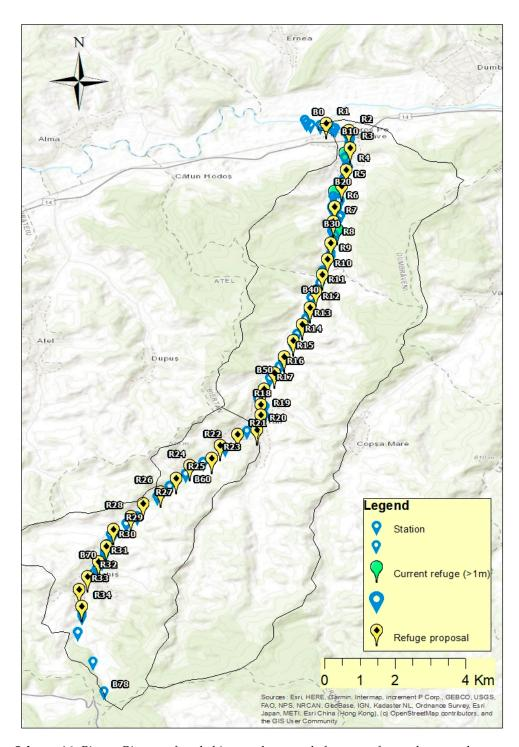
Atmosphere **2021**, 12, 1209 45 of 56

Appendix B



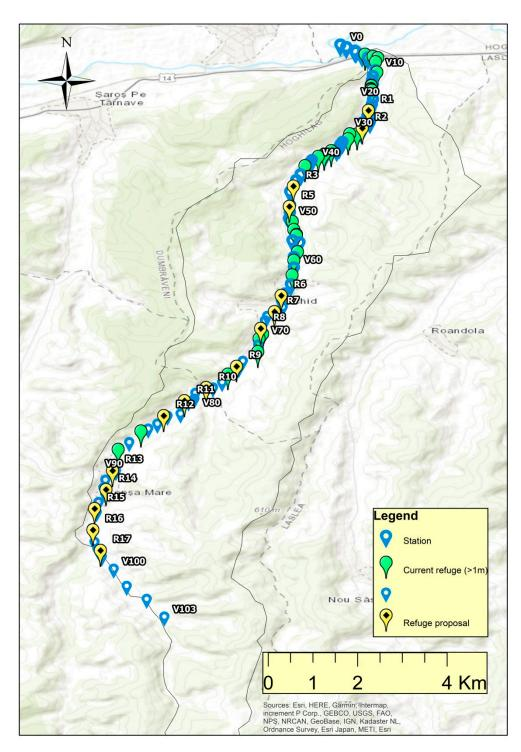
Scheme A1. Dupuş River—present refuge habitats and proposals for new refuge to be created.

Atmosphere **2021**, 12, 1209 46 of 56



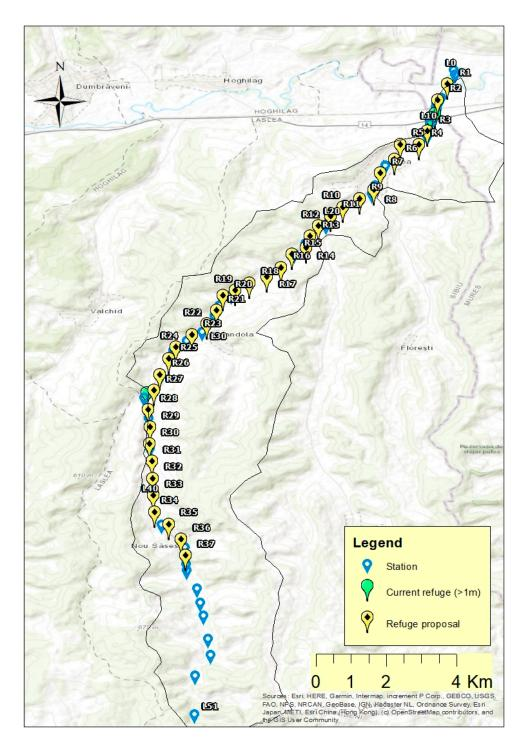
Scheme A2. Biertan River—refuge habitats and proposals for new refuge to be created.

Atmosphere **2021**, 12, 1209 47 of 56



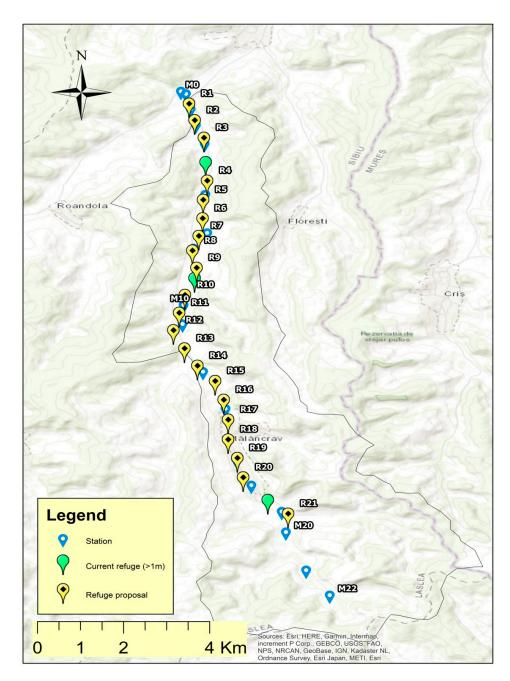
Scheme A3. Valchid River—refuge habitats and proposals for new refuge to be created.

Atmosphere **2021**, 12, 1209 48 of 56



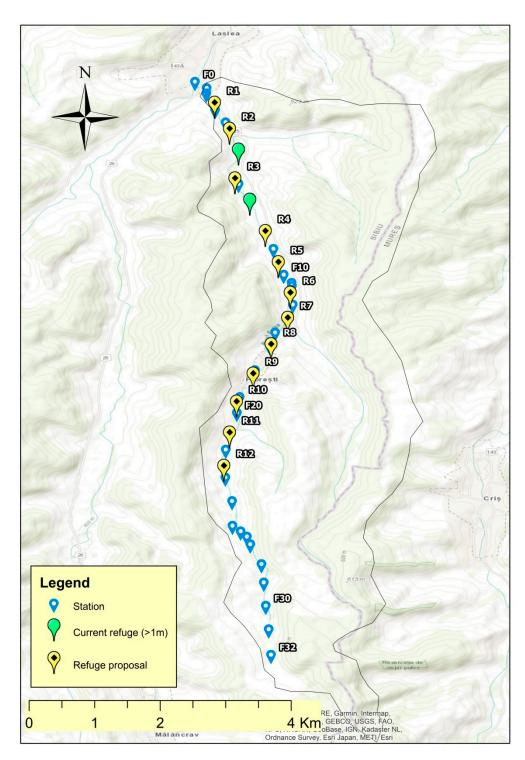
Scheme A4. Laslea River—refuge habitats and proposals for new refuge to be created.

Atmosphere **2021**, *12*, *1209* 49 of 56



Scheme A5. Mălâncrav River—present refuge habitats and proposals for new refuge to be created.

Atmosphere **2021**, 12, 1209 50 of 56



Scheme A6. Felţa River—refuge habitats and proposals for new refuge to be created.

References

- 1. Maruyama, S.; Ikoma, M.; Genda, H.; Hirose, K.; Yokohama, T.; Santosh, M. The naked planet earth: Most essential pre-requisite for the origin and evolution of life. *Geosci. Front.* **2013**, *4*, 141–165. [CrossRef]
- 2. Goncharuk, W.; Goncharuk, V.V. Water is everywhere. It holds everything a key to understanding the universe. D. I. Mendeleev's law is the prototype of the universe constitution. *J. Water Chem. Technol.* **2019**, *41*, 341–346. [CrossRef]
- 3. May, R.M. Biological diversity: Differences between land and sea. Phil. Trans. R. Soc. Lond. 1994, 343, 105–111.
- 4. Benton, M.J. Biodiversity on land and in the sea. Geol. J. 2001, 36, 211–230. [CrossRef]
- 5. Sandu, C.; Bloesch, J.; Coman, A. Water pollution in the Mureş Catchment and its impact on the aquatic communities (Romania). *Transylv. Rev. Syst. Ecol. Res.* **2008**, *6*, 97–108.

Atmosphere **2021**, 12, 1209 51 of 56

6. Mora, C.; Tittensor, D.P.; Adl, S.; Simpson, A.G.B.; Worm, B. How many species are there on Earth and in the ocean? *PLoS Biol.* **2011**, *9*, 1001127. [CrossRef] [PubMed]

- 7. Richard, K.; Geerat, G.; Vermeij, J.; Wainwright, P.C. Biodiversity in water and on land. Curr. Biol. 2012, 22, R900–R903.
- 8. Barinova, S.S. Empirical model of the functioning of aquatic ecosystems. Int. J. Oceanogr. Aquac. 2017, 1, 1–9. [CrossRef]
- 9. Barinova, S. On the classification of water quality from an ecological point of view. *Int. J. Environ. Sci. Nat. Resour.* **2017**, *2*, 1–8. [CrossRef]
- 10. Sender, J.; Maślanko, W.; Różańska-Boczula, M.; Cianfaglione, K. A new multi-criteria method for the ecological assessment of lakes: A case study from the transboundary biosphere reserve 'West Polesie' (Poland). J. Limnol. 2017, 76. [CrossRef]
- 11. Cianfaglione, K. Plant landscape and models of french atlantic estuarine systems. Extended summary of the doctoral thesis. *Transylv. Rev. Syst. Ecol. Res.* **2021**, 23, 15–36.
- 12. Biggs, J.; von Fumetti, J.S.; Kelly-Quinn, M. The importance of small water bodies for biodiversity and ecosystem services: Implications for policy makers. *Hydrobiologia* **2017**, 793, 3–39. [CrossRef]
- 13. Pekárik, L.; Čejka, T.; Čiamporovà-Zatovičovà, Z.; Darolovà, A.; Illèsovà, D.; Illyová, M.; Pastuchovà, Z.; Gatial, E.; Čiampor, F. Multidisciplinary evaluation of the function and importance of the small water reservoirs: The biodiversity aspect. *Transylv. Rev. Syst. Ecol. Res.* **2009**, *8*, 105–112.
- 14. Agenția Europeană de Mediu (AEM). Available online: https://www.eea.europa.eu/ro/themes/climate/about-climate-change (accessed on 23 July 2021).
- 15. Treut, L.; Somerville, R.; Cubasch, U.; Ding, Y.; Mauritzen, C.; Mokssit, A.; Peterson, T.; Prather, M.; Qin, D.; Manning, M.; et al. Historical overview of climate change science. *Earth* **2007**, *43*, 93–127.
- 16. Heaviside, C. Understanding the impacts of climate change on health to better manage adaptation action. *Atmosphere* **2019**, 10, 119. [CrossRef]
- 17. Murray, V.; Waite, T.D. Climate change and human health—The links to the UN landmark agreement on disaster risk reduction. *Atmosphere* **2018**, *9*, 231. [CrossRef]
- 18. United Nations, Security Council. Available online: https://www.un.org/press/en/2021/sc14445.doc.htm (accessed on 23 July 2021).
- 19. The Intergovernmental Panel on Climate Change (IPCC-53 BIS). Available online: https://www.ipcc.ch/ (accessed on 23 July 2021).
- 20. Mann, M.E.; Bradley, R.S.; Hughes, M.K. Global-scale temperature patterns and climate forcing over the past six centuries. *Nature* **1998**, 392, 779–787. [CrossRef]
- 21. Krassilov, V.; Barinova, S. Sea level—Geomagnetic polarity correlation as consequence of rotation geodynamics. *Earth Sci.* **2013**, 2, 1–8. [CrossRef]
- 22. Bates, B.C.; Kundzewicz, Z.W.; Wu, S.; Palutikof, J.P. Climate change and water. In *Technical Paper of the Intergovernmental Panel on Climate Change*; IPCC Secretariat: Geneva, Switzerland, 2008.
- 23. United Nations Secretary-General Meetings Coverage and Press Releases. Available online: https://www.un.org/press/en/2021/sgsm20847.doc.htm (accessed on 28 August 2021).
- 24. Fenoglio, S.; Bo, T.; Cucco, M.; Mercalli, L.; Malacarne, G. Effects of global climate change on freshwater biota: A review with special emphasis on the Italian situation. *Ital. J. Zool.* **2010**, 77, 374–383. [CrossRef]
- 25. Svenning, J.C.; Kerr, J.; Rahbek, C. Predicting future shifts in species diversity. Ecography 2009, 32, 3–4. [CrossRef]
- 26. Kühn, I.; Sykes, M.T.; Berry, P.M.; Thuiller, W.; Piper, J.M.; Nigmann, U. MACIS: Minimization of and adaptation to climate change impacts on biodiversity. *GAIA—Ecol. Per. Sci. Soc.* **2009**, *17*, 393–395. [CrossRef]
- 27. Quero, J.C. Changes in the Euro-Atlantic fish species composition resulting from fishing and ocean warming. *Ital. J. Zool.* **1998**, 65, 493–499. [CrossRef]
- 28. Munday, P.L.; Jones, G.P.; Pratchett, M.S.; Williams, A.J. Climate change and the future for coral reef fishes. *Fish Fish.* **1998**, 9, 261–285. [CrossRef]
- 29. Gomi, T.; Nagasaka, M.; Fukuda, T.; Hagihara, H. Shifting of the life cycle and life-history traits of the fall webworm in relation to climate change. *Entomol. Exp. Appl.* **1998**, 125, 179–184. [CrossRef]
- 30. Balletto, E.; Barbero, F.; Casacci, L.P.; Cerrato, C.; Patricelli, D.; Bonelli, S. *L'Impatto dei Cambiamenti Climatici Sulle Farfalle Italiane*; XVIII Convegno Gruppo Per l'Ecologia di Base G. Gadio: Alessandria, Italy, 2008; pp. 9–11.
- 31. Pounds, J.A.; Fogden, P.L.; Campbell, J.H. Biological response to climate change on a tropical mountain. *Nature* **1999**, *398*, 611–615. [CrossRef]
- 32. Arthington, A.H.; Balcombe, S.R.; Wilson, G.A.; Thoms, M.C.; Marschall, J.C. Spatial and temporal variation in fish assemblage structure in isolated waterholes during the 2001 dry season of an arid-zone river, Cooper Creek, Australia. *Mar. Freshw. Res.* 2005, 56, 25–35. [CrossRef]
- 33. Zubcov, N.; Zubcov, E.; Schlenk, D. The dynamics of metals in fish from Nistru and Prut rivers (Moldova). *Transylv. Rev. Syst. Ecol. Res.* **2008**, *6*, 51–58.
- 34. Vassilev, M.; Botev, I. Assessment of the ecological status of some Bulgarian rivers from the Aegean Sea Basin based on both environmental and fish parameters. *Transylv. Rev. Syst. Ecol. Res.* **2008**, *6*, 71–80.
- 35. Momeu, L.; Battes, K.; Battes, K.; Stoica, I.; Avram, A.; Cîmpean, M.; Pricpe, F.; Ureche, D. Algae, macroinvertebrate and fish communities from the Arieş River catchment area (Transylvania, Romania). *Transylv. Rev. Syst. Ecol. Res.* **2009**, *7*, 149–180.

Atmosphere **2021**, 12, 1209 52 of 56

36. Trichokva, T.; Stefanov, T.; Vassilev, M.; Zivcov, M. Fish species diversity in the rivers of the north-west Bulgaria. *Transylv. Rev. Syst. Ecol. Res.* **2009**, *8*, 161–168.

- 37. Jeeva, V.; Kumar, S.; Verma, D.; Rumana, S. River fragmentation and connectivity problems in Gange River of upper Himalayas: The effect on the fish communities (India). *Transylv. Rev. Syst. Ecol. Res.* **2011**, *12*, 75–90.
- 38. Florea, L.; Strătilă, S.D.; Costache, M. The assessment of community interest fish species from protected area ROSCI0229. *Transylv. Rev. Syst. Ecol. Res.* **2014**, *16*, 73–96. [CrossRef]
- 39. Sosai, A.S. Illegal fishing in southern Mannar Island coastal area (Sri Lanka). Transylv. Rev. Syst. Ecol. Res. 2015, 17, 95–108.
- 40. Khoshnood, Z.; Khoshnood, R. Effect of industrial wastewater on fish in Karoon River. *Transylv. Rev. Syst. Ecol. Res.* **2015**, 17, 109–120. [CrossRef]
- 41. Rumana, H.S.; Jeeva, V.; Kumar, S. Impact of the low head dam/barrage on fisheries—A case study of Giri River of Yamuna Basin (India). *Transylv. Rev. Syst. Ecol. Res.* **2015**, *17*, 119–138. [CrossRef]
- 42. Del Monte-Luna, P.; Lluch-Belda, D.; Arreguín-Sánchez, F.; Lluch-Cota, S.; Villalobos-Ortiz, H. Approaching the potential of world marine fish. *Transylv. Rev. Syst. Ecol. Res.* **2015**, *18*, 45–56.
- 43. Taiwo, I.O.; Olopade, O.A.; Bamidele, N.A. Heavy metal concentration in eight fish species from Epe Lagoon (Nigeria). *Transylv. Rev. Syst. Ecol. Res.* **2019**, *21*, 69–82. [CrossRef]
- 44. Kar, D. Wetlands and their fish diversity in Assam (India). Transylv. Rev. Syst. Ecol. Res. 2019, 21, 47–94. [CrossRef]
- 45. Rios, J.M. Predation by nonnative Rainbow Trout, Oncorhynchus mykiss (Walbaum, 1792), on the native biota from freshwater environment of the Central Andes (Argentina). *Transylv. Rev. Syst. Ecol. Res.* **2019**, 23, 67–72.
- 46. Jenkins, M. Prospects for biodiversity. Science 2003, 302, 1175–1177. [CrossRef]
- 47. Antonescu, B. In Verbis, 11 August 2021. Available online: https://www.digi24.ro/stiri/actualitate/romania-in-raportul-cod-rosu-pentru-umanitate-expert-meteo-vom-avea-valuri-de-caldura-precipitatii-intense-si-seceta-1629497 (accessed on 28 August 2021).
- 48. Intergovernmental Panel on Climate Change (IPCC). Climate Change 2014, Synthesis Report. Available online: https://www.ipcc.ch/report/ar5/syr/ (accessed on 8 August 2021).
- 49. Lupo, A.R.; Kononova, N.K.; Semenova, I.G.; Lebedeva, M.G. A comparison of the characteristic drought during the late 20th and early 21st centuries over Eastern Europe, Western Russia and Central North America. *Atmosphere* **2021**, *12*, 1033. [CrossRef]
- 50. Kjellström, E.; Nikulin, G.; Hanson, U.; Strandberg, G.; Ullerstig, A. 21st century changes in the European climate: Uncertainties derived from an ensemble of regional climate model simulations. *Tellus A* **2010**, *63*, 24–40. [CrossRef]
- 51. Wong, W.K.; Beldring, S. Climate change effects on spatiotemporal patterns of hydroclimatological summer droughts in Norway. *J. Hydrometeorol.* **2011**, *12*, 1205–1220. [CrossRef]
- 52. Cianfaglione, K.; Chelli, S.; Campetella, G.; Wellstein, C.; Cerivellini, M.; Ballelli, S.; Lucarini, D.; Canullo, R.; Jentsch, A. European grasslands gradient and the resilience to extreme climate events: The SIGNAL project in Italy. In *Climate Gradients and Biodiversity in Mountains of Italy*; Pedrotti, F., Ed.; Springer: Berlin/Heidelberg, Germany, 2008; p. 175.
- 53. Brönnimann, S. Early twentieth-century warming. Nature 2009, 2, 735–736. [CrossRef]
- 54. Levitus, S.; Antonov, J.I.; Wang, J.; Delworth, T.L.; Dixon, K.W.; Broccoli, A.J. Anthropogenic warming of Earth's climate system. Science 2001, 292, 267–270. [CrossRef] [PubMed]
- 55. Lloyd-Hughes, B. The impracticality of a universal drought definition. Theor. Appl. Climatol. 2014, 117, 607–611. [CrossRef]
- 56. IPCC 2012. Summary for policymakers. In *Managing the Risks of Extreme Events and Disasters to Advance Climate Change Adaptation*; Field, C.B., Barros, V.R., Stocker, D., Qin, D.J., Dokken, K.L., Ebi, M.D., Mastrandrea, K.J., Mach, G.-K., Plattner, S.K., Allen, M.T., et al., Eds.; Cambridge University Press: Cambridge, UK; New York, NY, USA, 2012; pp. 3–21.
- 57. Stahle, D.W. Anthropogenic megadrought, human-driven climate warming worsens an otherwise moderate drought. *Science* **2020**, *368*, 238–239. [CrossRef]
- 58. Wilhite, D.A.; Pulwarty, R.S. (Eds.) Drought as hazard: Understanding the natural and social context. In *Drought and Water Crises*; CRC Press: Boca Raton, FL, USA, 2017.
- 59. Gerald, A.M.; Washington, W.M.; Arblaster, J.M.; Hu, A.; Teng, H.; Tebaldi, C.; Sanderson, B.N.; Lamarque, J.-F.; Conley, A.J.; Strand, W.G.; et al. Climate system response to external forcings and climate change projections in CCSM4. *J. Clim.* **2007**, 25, 3661–3683.
- 60. Bănăduc, D.; Joy, M.; Olosutean, H.; Afanasyev, S.; Curtean-Bănăduc, A. Natural and anthropogenic driving forces as key elements in the Lower Danube Basin-South-Eastern Carpathians-North-Western Black Sea coast area lakes, a broken stepping stones for fish in a climatic change scenario? *Environ. Sci. Eur.* **2020**, 32, 73. [CrossRef]
- 61. Singh, V.; Barinova, S. Cladocera from the sediment of high Arctic lake in Svalbard. Transylv. Rev. Syst. Ecol. Res. 2021, 23, 17–24.
- 62. Cianfaglione, K. On the potential of *Quercus pubescens* willd and other species of *Quercus* in the camerino syncline (central Italy). In *Warm-Temperate Deciduous Forests around the Northern Hemisphere*; Box, E., Fujiwara, K., Eds.; Springer: Cham, Switzerland, 2015.
- 63. Wellstein, C.; Cianfaglione, K. Impact of extreme drought and warming on survival and growth characteristics of different provenences of juvenile *Quercus pubescens* willd. *Folia Geobot.* **2014**, *49*, 31–47. [CrossRef]
- 64. Arthington, A. The challenge of providing environmental flow rules to sustain river ecosystems. *Ecol. Appl.* **2006**, *16*, 1311–1318. [CrossRef]
- 65. Bunn, S.E.; Arthington, A.H. Basic principles and ecological consequences of altered flow regimes for aquatic biodiversity. *Environ. Manag.* **2002**, *30*, 492–507. [CrossRef]

Atmosphere **2021**, 12, 1209 53 of 56

66. Kuriqi, A.; Pinheiro, A.N.; Sordo-Ward, A.; Garrote, L. Influence of hydrological based environmental flow methods on flow alteration and energy production in a run-of-river hydropower plant. *J. Clean. Prod.* **2019**, 232, 1028–1042. [CrossRef]

- 67. Kuriqi, A.; Pinheiro, A.N.; Sordo-Ward, A.; Bejarano, M.D.; Garrote, L. Ecological impacts of run-of-river hydropower plants—Current status and future prospects on the brink of energy transition. *Renew. Sustain. Energy Rev.* **2021**, 142, 110833. [CrossRef]
- 68. Popa, G.-O.; Curtean-Bănăduc, A.; Bănăduc, D.; Florescu, I.E.; Burcea, A.; Dudu, A.; Georgescu, S.E.; Costache, M. Molecular markers reveal reduced genetic diversity in Romanian populations of Brown Trout, *Salmo trutta* L., 1758 (Salmonidae). *Acta Zool. Bulg.* **2016**, *68*, 399–406.
- 69. Marić, S.; Stanković, D.; Wazenbök, J.; Šanda, R.; Erös, T.; Takács, A.; Specziár, A.; Sekulić, A.; Sekulić, N.; Bănăduc, D.; et al. Phylogeography and population genetics of the European mudminnow (*Umbra krameri*) with a time-calibrated phylogeny for the family Umbridae. *Hydrobiologia* **2017**, 792, 151–168. [CrossRef]
- 70. Curtean-Bănăduc, A.; Olosutean, H.; Bănăduc, D. Influence of environmental variables on the structure and diversity of ephemeropteran communities: A case study of the Timiş River, Romania. *Acta Zool. Bulg.* **2016**, *68*, 215–224.
- 71. Curtean-Bănăduc, A.; Didenko, A.; Guti, G.; Bănăduc, D. *Telestes souffia* (Risso, 1827) species conservation at the eastern limit of range—Vişeu River basin, Romania. *Appl. Ecol. Environ. Res.* **2018**, *16*, 291–303. [CrossRef]
- 72. Curtean-Bănăduc, A.; Marić, S.; Gabor, G.; Didenko, A.; Rey Planellas, S.; Bănăduc, D. *Hucho hucho* (Linnaeus, 1758): Last natural viable population in the Eastern Carpathians—Conservation elements. *Turk. J. Zool.* **2019**, 43, 215–223. [CrossRef]
- 73. Burcea, A.; Boeraş, I.; Mihuţ, C.-M.; Bănăduc, D.; Matei, C.; Curtean-Bănăduc, A. Adding the Mureş River Basin (Transylvania, Romania) to the list of hotspots with high contamination with pharmaceuticals. *Sustainability* **2020**, *12*, 10197. [CrossRef]
- 74. Curtean-Bănăduc, A.; Burcea, A.; Mihuţ, C.-M.; Berg, V.; Lyche, J.L.; Bănăduc, D. Bioaccumulation of persistent organic pollutants in the gonads of Barbus barbus (Linnaeus, 1758). *Ecotoxicol. Environ. Saf.* **2020**, 201, 10. [CrossRef]
- 75. Bănăduc, D.; Curtean-Bănăduc, A.; Cianfaglione, K.; Akeroyd, J.R.; Cioca, L.-I. Proposed environmental risk management elements in a Carpathian valley basin, within the Roşia Montană European historical mining area. *Int. J. Environ. Res. Public Health* **2021**, *18*, 4565. [CrossRef]
- 76. Bartholy, J.; Pongracz, R. Regional analysis of extreme temperature and precipitation indices for the Carpathian Basin from 1946 to 2001. *Glob. Planet. Chang.* **2007**, *57*, 83–95. [CrossRef]
- 77. Bartholy, J.; Pongracz, R.; Torma, C.; Pieczka, I.; Kards, I.; Hunyady, A. Analysis of regional climate change modeling experiments for the Carpathian Basin. *Int. J. Glob. Warm.* **2009**, *1*, 238–252. [CrossRef]
- 78. Krüzselyi, I.; Bartholy, J.; Horányi, A.; Piecza, I.; Pongrácz, R.; Szabó, P.; Szépszó, G.; Torma, C.S. The future climate characteristics of the Carpathian Basin based on a regional climate model mini-ensemble. *Adv. Sci. Contrib. Appl. Meteorol. Climatol.* **2011**, 29, 69–73. [CrossRef]
- 79. Bartholy, J.; Pongracz, R. Analysis of precipitation conditions for the Carpathian Basin based on extreme indices in the 20th century and climate simulations for 2050 and 2100. *Phys. Chem. Earth Parts A/B/C* **2010**, *35*, 43–52. [CrossRef]
- 80. Rakonczai, J. Effects and Consequences of Global Climate Change in the Carpathian Basin. In *Climate Change—Geophysical Foundations and Ecological Effects*; Intechopen: London, UK, 2011; pp. 297–321.
- 81. Mezösi, G.; Blanka, V.; Ladányi, Z.; Bata, T.; Udrea, P.; Frank, A.; Burghard, C. Expected mid- and long-term changes in drought hazard for the south-eastern Carpathian Basin. *Carpathian J. Earth Environ. Sci.* **2016**, *11*, 355–366.
- 82. Sábitz, J.; Pongrácz, R.; Bartholy, J. Estimated changes of drought tendency in the Carpathian Basin. *Hung. Geogr. Bull.* **2014**, *63*, 4. [CrossRef]
- 83. Spinoni, J.; Antofie, T.; Barbosa, P.; Bihari, Z.; Lakatos, M.; Szalai, S.; Szentimrey, T.; Vogt, J. An overview of drought events in the Carpathian Region in 1961–2010. *Adv. Sci. Res.* **2013**, *10*, 21–32. [CrossRef]
- 84. Antofie, T.; Naumann, G.; Spinoni, J.; Vogt, J. Estimating the water needed to end the drought or reduce the drought severity in the Carpathian region. *Hydrol. Earth Syst. Sci.* **2015**, *19*, 177–193. [CrossRef]
- 85. Gheorghe, C. Action Plan for Water Scarcity and Drought in Romania. Water Resources Management Directorate. Available online: https://www.icpdr.org/main/sites/default/files/08_CONSTANTIN_Climate_Change_Romania_Action_Plan.pdf (accessed on 8 August 2021).
- 86. Larned, S.T.; Datry, T.; Arscott, D.B.; Tockner, K. Emerging concepts in temporary-river ecology. *Freshw. Biol.* **2010**, *55*, 717–738. [CrossRef]
- 87. Krupa, E.G.; Barinova, S.S.; Romanova, S.M. Ecological mapping in assessing the impact of environmental factors on the aquatic ecosystem of the Arys River Basin, South Kazakhstan. *Diversity* **2019**, *11*, 239. [CrossRef]
- 88. Tsarenko, P.M.; Bilous, O.P.; Kryvosheia-Zakharova, O.M.; Lilitska, H.H.; Barinova, S. Diversity of algae and cyanobacteria and bioindication characteristics of the alpine lake nesamovyte (Eastern Carpathians, Ukraine) from 100 years ago to the present. *Diversity* **2021**, *13*, 256. [CrossRef]
- 89. Popa, G.-O.; Dudu, A.; Bănăduc, D.; Curtean-Bănăduc, A.; Burcea, A.; Ureche, D.; Nechifor, R.; Georgescu, S.E.; Costache, M. Genetic analysis of populations of brown trout (*Salmo trutta* L.) from the Romanian Carpathians. *Aquat. Living Resour.* **2019**, 32, 10. [CrossRef]
- 90. Curtean-Bănăduc, A.; Bănăduc, D. The Transylvanian Water Tower through history. Danub. News 2015, 17, 1-4.
- 91. Curtean-Bănăduc, A.; Burcea, A.; Mihuţ, C.-M.; Bănăduc, D. The benthic trophic corner stone compartment in POPs transfer from abiotic environment to higher trophic levels—Trichoptera and Ephemeroptera pre-alert indicator role. *Water* 2021, 13, 1778. [CrossRef]

Atmosphere **2021**, 12, 1209 54 of 56

92. Costea, G.; Push, M.T.; Bănăduc, D.; Cosmoiu, D.; Curtean-Bănăduc, A. A review of hydropower plants in Romania: Distribution, current knowledge, and their effects on fish in headwater streams. *Renew. Sustain. Energy Rev.* **2021**, *54*, 111003. [CrossRef]

- 93. Curtean-Bănăduc, A.; Bănăduc, D.; Bucşa, C. Watersheds Management (Transylvania/Romania): Implications, Risks, Solutions, Strategies to Enhance Environmental Security in Transition Countries, NATO Science for Peace and Security Series C-Environmental Security; Springer: Geneva, Switzerland, 2007; pp. 225–238. ISSN 1971-4668.
- 94. Mac, I. Subcarpații Transilvăneni Dintre Mureș și Olt; Academic Press: București, Romania, 1972; p. 156.
- 95. Oancea, D.; Velcea, V. *Geografia României, III, Carpații și Depresiunea Transilvaniei*; Academic Press: Bucharest, Romania, 1987; p. 647.
- 96. Posea, G.R. Geomorfologia României; Fund România de Mâine: Bucharest, Romania, 2002; p. 444.
- 97. Dobros, V. Aspects concerning the liquid flow in Târnava Mică River hydrographic basin (Transylvania, Romania). *Transylv. Rev. Syst. Ecol. Res.* **2005**, *2*, 1–4.
- 98. Dobros, V. Aspects concerning the superficial liquid flow in the Târnava Mare River middle hydrographic basin (Transylvania, Romania). *Transylv. Rev. Syst. Ecol. Res.* **2007**, *4*, 1–6.
- 99. Raport Annual 2016 Administrația Națională de Meteorologie, București, România; Meteo Romania: București, Romania, 2016; pp. 1–154.
- 100. Raport Annual 2017 Administrația Națională de Meteorologie, București, România; Meteo Romania: București, Romania, 2017; pp. 1–80.
- 101. Raport Annual 2018 Administrația Națională de Meteorologie, București, România; Meteo Romania: București, Romania, 2018; pp. 1–181.
- 102. Raport Annual 2019 Administrația Națională de Meteorologie, București, România; Meteo Romania: București, Romania, 2019; pp. 1–220.
- 103. Raport Annual 2020 Administrația Națională de Meteorologie, București, România; Meteo Romania: București, Romania, 2020; pp. 1–170.
- 104. Drăgulescu, C. The Hydrophilous and Hygrophilous Flora and Vegetation of Târnave rivers. *Transylv. Rev. Syst. Ecol. Res.* **2005**, 2, 13–30.
- 105. Mountford, O.J.; Akeroyd, J.R. A biodiversity assessment of the saxon villages region of Transylvania. *Transylv. Rev. Syst. Ecol. Res.* **2005**, *2*, 31–42.
- 106. Cupsa, D. Preliminary note on the aquatic Oligochaeta from the Târnave rivers. Transylv. Rev. Syst. Ecol. Res. 2005, 2, 43–50.
- 107. Sîrbu, I. The freshwater mollusks from the Târnava rivers basin (Romania). Transylv. Rev. Syst. Ecol. Res. 2005, 2, 51-61.
- 108. Curtean-Bănăduc, A. Study regarding Târnava Mare and Târnava Mică rivers (Transylvania, Romania) stonefly (Insecta. Plecoptera) larvae communities. *Transylv. Rev. Syst. Ecol. Res.* **2005**, *2*, 75–84.
- 109. Curtean-Bănăduc, A. Târnava Mare River (Romania) ecological assessment, based on the benthic macroinvertebrates communities. *Transylv. Rev. Syst. Ecol. Res.* **2005**, *2*, 109–122.
- 110. Robert, S.; Curtean-Bănăduc, A. Aspects concerning Târnava Mare and Târnava Mică rivers (Transylvania, Romania) caddis fly (Insecta. Trichoptera) larvae communities. *Transylv. Rev. Syst. Ecol. Res.* **2005**, *2*, 89–98.
- 111. Momeu, L.; Péterfi, L.Ş. The structure of Diatom communities inhabiting the Târnava Mică and Târnava Mare rivers. *Transylv. Rev. Syst. Ecol. Res.* **2005**, *2*, 5–12.
- 112. Bănăduc, D. Fish associations—Habitats quality relation in the Târnave rivers (Transylvania, Romania) ecological assessment. *Transylv. Rev. Syst. Ecol. Res.* **2005**, *2*, 137–144.
- 113. Curtean-Bănăduc, A.; Bănăduc, D. Benthic macro-invertebrate and fish communities of some southern Târnava Mare River tributaries (Transylvania, Romania). *Transylv. Rev. Syst. Ecol. Res.* **2007**, *4*, 135–148.
- 114. Tian, L.; Yuan, S.; Quiring, S.M. Evaluation of six indices for monitoring agricultural drought in the south-central United States. *Agric. For. Meteorol.* **2018**, 249, 107–119. [CrossRef]
- 115. Gray, C.; Mueller, V. Drought and population mobility in rural Ethiopia. World Dev. 2012, 40, 134–145. [CrossRef]
- 116. Grolle, J. Historical case studies of famines and migrations in the West African Sahel and their possible relevance now and in the future. *Popul. Environ.* **2015**, *37*, 181–206. [CrossRef]
- 117. Sweet, S.K.; Wolfe, D.W.; DeGaetano, A.; Benner, R. Anatomy of the 2016 drought in the Northeastern United States: Implications for agriculture and water resources in humid climates. *Agric. For. Meteorol.* **2017**, 247, 571–581. [CrossRef]
- 118. Schneider-Binder, E. The habitats along the upper danube in germany and changes to them induced by human impacts. In *Human Impact on Danube Watershed Biodiversity in the XXI Century. Geobotany Studies (Basics, Methods and Case Studies)*; Bănăduc, D., Curtean-Bănăduc, A., Pedrotti, F., Cianfaglione, K., Akeroyd, J., Eds.; Springer: Cham, Switzerland, 2020; pp. 27–48.
- 119. Cianfaglione, K.; Pedrotti, F. Italy in the Danube geography: Territory, landscape, environment, vegetation, fauna, culture, Human management and outlooks for the future. In *Human Impact on Danube Watershed Biodiversity in the XXI Century. Geobotany Studies* (*Basics, Methods and Case Studies*); Bănăduc, D., Curtean-Bănăduc, A., Pedrotti, F., Cianfaglione, K., Akeroyd, J., Eds.; Springer: Cham, Switzerland, 2020; pp. 87–118.
- 120. Adámek, Z.; Jurajdová, Z.; Janáč, M.; Zahrádková, S.; Němejcová, D.; Jurajda, P. The response of fish assemblages to human impacts along the lower stretch of the Rivers Morava and Dyje (Danube River Basin, Czech Republic). In *Human Impact on Danube Watershed Biodiversity in the XXI Century. Geobotany Studies (Basics, Methods and Case Studies)*; Bănăduc, D., Curtean-Bănăduc, A., Pedrotti, F., Cianfaglione, K., Akeroyd, J., Eds.; Springer: Cham, Switzerland, 2020; pp. 135–150.

Atmosphere **2021**, 12, 1209 55 of 56

121. Ćaleta, M.; Mustafić, P.; Zanella, D.; Buj, I.; Marčić, Z.; Mrakovčić, M. Human impact on the Dobra River (Croatia). In *Human Impact on Danube Watershed Biodiversity in the XXI Century. Geobotany Studies (Basics, Methods and Case Studies)*; Bănăduc, D., Curtean-Bănăduc, A., Pedrotti, F., Cianfaglione, K., Akeroyd, J., Eds.; Springer: Cham, Switzerland, 2020; pp. 151–168.

- 122. Dekić, R.; Ivanc, A.; Ćetković, D.; Lolić, A. Anthropogenic impact and environmental quality of different tributaries of the River Vrbas (Bosnia and Hertzegovina). In *Human Impact on Danube Watershed Biodiversity in the XXI Century. Geobotany Studies (Basics, Methods and Case Studies)*; Bănăduc, D., Curtean-Bănăduc, A., Pedrotti, F., Cianfaglione, K., Akeroyd, J., Eds.; Springer: Cham, Switzerland, 2020; pp. 169–214.
- 123. Guti, G. Assessment of long-term changes in the Szigetköz Floodplain of the Danube River. In *Human Impact on Danube Watershed Biodiversity in the XXI Century. Geobotany Studies* (*Basics, Methods and Case Studies*); Bănăduc, D., Curtean-Bănăduc, A., Pedrotti, F., Cianfaglione, K., Akeroyd, J., Eds.; Springer: Cham, Switzerland, 2020; pp. 215–240.
- 124. Đikanović, V.; Nikčević, M.; Mićković, B.; Hegediš, A.; Mrdak, D.; Pešić, V. Anthropogenic pressures on watercourses of the Danube River Basin in Montenegro. In *Human Impact on Danube Watershed Biodiversity in the XXI Century. Geobotany Studies* (*Basics, Methods and Case Studies*); Bănăduc, D., Curtean-Bănăduc, A., Pedrotti, F., Cianfaglione, K., Akeroyd, J., Eds.; Springer: Cham, Switzerland, 2020; pp. 241–256.
- 125. Lenhardt, M.; Snederevac-Lalić, M.; Hegediš, A.; Skorić, S.; Cvijanović, G.; Višnjić-Jeftić, Ž.; Djikanović, V.; Jovičić, K.; Jaćimović, M.; Jarić, I. Human impacts on fish fauna in the Danube River in Serbia: Current status and ecological implications. In *Human Impact on Danube Watershed Biodiversity in the XXI Century. Geobotany Studies (Basics, Methods and Case Studies)*; Bănăduc, D., Curtean-Bănăduc, A., Pedrotti, F., Cianfaglione, K., Akeroyd, J., Eds.; Springer: Cham, Switzerland, 2020; pp. 257–280.
- 126. Mišiková Elexová, E.; Makovinská, J. Assessment of the aquatic ecosystem in the slovak stretch of the Danube River. In *Human Impact on Danube Watershed Biodiversity in the XXI Century. Geobotany Studies* (*Basics, Methods and Case Studies*); Bănăduc, D., Curtean-Bănăduc, A., Pedrotti, F., Cianfaglione, K., Akeroyd, J., Eds.; Springer: Cham, Switzerland, 2020; pp. 281–300.
- 127. Maślanko, W.; Ferencz, B.; Dawidek, J. State and changes of natural environment in polish part of the Danube River Basin Poland. In *Human Impact on Danube Watershed Biodiversity in the XXI Century. Geobotany Studies (Basics, Methods and Case Studies)*; Bănăduc, D., Curtean-Bănăduc, A., Pedrotti, F., Cianfaglione, K., Akeroyd, J., Eds.; Springer: Cham, Switzerland, 2020; pp. 301–326.
- 128. Afanasyev, S.; Lyashenko, A.; Iarochevitch, A.; Lietytska, O.; Zorina-Sakharova, K.; Marushevska, O. Pressures and impacts on ecological status of Surface Water Bodies in Ukrainian part of the Danube River Basin. In *Human Impact on Danube Watershed Biodiversity in the XXI Century. Geobotany Studies* (*Basics, Methods and Case Studies*); Bănăduc, D., Curtean-Bănăduc, A., Pedrotti, F., Cianfaglione, K., Akeroyd, J., Eds.; Springer: Cham, Switzerland, 2020; pp. 327–359.
- 129. Bakiu, R. Drina River (Sava's Tributary of Danube River) and Human Impact in Albania. In *Human Impact on Danube Watershed Biodiversity in the XXI Century. Geobotany Studies (Basics, Methods and Case Studies)*; Bănăduc, D., Curtean-Bănăduc, A., Pedrotti, F., Cianfaglione, K., Akeroyd, J., Eds.; Springer: Cham, Switzerland, 2020; pp. 359–380.
- 130. Kostov, V.; Slavevska-Stamenkovic, V.; Ristovska, M.; Stojov, V.; Marić, S. Characteristics of the Danube Drainage area in the Republic of Macedonia. In *Human Impact on Danube Watershed Biodiversity in the XXI Century. Geobotany Studies (Basics, Methods and Case Studies)*; Bănăduc, D., Curtean-Bănăduc, A., Pedrotti, F., Cianfaglione, K., Akeroyd, J., Eds.; Springer: Cham, Switzerland, 2020; pp. 381–392.
- 131. Snigirova, A.; Bogatova, Y.; Barinova, S. Assessment of river-sea interaction in the Danube Nearshore Area (Ukraine) by Bioindicators and Statistical Mapping. *Land* **2021**, *10*, 310. [CrossRef]
- 132. Kenderov, L.; Trichkova, T. Long-term changes in the ecological conditions of the Iskar River (Danube River Basin, Bulgaria). In *Human Impact on Danube Watershed Biodiversity in the XXI Century. Geobotany Studies (Basics, Methods and Case Studies)*; Bănăduc, D., Curtean-Bănăduc, A., Pedrotti, F., Cianfaglione, K., Akeroyd, J., Eds.; Springer: Cham, Switzerland, 2020; pp. 393–424.
- 133. Curtean-Bănăduc, A.; Bănăduc, D. Human impact effects on Târnava Mare Basin aquatic biodiversity (Transylvania, Romania). In *Human Impact on Danube Watershed Biodiversity in the XXI Century. Geobotany Studies (Basics, Methods and Case Studies)*; Bănăduc, D., Curtean-Bănăduc, A., Pedrotti, F., Cianfaglione, K., Akeroyd, J., Eds.; Springer: Cham, Switzerland, 2020; pp. 425–437.
- 134. Bănărescu, P.M.; Bănăduc, D. Habitats Directive (92/43/EEC) fish species (Osteichthyes) on the Romanian territory. *Acta Ichtiologica Romanica* **2007**, *2*, 43–78.
- 135. McEwan, A.J.; Joy, M.K. Responses of three PIT-tagged native fish species to floods in a small, upland stream in New Zealand. *N. Z. J. Mar. Freshw. Res.* **2013**, 47, 225–234. [CrossRef]
- 136. Bănăduc, D.; Oprean, L.; Bogdan, A. Fish species of community interest management issues in Natura 2000 site Sighişoara-Târnava Mare (Transylvania, Romania). *Rev. Econ.* **2011**, *3*, 23–27.
- 137. Smederevac-Lalic, M.M.; Kalauzi, A.J.; Regner, S.B.; Lenhardt, M.B.; Naunovic, Z.Z.; Hegedis, A.W. Prediction of fish catch in the Danube River based on long-term variability environmental parameters and catch statistics. *Sci. Total. Environ.* **2009**, 609, 664–671. [CrossRef] [PubMed]
- 138. Romanenko, D.; Afanasyev, S.; Vasenko, A.G. Review and status of fisheries and aquaculture in the Dnipro region in relation to biodiversity conservation. *Water Qual. Res. J. Can.* **2005**, 40, 42–53.
- 139. Didenko, A.V. Gobiids of the Dneprodzerzhinsk Reservoir (Dnieper River, Ukraine): Distribution and habitat preferences. *Acta Ichthyologica Piscatoria* **2013**, 43, 257–266. [CrossRef]
- 140. Askeyev, A.; Askeyev, O.; Yanybaev, N.; Askeyev, I.; Monakhov, M.; Marić, S.; Hulsman, K. River fish assemblages along an elevation gradient in the eastern extremity of Europe. *Environ. Biol. Fishes* **2017**, *100*, 585–596. [CrossRef]

Atmosphere **2021**, 12, 1209 56 of 56

141. Grapci-Kotori, L.; Vavalidis, T.; Zogaris, D.; Šanda, R.; Vukic, J.; Geci, D.; Ibrahimi, H.; Bilalli, A.; Zogaris, S. Fish distribution patterns in the White Drin (Drini I Bardhë) river, Kosovo. *Knowl. Manag. Aquat. Ecosyst.* **2020**, *421*, 29. [CrossRef]

- 142. Nikolsky, G.V. Theory of fish population dynamics as the biological background for rational exploitation and management of fishery resources. *J. Appl. Ecol.* **1970**, *7*, 660–662.
- 143. Erdoğan, Z.; Torcu Koç, H.; Özdemir, F. Reproductive biolgy of the Tigris Scraper, Capoeta umbla (Heckel, 1843) population living in Solhan Creek of Murat River (Bingöl, Turkey). *Transylv. Rev. Syst. Ecol. Res.* **2021**, 23, 39–50.
- 144. Hodges, S.W.; Magoulick, D.D. Refuge habitats for fishes during seasonal drying in an intermittent stream: Movement, survival and abundance of three minnow species. *Aquat. Sci.* **2011**, *73*, 513–522. [CrossRef]
- 145. Oliva-Paterna, F.J.; Miñnano, P.A.; Torralva, M. Habitat quality affects the condition of *Barbus sclateri* in Mediterranean semi-arid streams. *Environ. Biol. Fishes* **2003**, *67*, 13–22. [CrossRef]
- 146. Seo-Yeon, P.; Chanyang, S.J.-H.L.; Jong-Suk, K. Ecological drought monitoring through fish habitat-based flow assessment in the Gam river basin of Korea. *Ecol. Indic.* **2020**, *109*, 105830.
- 147. Pulliam, H.R. On the relationship between niche and distribution. Ecol. Lett. 2000, 3, 349–361. [CrossRef]
- 148. Bain, M.B.; Haifeng, J. A habitat model for fish communities in large streams and small rivers. *Int. J. Ecol.* **2012**, 2012, 962071. [CrossRef]
- 149. Hirzel, A.H.; Le Lay, G. Habitat suitability modeling and niche theory. J. Appl. Ecol. 2008, 45, 1372–1381. [CrossRef]
- 150. Palmer, M.; Bernhardt, E.; Chornesky, E.; Collins, S.; Dobson, A.; Duke, C.; Gold, B.; Jacobson, R.; Kingsland, S.; Kranz, R.; et al. Ecology for a crowded planet. *Science* **2004**, *304*, 1251–1252. [CrossRef] [PubMed]
- 151. Costea, M. Characteristics of the relief from the Central-Eastern part of the Târnavelor Plateau, with reference to present modeling and the associate geomorphologic risk (Transylvania, Romania). *Transylv. Rev. Ecol. Res.* **2007**, *4*, 7–22.
- 152. Stăncioiu, P.T.; Lazăr, G.; Tudoran, G.M.; Candrea Bozga, Ş.B.; Predoiu, G.; Şofletea, N. *Habitate Forestiere de Interes Comunitar Incluse în Proiectul Life 05/NAT/RO/000176: Habitate Prioritare Alpine, Subalpine și Forestiere din România, Măsuri de Gospodărire;* Universității Transilvania din Braşov: Braşov, România, 2008; pp. 1–184. (In Romanian)
- 153. Bănăduc, D.; Voicu, R.; Curtean-Bănăduc, A. Sediments as factor in the fate of the threatened endemic fish species *Romanichthys valsanicola* Dumitrescu, Bănărescu and Stoica, (Vâlsan River basin, Danube Basin). *Transylv. Rev. Syst. Ecol. Res.* **2021**, 22, 15–30.
- 154. Kareiva, P.; Watts, S.; McDonald, R.; Boucher, T. Domesticated nature: Shaping landscapes and ecosystems for human welfare. *Science* **2007**, *316*, 1866–1869. [CrossRef] [PubMed]
- 155. Bond, N.R.; Lake, P.S. Ecological restoration and large-scale ecological disturbance: The effects of drought on the response by fish to a habitat restoration experiment, restoration ecology. *J. Soc. Ecol. Rest.* **2005**, *13*, 39–48. [CrossRef]
- 156. Magoulick, D.D.; Kobza, R.M. The role of refugia for fishes during drought: A review and synthesis. *Freshw. Biol.* **2003**, 48, 1186–1198. [CrossRef]
- 157. Magoulick, D.D.; Dekar, M.P.; Hodges, S.W.; Scott, M.K.; Rabalais, M.R.; Bare, C.M. Hydrologic variation influences stream fish assemblage dynamics through flow regime and drought. *Sci. Rep.* **2021**, *11*, 10704. [CrossRef] [PubMed]
- 158. Barbosa, F.; Găldean, N. Ecological taxonomy: A basic tool for biodiversity conservation. *Trends Ecol. Evol.* **1997**, 12, 359–360. [CrossRef]
- 159. Marshall, J.C.; Lobegeiger, J.S.; Starkey, A. Risks to fish populations in Dryland Rivers from the combined threats of drought and instream barriers. *Front. Environ. Sci.* **2021**, *9*, 325. [CrossRef]
- 160. Hopper, G.W.; Gido, B.; Pennock, C.A.; Hedden, S.C.; Frenette, B.D.; Barts, N.; Hedden, C.K.; Lindsey Bruckerhoff, A. Nowhere to swim: Interspecific responses of prairie stream fishes in isolated pools during severe drought. *Aquat. Sci.* **2020**, *82*, 42. [CrossRef]