



Article

Weeds in Non-Agricultural Areas: How to Evaluate the Impact? A Preliminary Case Study in Archaeological Sites

Mariano Fracchiolla ^{1,*}, Cesare Lasorella ¹, Eugenio Cazzato ¹ and Maurizio Vurro ²

- Department of Agricultural and Environmental Science, University of Bari, Via Orabona 4, 70126 Bari, Italy; cesare.lasorella@uniba.it (C.L.); eugenio.cazzato@uniba.it (E.C.)
- Institute of Sciences of Food Production (ISPA), National Research Council (CNR), Via Amendola 122/O, 70125 Bari, Italy; maurizio.vurro@ispa.cnr.it
- * Correspondence: mariano.fracchiolla@uniba.it

Abstract: The term "weeds" refers to "plants suitable for habitats modified by man and that interfere with human activities". It implies an anthropocentric rather than an ecological vision since the existence and the characteristic of the interference depends on men's purposes. In the archaeological sites, the most important damage is the functional one and it ranges from hazards for the structures to the interference that weed flora can exert on the technical management and fruition of the site. In this particular type of environment, the diverse methods available to quantify the magnitude of the infestation are not sufficient to describe the potential or actual hazard to which a given infested site is subjected. Therefore, it is necessary to consider a greater degree of detail (including morphological, ecological, and physiological properties of the weeds) and to keep them all in consideration. The aim of the present work was to try to identify and propose a method for the assessment of the hazards and thus the damages that a weed community can lead in sites of historical and archaeological interest. The procedure quantifies the degree of the infestation, in terms of occurring species, quantifies the related hazard based on some traits of the weed species, and calculates indexes capable of providing synthetic and comparable information on the hazard to which the site is exposed. The proposed method was applied and tested in some sites of archaeological interest in the Apulia Region, in southern Italy. Applied to the surveyed archaeological sites, the proposed Indexes revealed the presence of weed infestations variously assorted in terms of potential damage, generating different hazard scores. This confirms the importance of understanding the type of infestation and not only its extent. In this study, a procedure was provided that can support decision-makers. Although studied for archaeological sites, the same principles adopted in this procedure could be proposed for other non-agricultural areas.

Keywords: weed management; Hazard Index; Hazard Value; weed survey



Citation: Fracchiolla, M.; Lasorella, C.; Cazzato, E.; Vurro, M. Weeds in Non-Agricultural Areas: How to Evaluate the Impact? A Preliminary Case Study in Archaeological Sites. *Agronomy* **2022**, *12*, 1079. https://doi.org/10.3390/agronomy12051079

Academic Editor: Anestis Karkanis

Received: 28 March 2022 Accepted: 28 April 2022 Published: 29 April 2022

Publisher's Note: MDPI stays neutral with regard to jurisdictional claims in published maps and institutional affiliations.



Copyright: © 2022 by the authors. Licensee MDPI, Basel, Switzerland. This article is an open access article distributed under the terms and conditions of the Creative Commons Attribution (CC BY) license (https://creativecommons.org/licenses/by/4.0/).

1. Introduction

The term "weeds" refers to "plants suitable for habitats modified by man and that interfere with human activities" [1]. It implies an anthropocentric rather than an ecological vision [2], since the existence and the characteristic of the interference depend on men's purposes.

Interference leads to a hazard with associated damage, and it is rarely related to a single species or individual, but to a "weed community", defined as "a set of individuals found in a survey at a given instant and in a physically delimited space" [3].

In agroecosystems, the main hazards related to the weeds are due to the competition with crops, mainly affected by the time of emergence, the density of plants, and the traits of the species [4]. The resulting damages are precisely quantifiable because they concern the yield, which is a quantitative variable.

In non-agricultural areas, they involve general considerations, such as unsightliness, functional damage, and public health [5].

Agronomy **2022**, 12, 1079 2 of 13

In the archaeological sites, areas managed and frequented by people, weeds pose hazards to the stability and conservation of the structures (see, for example, [6,7]) or they involve general impacts, such as those pertinent to the management and use of the site; in Figure 1, we report an example scheme, although many other examples could be provided in relation to the specific characteristics of the site.

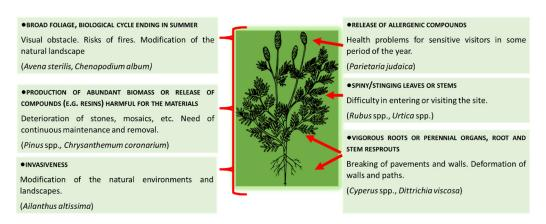


Figure 1. Examples of hazards related to weed infestation (plant image from: https://www.iconspng.com/image/52924/western-burnet, accessed on 20 March 2022).

In order to understand the possible impact of weeds both on a crop and on any site of human interest, we must know both abundance and characteristics of the occurring species. The mere quantification of the plant abundance is insufficient to describe the hazard to which a given infested site is subjected. It is therefore necessary to have a greater degree of detail, combining the structure of the weed community with the characteristics of each detected species.

There are several methods to quantify the magnitude of the infestation [8]. For example, it could be possible to count the number of individuals (plant density) growing in a sampling plot or estimate it according to density classes [9]. In these cases, the information is not complete since the size of the plants is lacking; thus, it is possible also to weigh the biomass, although it is a time-consuming method. Another very commonly used measure is the estimation of plant cover, accounting for its quickness although it lacks information about the number of individuals.

The method proposed by Braun-Blanquet [10] was developed to carry out phytosociological and ecological investigations; however, it is also widely used by weed scientists to describe the infestation in the fields or to compare the effectiveness of different management techniques (see below, Section 2).

In addition to the extent of the infestation, the severity of the hazard is related to morphological and eco-physiological characteristics that vary according to the botanical species. For example, a single plant of *Fumaria capreolata* L. does not exert the same damage as a single plant of *Dittrichia viscosa* (L.) Greuther: indeed, the first species is gracile with tiny roots [11], while the second is a perennial vigorous plant and can emit many sprouts [12]. However, the denser the population, the greater the damage, up to the point that the effect of different species with different traits could be, in many cases, equaled. This effect has been described by many authors for several crops, taking yield as a parameter to indicate the extent of damage caused by weeds [13].

Regarding the hazard for structures in archaeological sites, one of the indexes used for estimating the weed impact is the Hazard Index (HI) proposed by Signorini [14] whose criteria are reported in Table S1.

The method is limited to the evaluation of the potential or actual mechanical impact of the plant, related to the structural layout of the infested site or monument, while the other general negative impacts are not considered. Moreover, it has been argued [15] that HI does not take into account the abundance of each species, therefore, it does not allow

Agronomy **2022**, 12, 1079 3 of 13

possible a quantitative hazard assessment of the flora. To remedy this lack, the authors suggest a new, more complete index (Deteriogenic Index) which, however, still considers only the structural damage.

Since weeds are always a potentially harmful component in any area of human interest (both agroecosystems and non-agricultural areas), there is a need to provide a tool capable of fully describing their impact, considering also other critical issues related to the general concept of "weed", also referring to properly agronomic concepts. The present manuscript reports a case study on archaeological sites that are areas of cultural interest.

Research Aim

Based on our knowledge, the scientific bibliography contains scarce information regarding the complete and comparable assessment of the hazards and thus of the damages that a weed community can lead to in sites of historical and archaeological interest.

The aim of the present work was to try to identify and propose a method for weed community analysis in archaeological sites to:

- Quantify the degree of the infestation, in terms of occurring species.
- Quantify the related hazard based on some characteristics of the weed community.
- Propose indexes capable of providing synthetic and comparable information on the hazard to which a site is exposed.

The proposed method was applied and tested in some sites of archaeological interest in the Apulia Region (southern Italy).

2. Materials and Methods

2.1. Archaeological Sites

Five sites located in the Apulia Region (Italy) were surveyed during the Spring 2016, that is, in the period of maximum vegetative growth (Table 1). With concern to the general structural characteristics (useful for the purposes of this work), in all sites, the main finds consisted of dry stonewalls, that is, what remained of ancient buildings (houses, churches, theatres, etc.). In the case of EGN and CAB, there were also sepulchral areas, currently evident due to the presence of burial pits. The EGN site also presented the remains of the ancient Roman Via Traiana and its stone pavement.

Table 1	1. Archaec	logical	citoc	CHTVOVA	Ы
1avie 1	i. Aithaet	nogicai	Sites	Surveye	zu.

N.	Sites	Acronym	Location	G.C.
1	Monte Sannace Archaeological Park	MSA	Gioia del Colle (BA)	40.83° N, 16.96° E
2	Egnazia Archaeological Park	EGN	Fasano (BR)	40.88° N, 17.38° E
3	San Silvestro Dolmen	SSI	Giovinazzo (BA)	41.15° N, 16.63° E
4	Siponto Archaeological Park	SIP	Siponto (FG)	41.60° N, 15.89° E
5	Canne della Battaglia Archaeological Park	CAB	Barletta (BAT)	41.28° N, 16.14° E

The sites could be visited along roads paved with beaten earth or with gravel. Only in the SSI site, the main find consisted of an elliptical building built in dry stone.

In all sites, the presence of large surrounding unpaved spaces in which spontaneous vegetation could grow undisturbed was observed. These spaces also constituted a source of seed and propagule dispersal for the areas close to the finds.

2.2. Procedure Followed

For each archaeological site, the following step-by-step procedure was tested in order to describe the weed community and its possible negative impact:

Agronomy **2022**, 12, 1079 4 of 13

- 1. Homogeneous areas selection for surveying.
- 2. Description of the structure of the weed community.
- 3. Weed weighting.
- 4. Definition of Hazard Values.
- 5. Site evaluation based on weed community impact.

A schematic representation of the procedure is shown in Figure 2, while a list of the abbreviations used and their explanation is shown in Table 2.

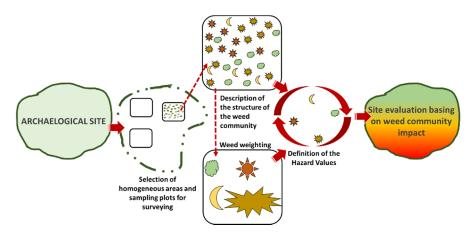


Figure 2. Schematic representation of the followed procedure.

Table 2. List of t	he abbreviations	used for the d	lescription of	the procedure
Table 4. List of t	ne abbievianons	o useu ioi iile c	iesciiduoii oi	tile brocedure.

Abbreviations	Extended Terms	Explanation
НоА	Homogeneous area	Each of the areas into which the site is divided.
SaP	Sampling plot	Each of the areas in which the surveying is carried out.
Sr	Species richness	Total number of taxa found in the site.
Sc	Single species cover	Cover of a single species assigned with the procedure described in Table 3.
Tc	Total cover	Sum of the covers of every single species.
Sh	Shannon Diversity Index	$-\sum (Sc_i/Tc) \ln(Sc_i/Tc)$
S-HaI G-HaI	Hazard Index (structural) Hazard Index (general)	The Index gives each species a different value (weight) based on its traits and the consequent hazards it can bring. It is referred to structural hazards and calculated following [14] or to other interferences and can assume values equal to 0 (irrelevant) or 1 (undesirable species).
HV-S	Hazard Value on Structures	Index calculated to evaluate the hazard magnitude to which the area is exposed. $\Sigma[S-HaI_i \times (Sc_i/Tc)]/10$
HV-F	Hazard Value due to fire occurring	Indexes calculated to evaluate general hazards.
HV-A	Hazard Value due to release of allergenic compounds	$\sum (Sc_i/Tc) \times G ext{-HaI}_i$

2.3. Homogeneous Areas Selection for Surveying

This first step had the purpose to cover all the different situations present in the surveyed site. Each site was divided into several homogeneous areas (HoA); the selection of the areas was made on the basis of a visual evaluation and according to variable characteristics for each site (e.g., type of structures present, exposure, use). For example, the presence of long walls, paving stones, or large open spaces were considered characteristics for the definition of different homogeneous areas.

In each of them, several sampling plots (SaP) were selected, before carrying out the floristic surveys. Each SaP was around 30 m², whereas its number per each HoA was defined according to its dimensions. In Figure 3, an example of the choice of the HoA and SaS is shown.

Agronomy **2022**, 12, 1079 5 of 13

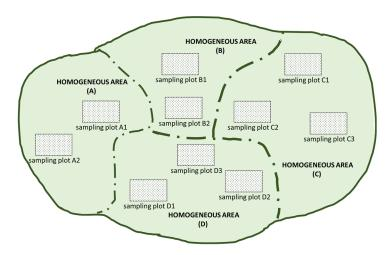


Figure 3. Example of the identification of the homogeneous areas and sampling plots.

In order to make the presentation of the procedure clearer, only the results obtained in one selected HoA for each site are reported. In these areas, we have found the most significant results and they best represent the objectives of the proposed procedure.

2.4. Description of the Structure of the Weed Community

The species occurring in each SaS were recorded and listed. An index of abundance-dominance was assigned to each detected species, according to the Braun-Blanquet method [10].

The method assumes that a species can occupy the same space either with numerous small individuals or with fewer, but wider individuals. A different index is visually assigned to each species of the community according to their abundance and cover. In order to treat the data algebraically (sums and averages), it is very often necessary to transform this discrete scale into continuous values. Several methods are proposed [16], although the most common is to use the midpoints of each cover interval [17]. Table 3 summarizes the criteria for assigning the discrete indexes and the relative midpoints used for their transformation.

Table 3. Criteria for assigning the discrete Cover-Abundance Index and the relative midpoints used for their transformation.

Index	Criteria	Midpoints of the Cover Range (%)
5		87.5
	Any number of individuals covering 75–100% of the area	
4		62.5
	Any number of individuals covering 50–75% of the area	

Agronomy **2022**, 12, 1079 6 of 13

Table 3. Cont.

Index	Criteria	Midpoints of the Cover Range (%)
3		37.5
2	Any number of individuals covering 25–50% of the area Very numerous or covering at least 5–25% of the area	17.5
1	Plentiful but of small cover value or higher cover with few plants. In any case, cover < 5%	5.0
+	Sparsely or very sparsely occurring, cover very small	0.1

The numerical information provided is described below:

- Total cover (Tc), as the sum of the covers of every single species (Sc) to have first information about how the site was infested. The value can exceed 100% as plants can grow on several layers.
- Total cover of all species grouped according to Raunkiaer's plant life form classification [18], namely Therophytes, Hemicryptophytes, Chamaephytes, Phanerophytes, Geophytes. This procedure gave useful information about the type of vegetation occurring in the site; for example, if it was dominated by herbaceous plants, trees, or shrubs, or also by perennial or annual plants.
- Species richness (Sr), that is, the total number of taxa found on the site. This value had to be evaluated together with the Shannon Index described below.
- Shannon Diversity Index (Sh) was calculated to detect if the community was dominated by only a few species. In surveys conducted for several years, with the same number of species, a lower value of the index can be an indication of shifting toward a population dominated by only a few species.

In agroecosystems, this Index has been reported to be a reliable indicator of the effects of weed control practice on the structure of the flora community [19]. Particularly, a weed community dominated by a few species may have been selected by continuous use of a single control technique and it could be very difficult or impossible to manage, due to the presence of species highly tolerant to that technique. The index was calculated following the formula: $-\sum(Sc_i/Tc) \times ln(Sc_i/Tc)$. All data were calculated for each SaS and then mediated in order to obtain a single value per each HoA, except for richness which was calculated as the total number of taxa recorded in the whole HoA.

Agronomy **2022**, 12, 1079 7 of 13

Botanical species were determined according to [20] and the nomenclature reported according to the Portal to the flora of Italy [21], reporting nomenclatural and distributional data from the recent checklists of the Italian native and alien vascular plants (and their subsequent updates).

2.5. Weed Weighting

This step "qualifies" the weeds, giving each species a different value (weight) based on its traits and the consequent hazards it can bring. Hazards were grouped in two categories:

- Structural hazards.
- General hazards.

2.5.1. Structural Hazards in the Strict Sense

We referred to structural hazards to which the artistic or architectural finds of the site may be exposed. A Hazard Index (S-HaI) was assigned to each botanical species and it was estimated according to the procedure proposed by Signorini [14] (see Table S1); it can range from 0 to 10.

2.5.2. General Hazards

We referred to the interference that weed flora can exert on the technical management and fruition of the site. Within this category, several hazards could be taken into account, in accordance with the specific geographical location, characteristics, and management needs of the sites. Some likely foreseeable could be the worsening of the aesthetic aspect, the greater damage caused to the structures during weeding operations (chemical, in case of herbicide use; physical, for mechanical interventions—uprooting, cutting, etc.), the increased risk of fire due to the dry biomass, the release of allergenic pollen, the impact on site fruition due to the presence of thorny or other plants that could make the site unattractive for the visitors, the release of compounds (from plant degradation or exudates) that could cause chemical deterioration of the structures, etc. In our study, we chose to evaluate two factors that, in the studied areas, are very common and highly explanatory of our methodological proposal:

- The hazard of a fire occurring, a very common cause of damage under Mediterranean climate conditions. For this aspect, species were evaluated as potentially "undesirable" both if characterized by abundant production of biomass (under the conditions of the studied area), and if plants show dried burnable parts at the beginning of the dry season (end of spring-beginning of summer).
- The hazard for the health of visitors due to the release of allergenic pollens. The list of
 allergenic species was referred to Ferrero et al. [22]; in other geographical areas with
 different vegetation, it can be referred to as a pertinent source of information.

For this purpose, the Hazard Index (G-HaI) assigned to each species was 0 (irrelevant for the hazard considered) or 1 (undesirable).

2.6. Definition of Hazard Values

This step combines the Hazard Indexes of each species with their degree of abundance and dominance in the community.

2.6.1. Hazard Value on Structures

The index was calculated to evaluate the hazard magnitude to which the area is exposed, due to possible damage to the structures. It is called "Hazard Value on Structures (HV-S)" and it is calculated following the formula:

$$HV-S = \sum [S-HaIi \times (Sci/Tc)]/10$$
 (1)

Its value is dependent both on the abundance and on the characteristics of the single species (S-HaIi); the denominator of the function (10) represents the maximum S-HaI

Agronomy **2022**, 12, 1079 8 of 13

attributable to the single species, as the Index proposed by Signorini [14]. The result reaches 1 only if the maximum S-HaI is assigned to all the species; otherwise, each species contributes to the index according to its cover and its potential rate of hazard; consequently, the aggregate index assumes values proportionally lower than 1.

2.6.2. General Hazard Values

For the general hazards, we proposed the following Indexes:

- Hazard Value due to fire occurring (HV-F).
- Hazard Value due to release of allergenic compounds (HV-A).

We used the same formula as for HV-S. In this case, as written above, the maximum value attributable to the G-HaI is 1; it follows that the formula becomes:

HV-F or HV-A =
$$\sum$$
 (Sci/Tc) × G-HaIi (2)

Based on the formula, only the species considered undesirable in relation to each hazard increase the value of the Index; therefore, it assumes a value ranging from 1 (all the species detected are undesirable) to 0 (all the species detected are irrelevant for the considered hazards).

2.7. Site Evaluation Based on Weed Community Impact

The weed community of the sites is analytically described, with a set of indexes and values, calculated with the procedures illustrated above. For each archaeological site, we report only the most important and significant homogeneous areas.

In order to show a possible way to use data and to provide an overall evaluation of the weed community impact, a diagram with 4 quadrants has been drawn that relates the total weed cover with its level of hazard, using the aggregate Indexes. In our study, we assumed as "not critical" a cover below 50% and an Index value below 0.5.

The possible meaning of each quadrant is described below (see also Figure 4).

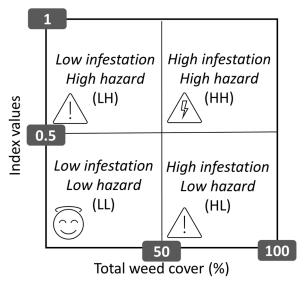


Figure 4. Example of a diagram describing the impact of weeds. The position of each index in the quadrants is given by its respective value (vertical side) and by the total cover (horizontal side). We assume "high or low" an index greater or less than 0.5, while we consider "high" an infestation cover greater than 50%. Covers > 100% are assumed to be equal to 100.

 Quadrants with Low infestation and High hazard (LH) or High infestation and Low hazard (HL). They represent "conditions of attention". In the first condition, although unwanted flora occurs, it has low levels of coverage; therefore, priority could be given to other sites for the execution of control operations. In the second case, although there Agronomy **2022**, 12, 1079 9 of 13

is a high infestation, this does not present dangerous characteristics for the damages considered.

- Quadrant with Low infestation and Low hazard (LL). It represents a "safe condition", as there is a low infestation, and not even potentially harmful.
- Quadrant with High infestation and High hazard. It represents a "condition of priority", with high infestation and, in addition, potentially harmful. Sites in this condition must have priority in performing control operations.

3. Results

Considering the complexity of the surveys, in order to better explain the proposed procedure, only the results of the most homogeneous areas are shown and commented on. A complete list of the species found in each archaeological site is provided in Table S2 with the information of the relevant Hazard Index (HaI).

With the exception of MSA, in all sites, coverage was greater than 100% (Table 4). Weed flora was dominated mainly by Therophytes and Hemicryptophytes. The highest number of species (37) was found in SSI, while the lowest (23) in CAB. Although the number of species and the levels of infestation were quite different, the Shannon Index did not vary too much among sites (Table 4).

Table 4. Structure of the weed community.	ucture of the weed community.
--	-------------------------------

C (1 - C (0/)	Sites						
Cover of the Species (%)	EGN	MSA	SSI	SIP	CAB		
Total	142.6	53.7	107.0	166.4	149.9		
Therophytes	137.3	49.6	103.8	127.2	107.7		
Hemicryptophytes	5.2	3.9	3.2	39.2	42.2		
Geophytes	0.0	0.1	0.0	0.1	0.0		
Chamaephytes	0.0	0.1	0.0	0.0	0.0		
Phanerophytes	0.1	0.0	0.0	0.0	0.0		
Richness	32	27	37	30	23		
Shannon Index	1.4	1.4	2.0	1.9	1.8		

Table 5 shows the Infestation Hazard Values calculated in each site. The Hazard Value on Structures (HV-S) did not differ too much among the sites, ranging from 0.1 (MSA) to 0.3 (SIP).

Table 5. Infestation Hazard Values calculated in each site.

Infestation Hazard Values		Sites				
		MSA	SSI	SIP	CAB	
Structures (HV-S)	0.2	0.1	0.2	0.3	0.2	
General hazards Likelihood of a fire occurring (HV-F)		0.1	0.6	0.6	0.5	
Release of allergenic compounds (HV-A)		0.2	0.4	0.3	0.5	

Concerning the general hazards (Table 5), the highest risk of flammability indicated by the HV-F was calculated for the sites SSI and SIP (0.6), while the infestation in the sites EGN and MSA had low risk, with an Index of 0.2 and 0.1, respectively. As for the risk related to the presence of weeds with allergenic properties, the highest HV-A was found in the site CAB (0.5), followed by the site SSI (0.4).

Figure 5 allows comparing, at a glance, the weed impact on the sites. Although in all the sites the infestation was higher than 50 %, its Hazard Value differed according to the different aspects considered; it follows that icons indicating the Indexes are disposed of in different quadrants. Both in the Archaeological Park of Egnazia and Monte Sannace, all the Hazard Values were in the low hazard quadrant. At the San Silvestro Dolmen and Siponto Archaeological Park, HV-S and HV-A are in the low hazard quadrant, while HV-F

Agronomy **2022**, 12, 1079 10 of 13

is in the high hazard quadrant. As for the Canne della Battaglia Archaeological Park, HV-S is positioned in the low hazard quadrant, whereas the other two indexes are between the low and the high hazard quadrants.

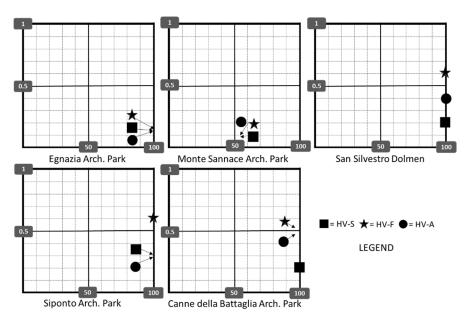


Figure 5. Diagrams describing weed impact in each site surveyed. The horizontal side of each square indicates the total weed coverage (%), while the vertical side reports the respective Index values.

4. Discussion

Although other indexes (e.g., that proposed by Signorini [14]) offer a significant contribution to the quantification of the hazard for the structures related to each single species, they do not allow a broader assessment of the weed community impact on the site. Further years of observation of the same sites could lead to the definitive validation of the approach; however, even if developed in an initial stage, the present study expands the considerations about the danger due by weeds in sites of historical and cultural interest, which also concern their use and management.

It also shows that even the assignment of an index to each individual species would not be sufficient in the decision support for weed management planning. The abundance of infestation and its assortment are also necessary parameters to keep in consideration, as they are directly related to the magnitude of the impact. We proposed the use of aggregate indexes to obtain a synthetic evaluation that combines species traits, assortment, and abundance. All these aspects were taken into account within the proposed step-by-step procedure that, starting from the surveying of the species occurring on the site, results in an at-a-glance representation of the weed community impact.

A similar approach was used to evaluate the agronomic and ecological performance of the weed community in olive groves managed with various techniques [23] or to evaluate the pastoral value of some grasslands, based on the palatability of the botanical species occurring in the sites [24]. Even if conducted in areas with very different characteristics, these studies share a same assumption: the same cover of plants can generate different effects based on the traits and assortment of the single botanical species that compose it.

Each weed control technique can determine different effects on the floristic community [25]; in case a same technique is continuously adopted, this selection pressure can eventually lead to a negative situation in which only some species difficult to control are present. In the procedure, the first evaluation of these possible effects was also proposed through the use of the Shannon index; together with the richness, it provides an indication of the simplification degree of the floristic community.

Specifically, the sites analyzed in this study showed a flora quite rich in species forming a very dense cover, being in the period of maximum vegetative expression and before the

Agronomy **2022**, 12, 1079 11 of 13

control operations. The Shannon Index calculated for each location is quite similar. This value can only be interpreted on the basis of multi-year data, which can highlight a shifting of the weed community. A decrease in value, with the same richness, could mean a shift towards a population in which only a few species dominate. Anyhow, just to give a rough indication of its synchronic/absolute meaning, we can refer to studies conducted in other areas. In particular, a study conducted in Apulian olive groves, i.e., in areas that are in any case disturbed, reported a mean value equal to 1.1 for chemically weeded orchards and a value equal to 1.9 for fields in which weeds were mowed [26]. Furthermore, in other much less disturbed Apulian areas such as natural pastures [24], average values ranged between 3.9 and 4.4. Based on the aforementioned literature, we can conclude that the flora structures in the sites that we studied seem in line with that of flora in a highly disturbed site, as expected.

Despite these common characteristics, the values of the Hazard Values revealed the presence of a flora that was variously assorted in terms of impact magnitude. The factors included in our proposed index were chosen according to the needs and characteristics of the visited areas. This does not exclude the possibility of identifying others that are closer to specific needs, although the evaluation procedure may remain the same. In addition, with regard to the choice of thresholds of the different dangerous situations, our work identifies the procedure rather than the values to be used in each situation. The choice must be made on the basis of specific considerations and needs concerning the archaeological site. The areas we visited were able to withstand an impact represented by the values we chose (0.5 and 50%); however, other areas may contain finds highly sensitive to the presence of weeds, and therefore, the thresholds must necessarily be lowered; the proposed procedure remains valid in any case.

From the data obtained, different suggestions could be drawn for planning management interventions. For example, although characterized by high abundance, the weed community in the Egnazia and Monte Sannace Archaeological Parks had low levels of hazard. It is therefore important to control the infestation avoiding techniques that exert selection pressure on less desirable species, such as those potentially harmful to structures (e.g., perennial species). For this purpose, the use of chemical herbicides should be limited, as they can exert selection on the weed community more easily than mechanical interventions [27]. At the time of the survey, in addition to having a high level of infestation, the other sites were generally subject to a higher danger of fire. This is mainly due to the high abundance of species belonging to the Poaceae family. Given these conditions, chemical weeding would devitalize the vegetation, but it would not reduce the dry biomass which is easily inflammable. In this type of community, early chemical intervention is needed when coverage is lower; alternatively, it would be more convenient to mow the weeds. Concerning the occurring of allergenic plants (determined from the available literature, see Table S2), in all sites, the index was different from 0; it follows that in all of them, there are potentially undesirable plants. It would be advisable to control the infestation before flowering, avoiding the release of pollen. The priority of the interventions must be given to the sites with the highest Hazard Index, such as San Silvestro Dolmen and Canne della Battaglia.

The study here presented and the procedures described can be considered an exercise and an example of how they can support decisions in managing the sites. Indeed, comparing hazard indexes with the total cover, weed infestation generates a different level of impact, depending on the type of interference considered. This confirms the importance of understanding the type of infestation, meant as the weed community, and not only its extent. One question that remains to be explored is that our study considers all plants as "weeds", thus potentially undesirable for site management and use. In historical sites, sometimes, also species or plant communities deserving conservation can be found. For example, this is the case of *Hieracium australe* Fr. subsp. *australe* on the walls of the Sforza Castle in Milan (Italy) where it is endemic [28]. In our study, we propose a method to quantify the possible relationship between plants and historical heritage with the aim to

Agronomy **2022**, 12, 1079

make effective site management. Other considerations arising from a multidisciplinary approach would enrich the decision tools.

5. Conclusions

Any plant in any environment can cause unwanted negative impacts and is thus considered a weed that needs to be properly managed. However, weed control is an important cost for the management of archaeological areas. Thus, all the possible effects due to the presence of weeds and the real need to control them must be taken into account, in order to select the most suited management strategies. These considerations highlight the importance to take decisions not only driven by the extent of the infestation, but also by the type of infestation. In this study, a procedure was provided that can support decision makers. We have described a case study concerning the archaeological areas. However, the basic principle of the procedure, namely that of weighing the type of infestation according to the possible related hazards, could be applied in any other non-agricultural area. The procedure would increase its usefulness if a database with the impacts of the different botanical species on sites of archaeological and historical interest was available.

Supplementary Materials: The following supporting information can be downloaded at: https://www.mdpi.com/article/10.3390/agronomy12051079/s1, Table S1: Criteria of attribution of Hazard Index to each plant species (adapted from [16]); Table S2: List of the species found in the Archaeological sites.

Author Contributions: Conceptualization, M.F. and M.V.; methodology, M.F., M.V. validation, M.F.; M.V.; and C.L.; formal analysis, M.F.; M.V.; and E.C.; investigation, M.F.; M.V.; and C.L.; resources, M.V and E.C.; data curation, M.F.; M.V., and C.L., writing—original draft preparation, M.F.; M.V.; writing—review and editing, M.F.; M.V. and E.C.; visualization, M.V.; E.C. supervision, M.V., E.C. All authors have read and agreed to the published version of the manuscript.

Funding: This research received no external funding.

Institutional Review Board Statement: Not applicable.

Informed Consent Statement: Not applicable.

Data Availability Statement: Data are contained within the article or supplementary material.

Acknowledgments: The authors thank Domenico Caramia and Nicola Montemurro for the support offered during the surveys.

Conflicts of Interest: The authors declare no conflict of interest.

References

- 1. Holzner, W. Concepts, categories and characteristics of weeds. In *Biology and Ecology of Weeds*; Springer: Dordrecht, The Netherlands, 1982; pp. 3–20.
- 2. Godinho, I. Les définitions d''adventicee'et de 'mauvaise herbee'. Weed Res. 1984, 24, 121-125. [CrossRef]
- 3. Maillet, J. Constitution et Dynamique des Communautés de Mauvaises Herbes des Vignes de France et des Rizières de Camargue. Ph.D. Thesis, Université de Montpellier, Montpellier, France, 1992.
- 4. Swanton, C.J.; Roger, N.; Blackshaw, R.E. Experimental methods for crop–weed competition studies. *Weed Sci.* **2015**, *63*, 2–11. [CrossRef]
- 5. Benvenuti, S. Weed dynamics in the Mediterranean urban ecosystem: Ecology, biodiversity and management. *Weed Res.* **2004**, *44*, 341–354. [CrossRef]
- Celesti-Grapow, L.; Blasi, C. The Role of Alien and Native Weeds in the Deterioration of Archaeological Remains in Italy. Weed Technol. 2004, 18, 1508–1513.
- 7. Celesti-Grapow, L.; Ricotta, C. Plant invasion as an emerging challenge for the conservation of heritage sites: The spread of ornamental trees on ancient monuments in Rome, Italy. *Biol. Invasions* **2021**, *23*, 1191–1206. [CrossRef]
- 8. Hanzlik, K.; Gerowitt, B. Methods to conduct and analyse weed surveys in arable farming: A review. *Agron Sustain. Dev.* **2016**, 36, 11. [CrossRef]
- 9. Barralis, G. Méthode d'étude des groupements adventices des cultures annuelles; application à la Côte d'Or. In 5. Colloque International sur l'Ecologie et la Biologie des Mauvaise Herbes; Versailles: Dijon, France, 1976.

Agronomy **2022**, 12, 1079 13 of 13

10. Braun-Blanquet, J. *Plant Sociology*; Fuller, G.D., Conrad, G.D., Eds.; Fuller, G.D.; Conrad, G.D., Translators; Reprint of 1983; Koeltz Scientific Books: Koenigstein, Germany, 1932.

- 11. Păltinean, R.; Toiu, A.; Wauters, J.N.; Frédérich, M.; Tits, M.; Angenot, L.; Tămaş, M.; Crişan, G. Identification and determination of alkaloids in fumaria species from Romania. *Dig. J. Nanomater. Bios.* **2013**, *8*, 817–824.
- 12. Parolin, P.; Scotta, M.I.; Bresch, C. Biology of Dittrichia viscosa, a Mediterranean ruderal plant: A review. *Phyton-Int. J. Exp. Bot.* **2014**, *83*, 251–262.
- 13. Froud-Williams, R.J. Weed competition. In Weed Management Handbook 9; John Wiley & Sons: Hoboken, NJ, USA, 2002; pp. 16–38.
- 14. Signorini, A. L'Indice di pericolosità: Un contributo botanico al controllo della vegetazione infestante delle aree monumentali. *Inf. Bot. Ital.* **1996**, *28*, 7–13.
- 15. Motti, R.; Bonanomi, G.; Stinca, A. Biodeteriogens at a southern Italian heritage site: Analysis and management of vascular flora on the walls of Villa Rufolo. *Int. Biodeter. Biodegr.* **2021**, *162*, 105252. [CrossRef]
- 16. Van der Maarel, E. Transformation of cover-abundance values in phytosociology and its effects on community similarity. *Vegetatio* **1979**, 39, 97–114.
- 17. Lepš, L.; Hadincová, V. How reliable are our vegetation analyses? J. Veg. Sci. 1992, 3, 119–124. [CrossRef]
- Raunkiaer, C. The Life Forms of the Plant and Statistical Geography; Clarendon Press: Oxford, UK, 1934.
- 19. Mahn, E.G.; Helmecke, K. Effects of herbicide treatment on the structure and functioning of agro-ecosystems. Structural changes in the plant community after the application of herbicides over several years. *Agro-Ecosyst.* **1979**, *5*, 159–179. [CrossRef]
- 20. Pignatti, S.; Guarino, R.; La Rosa, M. Flora d'Italia; Edagricole: Bologna, Italy, 2018.
- 21. Portal to the Flora of Italy. Published on the Internet. Available online: http://dryades.units.it/floritaly/index.php (accessed on 20 March 2022).
- 22. Ferrero, A.; Maggiore, T. Piante Erbacee Allergeniche; FrancoAngeli: Milano, Italy, 2000.
- 23. Fracchiolla, M.; Caramia, D.; Lasorella, C.; Montemurro, P. Ground cover management strategies in an Apulian oil-producing olive grove: Agronomic and ecological assessment proposals. *Adv. Hortic. Sci.* **2013**, 27, 44–54.
- 24. Fracchiolla, M.; Terzi, M.; D'Amico, F.S.; Tedone, L.; Cazzato, E. Conservation and pastoral value of former arable lands in the agro-pastoral system of the Alta Murgia National Park (Southern Italy). *Ital. J. Agron.* **2017**, *12*, 2. [CrossRef]
- 25. Fagot, M.; De Cauwer, B.; Beeldens, A.; Boonen, E.; Bulcke, R.; Reheul, D. Weed flora in paved areas in relation to environment, pavement characteristics and weed control. *Weed Res.* **2011**, *51*, *650–660*. [CrossRef]
- 26. Terzi, M.; Barca, E.; Cazzato, E.; D'Amico, F.S.; Lasorella, C.; Fracchiolla, M. Effects of Weed Control Practices on Plant Diversity in a Homogenous Olive-Dominated Landscape (South-East of Italy). *Plants* **2021**, *10*, 1090. [CrossRef] [PubMed]
- 27. Kudsk, P.; Streibig, J.C. Herbicides—A two-edged sword. Weed Res. 2003, 43, 90–102. [CrossRef]
- 28. Orsenigo, S.; Fenu, G.; Bacchetta, G.; Bernardo, L.; Calvia, G.; Citterio, S.; Foggi, B.; Fois, M.; Gangale, C.; Galasso, G.; et al. Global and regional IUCN Red List assessments: 2. *Ital. Bot.* **2016**, *2*, 93. [CrossRef]