Novel Credal Decision Tree-based ensemble approaches for predicting the landslide susceptibility

Alireza Arabameri ¹, Ebrahim Karimi-Sangchini ², Subodh Chandra Pal ³, Asish Saha ³, Indrajit Chowdhuri ³, Saro Lee ^{4,5*} and Dieu Tien Bui ⁶

- ¹ Department of Geomorphology, Tarbiat Modares University, Tehran 14117-13116, Iran; a.arabameri@modares.ac.ir (A.A)
- ² Assistant Professor, Soil Conservation and Watershed Management Research Department, Lorestan Agricultural and Natural Resources Research and Education Center, AREEO, Khorramabad, Iran; e.karimi64@gmail.com (E.K.S.)
- ³ Department of Geography, The University of Burdwan, West Bengal, India; scpal@geo.buruniv.ac.in (S.C.P.); asishsaha01@gmail.com (A.S.), indrajitchowdhuri@gmail.com (I.C.)
- ⁴ Geoscience Platform Research Division, Korea Institute of Geoscience and Mineral Resources (KIGAM), 124, Gwahak-ro Yuseong-gu, Daejeon 34132, Korea
- ⁵ Korea University of Science and Technology, 217 Gajeong-ro Yuseong-gu, Daejeon 34113, Korea
- ⁶ Institute of Research and Development, Duy Tan University, Da Nang 550000, Vietnam. buitiendieu@duytan.edu.vn (D.T.B)
- * Correspondence: leesaro@kigam.re.kr(S.L.)

Received: 16 September 2020; Accepted: 08 October 2020; Published: date

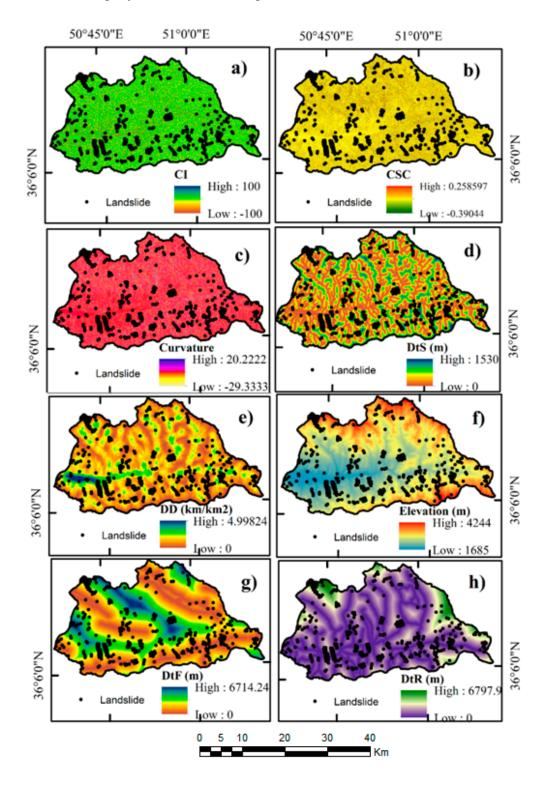
Section 1

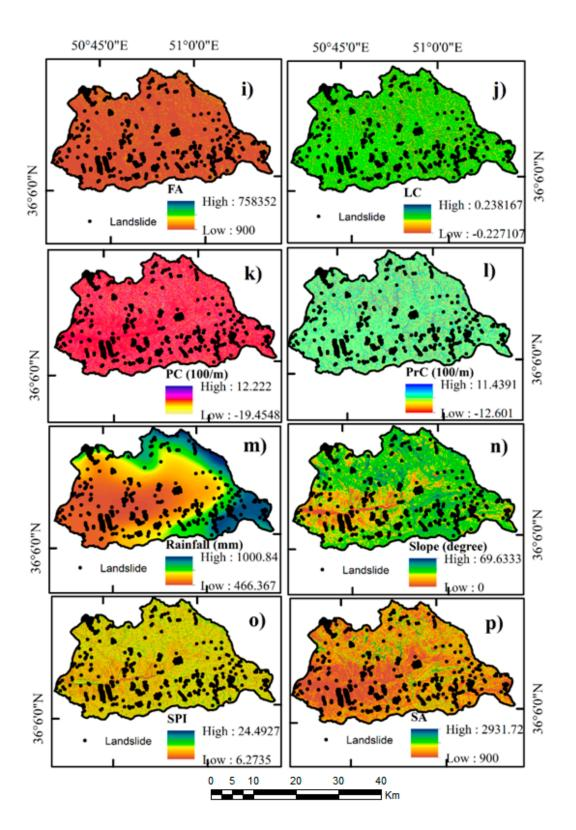
Table 1. Abbreviation and their respective description of several lithological units present in the study area.

Unit	Description
Ebv	Basaltic volcanic rocks
Ek	Well bedded green tuff and tuffaceous shale (KARAJ FM)
Cm	Dark grey to black fossiliferous limestone with subordinate black shale (MOBARAK FM)
Odi	Diorite
pC-C	Late proterozoic - early Cambrian undifferentialed rocks
Pgkc	Light-red coarse grained, polygenic conglomerate with sandstone intercalations
Ea.bv	Andesitic and basaltic volcanics
Ekgy	Gypsum
Eavt	Andesitic volcanic tuff
Mm,s,l	Marl, calcareous sandstone, sandy limestone and minor conglomerate
Qft1	High level piedmont fan and vally terrace deposits
Jl	Light grey, thin - bedded to massive limestone (LAR FM)
pCk	Dull green grey slaty shales with subordinate intercalation of quartzitic sandstone (KAHAR FM; Morad
	series and Kalmard Fm)
TRJs	Dark grey shale and sandstone (SHEMSHAK FM.)
pC-Cs	Thick dolomite and limestone unit, portly cherty with thick shale intercalations (SOLTANIEH FM)
COm	Dolomite platy and flaggy limestone containing trilobite; sandstone and shale (MILA FM)
PeEz	Reef-type limestone and gypsiferous marl (ZIARAT FM)
P	Undifferentiated Permian rocks
Pr	Dark grey medium - bedded to massive limestone (RUTEH LIMESTONE)

Source: Geological Society of Iran (GSI)

Section 2: Several gully erosion conditioning factors





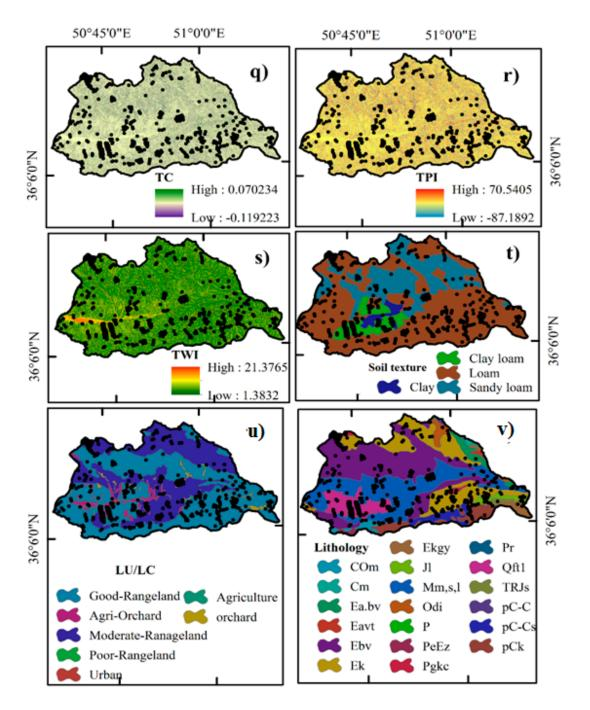


Figure S1. Landslide points and several landslide conditioning factors a) convergence index (CI), b) cross-sectional curvature (CSC), c) curvature, d) distance to stream (DtS), e) drainage density (DD), f) elevation, g) distance to fault (DtF), h), distance to road (DtR), i) flow accumulation (FA), j) longitudinal curvature (LC), K) plan curvature (PC), l) profile curvature (PrC), m) rainfall, n) slope, o) stream power index (SPI), p) surface area (SA), q) Tangential curvature (TC), r) topography position index (TPI), s) topography wetness index (TWI), t) soil texture, u) land use/land cover (LU/LC). v) Lithology.