



Article The Green Space Availability in Ufa City Metropolis

Irina Rakhmatullina ¹^(b), Zagir Rakhmatullin ², Gleb Zaitsev ³,*^(b), Alexandr Davydychev ³, Galia Gilmanova ¹ and Mikhail Komissarov ⁴^(b)

- ¹ Department of Ecology, Geography and Nature Management, Bashkir State Pedagogical University Named after M. Akmulla, 450008 Ufa, Russia; rahmat_irina@mail.ru (I.R.); g.gilmanova@mail.ru (G.G.)
- ² Department of Forestry and Landscape Design, Bashkir State Agrarian University, 450001 Ufa, Russia; zagir1983@mail.ru
- ³ Laboratory of Forestry, Ufa Institute of Biology, Ufa Federal Research Centre of the Russian Academy of Sciences, 450054 Ufa, Russia; shur25@yandex.ru
- ⁴ Laboratory of Soil Science, Ufa Institute of Biology, Ufa Federal Research Centre of the Russian Academy of Sciences, 450054 Ufa, Russia; mkomissarov@list.ru
- * Correspondence: forestry@mail.ru

Abstract: For the administrative districts of the city of Ufa (the capital of the Republic of Bashkortostan, Russia), the distribution of green spaces, including public green spaces, the degree of greening, and the accessible green spaces per resident, were analysed. Green spaces were estimated to be available for the citizens within 400 m (for multi-story building areas), 800 m (for low-rise building areas), and 1250 m (for all residential areas). The analysis relies on open geographic system tools and open spatial data. Data are compared with existing governmental regulations and recommendations. Green stands to cover approximately 35% of the city area (indicating that Ufa is one of the greenest among the 16 million-plus Russian cities), and most forest sites are located outside the city centre. Meanwhile, public green spaces cover less than 5% of the city and are unevenly spread across administrative urban districts. The major recreation facilities are situated in the city centre. Despite the high level of greening in Ufa on the whole, access to public areas in multi-story building areas within a 400 m radius and low-rise building areas within an 800 m radius is not guaranteed for city residents.

Keywords: buffering zone; fragmented greenery; NDVI; public green spaces; road network

1. Introduction

In an urbanising environment, issues of green space availability for city residents are relevant, both to the city in general and its individual/specific urban districts. The city's greenery is the basis of the socio-ecological framework, an integral part of the urban infrastructure, performing ecosystem-environmental, sanitary, air/soil/water protection, recreational, and other essential purposes. Moreover, the optimal greenery determines the aesthetic function and lifestyle comfort of the population [1,2].

There are many ways to measure the multifunctionality of green infrastructure. Qualitative assessment includes identifying the data of forest's inventory, health, phytopathological, living states, stand sustainability in response to urban environmental risks, and determining the ecological status of the areas. Ecosystem services are defined as assessing the environmental stabilisation, sanitation, and cultural functions of green spaces [3]. The attractiveness of green spaces defines the functions of recreation and positive health effects on preventable deaths and diseases [4–6].

The quantitative evaluation is expressed by calculating the degree of greening, per capita availability, accessibility measures, and proportion of protected natural areas. Greening is measured by calculating the proportion of green lands in a city's total land fund and the proportion of green lands of public spaces in the total number of green areas. In the European Union (EU), green space availability per person considers both the distance to green space (percentage of residents that live 300 m away from parks or recreational areas)



Citation: Rakhmatullina, I.; Rakhmatullin, Z.; Zaitsev, G.; Davydychev, A.; Gilmanova, G.; Komissarov, M. The Green Space Availability in Ufa City Metropolis. *Forests* **2023**, *14*, 1297. https:// doi.org/10.3390/f14071297

Academic Editor: Yuncai Wang

Received: 2 May 2023 Revised: 20 June 2023 Accepted: 22 June 2023 Published: 24 June 2023



Copyright: © 2023 by the authors. Licensee MDPI, Basel, Switzerland. This article is an open access article distributed under the terms and conditions of the Creative Commons Attribution (CC BY) license (https:// creativecommons.org/licenses/by/ 4.0/). and the amount/density of green space (square metres per person) [7]. The accessibility of green spaces is expressed by calculating the proportion of the population with access to green spaces, e.g., public green spaces, and determining green areas within a defined radius of the population's residence. The same group includes assessing the dynamics of urban green spaces over a certain period [8].

The availability of green areas is presently not defined by a single global standard [9]. Such regulations and recommendations exist at the national or regional level. According to the Accessible Natural Greenspace Standard, which was developed in England [10], everyone should have access to a green space that is at least 2 ha in size and no more than 300 m (5 min walk) from their house, regardless of where they reside. The International Union for Conservation of Nature (IUCN) proposes "rule 3-30-300" which entails the following parameters: 3 trees by every home, 30 percent tree canopy cover in every neighbourhood, and 300 metres from the nearest park or green space (https://iucnurbanalliance.org/promotinghealth-and-wellbeing-through-urban-forests-introducing-the-3-30-300-rule/ (accessed on 16 June 2023)). The European Common Indicator suggests that green space should be at a distance around a 15 min walk, although there is not a strong consensus on how to measure the availability of green space throughout the EU [11]. Therefore, public green spaces should be designed to be accessible to all inhabitants within a 15 min walk of their homes. A concept called the "15 min community life circle (15 min-CLC)" was established in China using Shanghai as an example. This suggests that residents should be able to access all urban infrastructure, including green spaces, within a 15 min walk [12-14]. A guideline that is likewise based on the 15 min city's concepts has been created by the C40 Cities Climate Leadership Group [15]. During the COVID-19 lockdown, this strategy transformed into a "15 min city", a "10 min city", and a "5 min city" [16,17]. According to the Russian national standard [18], residents living in medium- and high-rise (multi-storey) building areas should have access to green spaces within a 400 metre radius, while those living in low-rise building areas should have that same assurance within an 800 metre radius. This implies that green spaces should be accessible within a 5–10 min walking distance.

According to the "15 min city" idea, inhabitants should have access to green areas within a radius of 1000–1500 m of their homes, considering age-related variances in walking speed. The "10 min city" and "5 min city" concepts reduce this distance to approximately 800 and 400 m, respectively. This means that green spaces must be accessible in the same administrative municipal district where the residents live. Furthermore, choices on creating new urban infrastructure, including new green areas (gardens, parks, and forestry parks), are usually made at the district level. Thus, a study of green space availability at the administrative district level is relevant.

Worldwide, the number of research works related to urban green space availability has increased at both on the city and city-district levels (e.g., [19–25]). However, there is a dearth of qualitative and quantitative information about the presence of green space in major (with a population of more than one million) and other Russian cities [26,27]. There are only a few works describing the greenery of the following Russian cities: Moscow [28], Arkhangelsk [29], Nadym [30], and small towns in the Krasnodar region [31]. The primary research on green spaces in Russian major cities focuses on the evaluation of the conditions and characteristics of the growth of woody vegetation in polluted urban environments [32–35]. For Ufa city as the object of this study, there is a lack of information about green space availability in local and foreign literature. However, such data will be interesting and useful for domestic and international readers because Ufa is the capital of the Republic of Bashkortostan, a millionaire city, one of the largest economic, scientific, and cultural centres of Russia and an important transport hub. Earlier in Ufa, a forestry inventory was carried out for green stands [36,37], and their recreational importance [38] and stability under anthropogenic conditions [39], were determined using both instrumental methods and terrestrial remote sensing data [8]. Moreover, no work has been done to assess the availability of green space within a defined radius; this and the abovementioned statements explain the necessity/novelty of such kind of research. Therefore, the aim of

this study was to conduct qualitative, quantitative, and spatial analyses of green space availability in the administrative districts of Ufa.

2. Materials and Methods

2.1. City Characteristics

The city of Ufa (54°43′34″ N, 55°56′51″ E) is located in the central part of Russia and lies on hills forming the Pribelskaya undulating plain to the west of the southern Ural Mountains. Ufa area has grown over the last decades, expanding its space and transforming transport communications.

Spatially, Ufa is a typical river-edge city, located along the Belaya and Ufa River floodplains on a narrow divide. Most mid-sized and large forest areas occupy the city's periphery, entering floodplains and floodplain terraces.

The city of Ufa has significant environmental potential because the share of green spaces in the city's total area is on average higher than in most Russian cities, with a population of over one million residents. Additionally, citizens receive ecosystem services in urban forests and beyond the city.

The natural forests of Ufa city are deciduous broad-leaved, large-grass forests. The primary forest species are European white birch, small-leaved linden, Scots pine, European oak, Norway maple, and poplars (black poplar and Eurasian aspen). There are common hazelnuts, cherry trees, winter creepers, and other species in the understory. The forests in Ufa are classified as protecting forests (urban forests) and forestry parks.

The city of Ufa was founded in 1574 and has a long history of development; therefore, there are many cultural heritage objects, including greenery, which are preserved nowadays [40,41]. Numerous of these locations serve as city landmarks (https://www. tripadvisor.in/Attractions-g298518-Activities-oa0-Ufa_Republic_of_Bashkortostan_Volga_ District.html (accessed on 9 June 2023)) and are regularly used by residents/guests/foreigners for leisure activities. For example, Figure 1 shows, the Aksakov garden (Kirovsky district), which is a house in which the novelist Sergey Aksakov lived in his early years (late 18th century) or the square of Salavat Yulaev (local national hero and poet), which also has an eponymous monument. The "Garden of the sobriety society" (Sovetsky district) was founded in 1903, and in 1918, it received its current name in honour of Ivan Yakutov (revolutionary and the first chairman of the Ufa city council). Victory Park (Ordzhonikidzevsky district) is a garden and memorial complex dedicated to the Great Patriotic War, that was created in 1947 and has an area of 62 ha. One of the large objects (554 ha) in public green spaces is the Forest Park named after Foresters of Bashkortostan and covers two districts (116 ha of Sovetsky and 438 ha—Oktyabrsky district).

The city of Ufa covers an area of 70.8 thousand ha, the residential areas are 6.9 thousand ha, and the area allotted for residential development is 13.9 thousand ha. The city comprises seven administrative districts: Dyomsky in the southwest; Kalininsky (the largest by area) in the northeast; Kirovsky in the south; Leninsky in the west; Oktyabrsky in 2 parts, the first in the centre, the second part in the southwest; Sovetsky is the historical centre of the city (the smallest and most densely populated area); Ordzhonikidzevsky is an industrial district in the north-western part of the city (Figure 2A). The green spaces of the Ufa cover are 25.2 thousand ha (i.e., 35.6% of the city's territory) of which 20.8 thousand ha are forest estate lands, 0.7 thousand ha are stands outside the forestlands, and 3.7 ha are perennial plantations (Figure 2B).




Figure 1. Modern views on the: (**a**) Garden of culture and recreation named after Sergey Aksakov. Photo source (https://2gis.ru/ufa/gallery/firm/2393065583767068/photoId/30258560056986144 (accessed on 30 March 2023)); (**b**) Monument to Salavat Yulaev and part of Square named to his honour. Photo source (https://dots-map.com/wp-content/uploads/2022/04/showplace7.jpg (accessed on 30 March 2023)); (**c**) Park of culture and recreation named after Ivan Yakutov. Photo source (https://oir.mobi/uploads/posts/2019-12/1576102932_1-4.jpg (accessed on 30 March 2023)); (**d**) Alley and stele to Heroes-soldiers of USSR in the Victory Park. Photo source (https://kakdobratsyado.ru/wp-content/uploads/2018/10/pp2.jpg (accessed on 30 March 2023)).

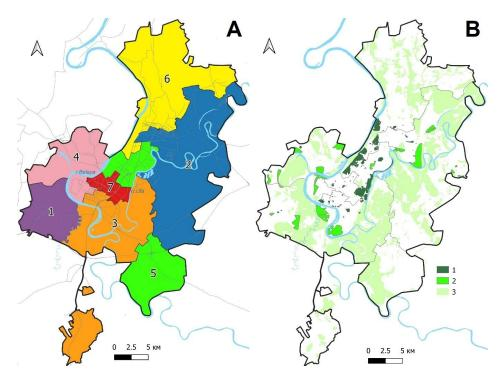


Figure 2. Administrative districts (**A**) and greenery of Ufa city (**B**). Map key (**A**): 1—Dyomsky, 2—Kalininsky, 3—Kirovsky, 4—Leninsky, 5—Oktyabrsky, 6—Ordzhonikidzevsky, 7—Sovetsky. Map key (**B**): 1—existing public green areas, 2—planned public green areas, 3—other existing green areas.

2.2. Method of Buffering Zones

The work was performed using the GIS project generated in QGIS software (ver. 3.16.10-Hannover, https://qgis.org/en/site/ (accessed on 17 January 2023)) [42,43]. Different vector layers in the Universal Transverse Mercator coordinate system (EPSG:32640 WGS 84/UTM zone 40N) were constructed as part of a GIS project.

Vector layers with boundaries of the Ufa and its administrative districts and water objects were created using OpenStreetMap materials (https://www.openstreetmap.org/ (accessed on 17 January 2023)). Existing and planned public green spaces were created as vector objects based on data from current regulatory documents [44]. Other protecting stands were derived from the Global Land Cover Dataset of ESRI 2020 as a 10-class Global Land Use and Land Cover (LULC) map for 2020 at a resolution of 10 metres (https://lulctimeseries.blob.core.windows.net/lulctimeseriespublic/lc2020/40U_2020 0101-20210101.tif (accessed on 17 January 2023)). According to the developers, the classes are based on the core data model of deep learning, using six ranges of Sentinel-2 surface reflection data: visible blue, green, red, near-infrared, and two shortwave infrared bands [45,46]. The model was launched on multiple imaging survey dates throughout the year, and the results were combined into a final representative map for 2020. The dataset was created by the Impact Observatory for ESRI and is based on a dataset built for the Dynamic World Project by the National Geographic Society in collaboration with Google and the World Resources Institute (https://tiledimageservices.arcgis.com/P3ePLMYs2 RVChkJx/arcgis/rest/services/Esri_2020_Land_Cover_V2/ImageServer (accessed on 17 January 2023)).

Based on this matrix dataset, data concerning the territory of the Ufa and its suburbs were selected. Class 2 "Trees" were selected, meaning any significant concentration of dense vegetation (15 m and above), typically with a closed or dense canopy. This class was later converted to a vector layer from which objects coincident with existing and planned public-use green areas were excluded. Therefore, we called the resulting layer with forest stands as "other protecting stands". Since the initial material has a spatial resolution of 10 m, these stands are at least 100 m² in size.

Residential areas have been digitised as polygonal vector layers based on a map of Ufa city planning zones [47]. To evaluate the availability of green spaces, three different categories of residential areas have been defined. The whole residential area of Ufa was evaluated for availability within a 15 min walk. According to the Town Planning Code of Russia [48], these areas covered all varieties of residential neighbourhoods. The following areas were included within the many(multi)-storied housing estate area: residential blocks with primarily high-rise buildings (nine stories or more) and blocks with medium-rise buildings (five-story apartment buildings, often called to as "Khrushchyovka"s). Homes of four stories or less reflect low-rise residential areas. Additionally, urban blocks with individual dwellings involves the placement of low-rise individual homes (up to three stories) with a backyard for the occupancy of one family. A block housing project involves the establishment of a residential buildings. The total number of combined dwellings (blocks) may not exceed ten, each of which is designated for the habitation of one family.

For a vector layer that exclusively comprises multi-storeyed housing areas, hereinafter referred to as "multi-storey building areas", an estimation of the availability of green spaces within a 400 m radius was generated. A vector layer including solely low-rise housing areas (up to 4 stories inclusive), hereby referred to as "low-rise building areas", was used to estimate the availability of green spaces within an 800-metre radius.

The residents' age and gender variations, the kind of ground surface, and the season all affect how quickly people walk [49–54]. The typical walking speed is regarded as 5 km/h (~1.38 m/s). The distance to accessible green spaces within a 15 min walk radius was calculated as 1250 m based on the average walking speed of residents. According to the following regulation [18] determining the availability of green spaces for residents of areas

with multi-story buildings (400 m) and low-rise buildings (800 m) when walking 5 and 10 min to green spaces at this average speed. On the fringes of the city, residents may leave the city limits and stroll to green spaces (in 15 min or less) that are not a part of the urban greenery. Therefore, green areas at a distance of 1250 m from the city edge were added to evaluate the accessibility of urban green space.

The following operations were performed to analyse the presence of green spaces in a defined radius compared with residential areas. A layer of "regular points" with a spacing between points of 50 m was developed for a polygon layer of residential areas using research tools in the programme function "Vector". The points covered the city area in both the "west–east" and "north–south" directions with an equal distance of 50 m between the points. A total of 681,738 points made up this layer, of which 55,357 points corresponded to Ufa's residential area. Buffer zones with a radius of 1250 m have been defined around each point. In buffer zones, existing public green spaces were first analysed, followed by planned green spaces, and finally the presence of other protected areas. The multi-story building areas had 21,851 points, while the low-rise building areas had 228 points; buffers within a 400 m and 800 m radius were built around them. Existing and planned public green areas were analysed within the buffer zones.

2.3. A Road-Based Network Analysis

The existing roads and footpaths within Ufa boundaries were downloaded from OpenStreetMap and imported into the GIS project. Additionally, from vector polygons representing the public green spaces, vertices were extracted as a point vector layer. Isochrones for the vertices were constructed using the "Iso-Area as Polygons (from Layer)" tool based on the road network (see for details: https://root676.github.io/IsoAreaAlgs.html (accessed on 15 March 2023)). This tool generates a Triangulated Irregular Network (TIN) interpolation of a point vector layer. The TIN interpolation method creates a surface formed by triangles of nearest neighbour points. Because of TIN interpolation, isochrones are produced with inaccuracies if all vertices are specified at once. Therefore, isochrones were constructed independently for compact groups. Furthermore, isochrones were superimposed on the layer "residential areas" that had previously been created (for calculation using the method of buffering zones). The "zone of 15 min (1250 m) accessibility from public green places on the road network" was established using the tool "Join Attributes by Locations", which allowed us to add characteristics to the layer "residential area with roads". Similar calculations were made to determine the walking accessibility based on other existing green spaces as well as planned public green spaces.

2.4. Assessment of Fragmented Green Spaces

Estimates of green space fragmentation were made for all of the green spaces that were designated on the original map (LULC map). Class 2 "Trees" was chosen, which included all public green areas, both existing and planned, without distinction into parks, squares, etc. After determining how all of the greenery in the city is fragmented, the area of green spaces was measured taking into account the area of individual fragments (5 categories: 0.01–1, 1.1–10, 10–100, 100–1000, and 1000–5000 ha). The availability of green spaces was calculated only for fragments greater than 1 ha; smaller fragments were not taken into account. For each fragment greater than 1 ha, vertex coordinates were found. The "15 min walking distance (1250 m) from green spaces on the road network, considering the fragmentation of green spaces" was calculated using these vertexes.

2.5. Evaluating the Quality of Green Space

The Sentinel-2 mission's multispectral image (the European Space Agency) was used to estimate the NDVI (normalized difference vegetation index) for evaluating the quality of the green areas (for all types of green spaces as follows: existing public green spaces, planned public green spaces, and other existing green spaces). The satellite image was made as part of the Copernicus Global Environmental and Safety Monitoring project (the data are available at: https://scihub.copernicus.eu/dhus/ (accessed on 15 March 2023)). The image was shot on 3 August 2021, with a cloud cover of 2.8%, over the surveyed area—mostly cloudless (snapshot ID: S2A_MSIL2A_20210803T072621_N0301_R049_T40UDF_20210803T103255). The image is processed at the 2A level and contains radiometric, geometric, and atmospheric corrections. NDVI was calculated using the following formula (Equation (1)):

$$NDVI = \frac{NIR - RED}{NIR + RED'}$$
(1)

where NIR denotes the near-infrared spectrum, RED—visible red-light. These channels are designated as Sentinel 2 channels B08 and B04, respectively.

The resulting raster is cropped separately for public green spaces, planned public green spaces, and other green spaces. The SAGA GIS tool (System for Automated Geoscientific Analyses ver. 7.9.1, http://www.saga-gis.org (accessed on 12 March 2023)) was used for creating digital greenery maps and analysing the data. Statistical data for each raster were acquired using the tool "Save Grid Statistics to Table" and a histogram of NDVI value distribution was constructed using the tool "Histogram".

2.6. Finding Key Indicators for Major Russian Cities

Open sources were used to compile key metrics defining Russia's major cities (Table S1). The data were taken from the Unified Interdepartmental Statistical Information System (https://rosstat.gov.ru/emiss (accessed on 20 February 2023)), a repository for official statistical data, assembled by government statistical entities. As part of the creation of the Russian Federation's Open Data Portal (https://data.gov.ru/frontpage?language=en (accessed on 20 February 2023)), these statistics were gathered by the Federal State Statistics Service and then made public by the Russian Federation's Ministry of Digital Development, Communications, and Mass Media. The following metrics were used: population size, total urban land area, number of stationary sources of air pollution, and volume of dangerous compounds released by motor vehicles into the air.

The Federal Service for Supervision of Natural Resources' data, section "information on air protection" (https://rpn.gov.ru/open-service/analytic-data/statistic-reports/airprotect/ (accessed on 20 February 2023)), provided information on pollutant emissions to the air from stationary sources including total emissions and the volume of emissions for specific compounds. Additionally, information was collected from the State Report "On the State of Natural Resources and Environment of the Republic of Bashkortostan" [55].

For comparison, the findings of research by the company "TerraTech" [56], which evaluated the level of greening (percentage of green space by area) in major cities in Russia, were used. The Kanopus-B satellite series, owned by the Russian state-owned satellite constellation, provided the data for this study. The limits of the areas with the densest residential areas, where most people live and spend their time, were used to determine the size of each city's green space. The borders of the densest residential areas were expertly identified (specific boundary definition criteria are not provided). Areas of at least 0.01 ha with tree stands (parks and squares), as well as relatively large courtyard tree clusters, were discovered using a neural network based on space images with a resolution of 2 m per pixel. The total area of green space and its proportion in each city's densest residential areas were estimated.

3. Results

3.1. Characteristics of Urban Green Spaces

Public green spaces (gardens, parks, forestry parks, and squares) cover nearly 1200 ha or 1.6% of the city's land area or 4.6% of the city's greenery. There are 73 existing public landscaping facilities (Table 1). In this way, the administrative districts of Ufa are unequally covered with public green spaces. For instance, in the Sovetsky district, the proportion of green areas in the entire district is 14.5%, in the Oktyabrsky—6.2%, in the

Ordzhonikidzevsky—1.6%, in thr Kalininsky and Kirovsky districts—0.5%–0.6%, and in the Dyomsky and Leninsky districts—0.1%.

			Public Gre				
Districts	Area,	Existing		Planı	ned	Other Existing Green Stands.	Population
Distitus	Kha	Quantity, pcs.	Area, ha	Quantity, pcs.	Area, ha	ha	(2020), K
Dyomsky	5.6	2	6.3	2	152.7	2285.4	80.7
Kalininsky	20.0	10	90.4	6	468.3	7700.2	209.8
Kirovsky	13.1	18	82.2	4	493.6	5196.4	164.2
Leninsky	7.0	4	10.0	9	511.3	1910.8	89.4
Oktyabrsky	9.1	11	561.7	2	41.7	1993.5	250.2
Ordzhonikidzevsky	14.4	11	181.2	-	-	3329.8	168.8
Sovetsky	1.6	17	234.1	-	-	17.9	177.2
Total	70.8	73	1165.9	23	1667.6	22,434.0	1140.3

Table 1. The number of green spaces by administrative districts of Ufa city.

Two green areas occupy a prominent place among the city's green spaces. The first is the South Ural Botanical Garden-Institute (23.7 ha), a federal conservation area. Botanical gardens conduct research in the fields of introduction, genetics, breeding, and ecology to preserve plant biodiversity, as well as scientific activities, education, and popularisation of science [57]. The second object is the Nepeitsevsky arboretum (23.8 ha), a natural monument with republican significance. The Nepeitsevsky arboretum is located in the Ordzhonikidzevsky district of the city and is famed for its collection of tree and shrub species, including introduced species such as white pine, European larch, Gmelin larch, Manchurian nut, Amur cork tree, Siberian pine, etc. Most of the introduced trees and shrubs were planted between 1923 and 1924.

According to current Ufa city regulations [44], the planned public green space is 1.7 thousand ha, most of which already has tree and shrub coverage. The public green space portion will represent 4.0% of the city's total land (if all the design solutions outlined in this regulation are implemented). The largest public green spaces are planned for the districts of Kalininsky (296.8 ha), Kirovsky (239.8 ha and 246.5 ha), and Dyomsky (140.2 ha).

The overall level of greening, considering both public green spaces and all green spaces for city districts, is as follows (Table 2). In three districts of the city, the level of greening exceeds the norm of 40% (Dyomsky, Kalininsky, and Kirovsky); in three others, it is at the intermediate level (Leninsky, Oktyabrsky, and Ordzhonikidzevsky). The lowest level of greening was reported for the Sovetsky district and was below half of the normative values.

Regarding the population's availability of public green spaces, the lowest indicators were observed for the following districts (in ascending order): Dyomsky, Leninsky, Kalininsky, and Kirovsky. Implementing design solutions will increase the availability of public green spaces on average across the city from the current 10.2 to 24.8 m² per person. All green spaces available in the city average are 221.6 m² per person, and through this indicator, all city districts comply with the minimum standard. Adhering to this standard does not ensure that green spaces within districts are accessible to residents.

	Indicators for Urban Districts							City
Standards	Dyomsky	Kalininsky	Kirovsky	Leninsky	Oktyabrsky	Ordzhonikidzevsky	Sovetsky	The Average Value for the City
Percentage of greening, % (standards—40% [58])	43.7	41.3	44.1	34.7	28.5	24.4	15.8	35.5
Per capita availability of public green areas, m ² per man (standards—10 m ² /man [59])	0.8	4.3	5.0	1.1	22.5	10.7	13.2	10.2
Per capita availability of all green spaces, m ² per man (lowest standard—9, optimum—50 m ² per man [9])	302.9	393.7	351.5	272.0	103.8	208.0	14.2	221.6
	Adherence to indicators per district, %							
Availability of public green spaces within a 1250 m radius [60,61]	100	100	100	100	90.9	100	100	96.9
Availability of public green spaces in areas of multi-storey residential areas within a 400 m radius [18]	15.3	27.6	28.8	8.3	49.8	63.7	58.4	32.3
Availability of public green spaces in areas of low-rise residential areas within an 800 m radius [18]	0	9.5	0	0	-	100	-	18.8

Table 2. Conformity of Ufa city greening parameters with normative indicators.

3.2. The NDVI Value of Urban Green Spaces

Public green spaces, such as parks, squares, gardens, etc., are ennobled and equipped recreational areas with a network of roads and footpaths as well as historical, cultural, and ornamental objects. As a result, in the city, they are presented as fragments/areals rather than continuous forest areas. Therefore, the NDVI values of existing public green spaces are quite low compared to other green spaces, averaging 0.75 units with rather wide variances (standard deviation of 0.18) (Table 3, Figure 3). Green spaces placed along major urban roads with high traffic also had low NDVI values. As well as for the greenery in the northern part of the city, where large refineries are located.

Table 3. Statistics of the NDVI values.

			Percentile				
Type of Greenery	Mean	Standard Deviation	5%	25%	50%	75%	95%
Existing public green spaces	0.75	0.18	0.32	0.77	0.82	0.84	0.87
Planned public green spaces	0.79	0.14	0.45	0.80	0.83	0.85	0.88
Other existing green spaces	0.81	0.07	0.70	0.80	0.83	0.85	0.87

In most of the planned public green spaces, tree and shrub cover already exists; however, they have not yet been ennobled, and the walkways have not been covered with asphalt. Therefore, these green areas have a higher average NDVI of 0.79 units, with a standard deviation of 0.14. The greatest NDVI values are found in other existing green spaces, the majority of which are full-fledged forests. These areas have an average NDVI value of 0.81 and a narrow standard deviation range (0.07).

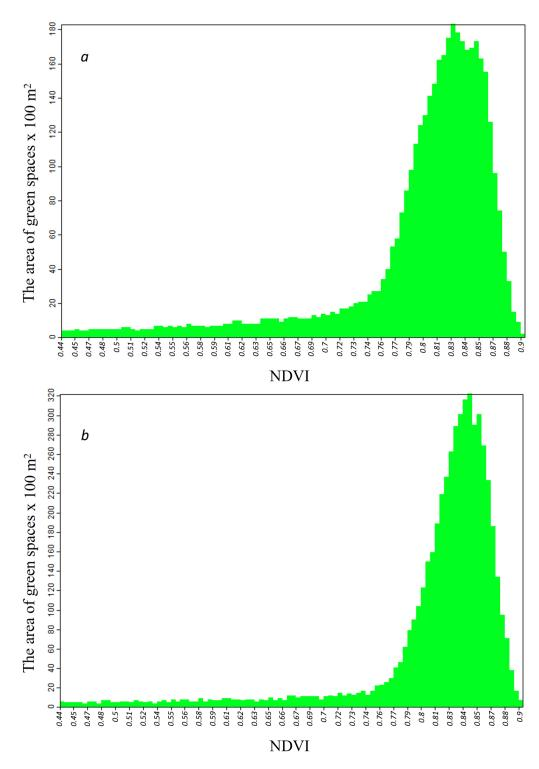


Figure 3. Cont.

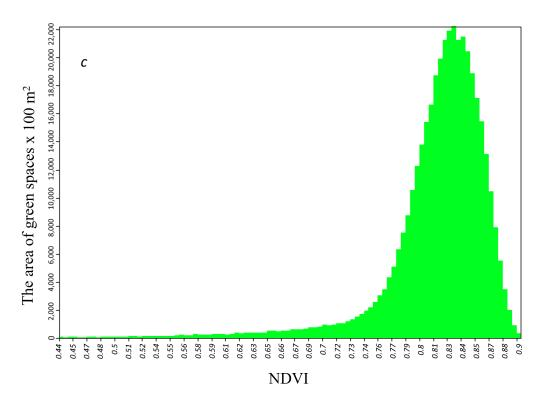


Figure 3. Distribution of NDVI values by greenery type. Map key: (**a**)—existing public green spaces, (**b**)—planned public green spaces, and (**c**)—other existing green spaces.

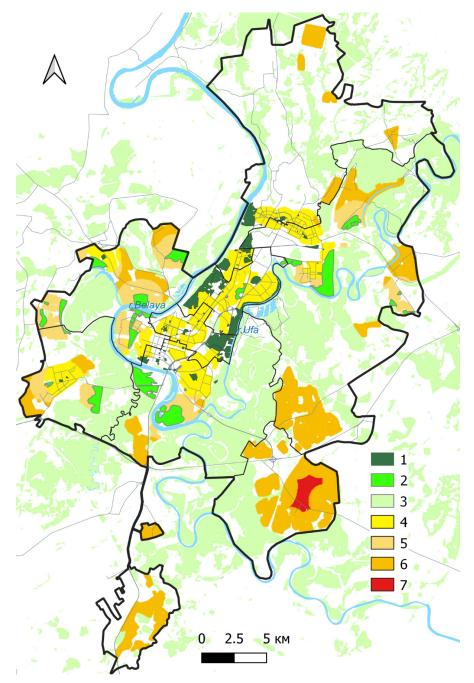
3.3. Green Space Accessibility, Calculated Using the Buffering Zone Method

An analysis of the spatial position/distribution of green spaces and residential areas showed that most of the population (96.9%) in the city's residential areas had access to green spaces within a 15 min walk (1250 m) (Table 4). We may prioritise residential areas depending on the type of greenery they provide access to (Figure 4). Priority should be given to existing public green spaces that can be reached in 15 min by residents from 30.5% of residential areas. The second is the planned public green space that will allow residents of 19.9% of the residential area to access it within a 15 min walk. In the third position are other protecting forest stands. The inhabitants of 46.6% of the residential areas without access to existing or planned public green spaces can reach these areas within 15 min.

	Public	c Green Sp	aces	Not Availability with		
Districts	Existing	Planned	Other	Green Spaces	Total	
Dyomsky	0.49	0.53	0.30	0	1.32	
Kalininsky	0.53	0.66	2.12	0	3.31	
Kirovsky	0.62	0.27	1.12	0	2.01	
Leninsky	0.39	1.30	0.41	0	2.10	
Oktyabrsky	0.94	0.01	1.98	0.43	3.36	
Ordzhonikidzevsky	0.64	0	0.53	0	1.17	
Sovetsky	0.63	0	0	0	0.63	
Total, Kha	4.24	2.77	6.46	0.43	13.90	
Total, %	30.5	19.9	46.5	3.1	100	

Table 4. Residential area size with access to green spaces within a 15 min walk.

Only 3.1% of the residential areas do not have green spaces within 15 min of walking distance. This is the central part of the microdistrict "Nagayevo" of the Oktyabrsky district, which is divided into two residential areas: one that has already been developed and one that is set aside for future expansion. Summarising the results, the World Health



Organization's recommendation that all residents of the city should have green spaces less than a 15 min walk, at almost for the city of Ufa is implemented in practice.

Figure 4. Availability of green spaces within a 15 min walk. Map key: 1—existing public green spaces; 2—planned public green spaces; 3—other existing green spaces. Residential areas with green spaces within a 15 min walk: 4—at the expense of existing public green spaces; 5—at the expense of planned public green spaces; 6—at the expense of other existing green spaces; 7—without green spaces.

Based on the Russian standard [18], residents of multi-story building areas should have access to public green spaces within a 400 m radius (5 min walk). For residents of 32.3% of the territory of multi-story building areas in the Ufa, this standard is matched. Due to planned green spaces, accessibility could increase by 19.4% (Figure 5a). Availability is unequal throughout the city. In the districts of Leninsky and Dyomsky, this standard is achieved for only 8.3% and 15.3% of the territory, respectively. The best indicators are in the Ordzhonikidzevsky (63.7%) and Sovetsky districts (58.4%), as multi-story building areas are situated among the

various landscape recreation facilities. The space allocation for low-rise residential areas in the city is negligible. Low-rise building areas occupy only 4.0% of the city's residential area, and in some districts (e.g., in Oktyabrsky and Sovetsky), there are no such buildings. For residents living in these areas, public green spaces should be within a 10 min walk, i.e., within an 800 m radius. Only 18.8% of the low-rise building areas conform to this standard, and in the case of the planned green spaces, it will rise to 43.4% (Figure 5b).

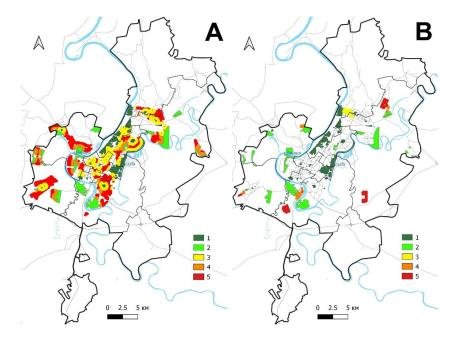


Figure 5. Availability of green spaces: (**A**)—for residents of multi-storey buildings within a 5 min walk, (**B**)—for residents of low-rise buildings within a 10 min walk. Map key: 1—existing public green spaces; 2—planned public green spaces.

Map key (A): 3—multi-story building areas with existing public green spaces within a 5 min walk (within a 400 m radius); 4—multi-story building areas with planned public green spaces within a 5 min walk (within a 400 m radius); 5—multi-story building areas that do not have existing public green spaces within a 5 min walk (within a 400 m radius).

Map key (**B**): 3—low-rise building areas with existing public green spaces within a 10 min walk (within an 800 m radius); 4—low-rise building areas with planned public green spaces within a 10 min walk (within an 800 m radius); 5—low-rise building areas that do not have existing public green spaces within a 10 min walk (within an 800 m radius).

3.4. Green Space Accessibility in Relation to the Road Network

When the road network is considered, the availability of green areas is slightly reduced. In the whole city, citizens in 5.7% of the city's residential areas do not have access to green spaces within a 15 min walk (Table 5). The existing public green areas are accessible in 15 min by roads and trails from 27.3% of the city's residential area. Up to the second priority type of greenery (planned green areas), residents from 16.3% of the city's residential areas have access. The passageway to the third priority type of greenery (other existing green areas) is available from 50.6% of the city's residential areas.

When assessing the availability of green spaces using the buffer zone method, only areas of the Oktyabrsky district's territory were detected, the inhabitants of which had no access to green spaces. Taking into consideration the road network, a small portion of the residential zone is allocated in the three districts (Kalininsky, Dyomsky, and Leninsky), whose residents do not have access to green areas (Figure 6). The Oktyabrsky residential area has the worst lack of access to green spaces within a 15 min walk when considering the road network (0.51 thousand ha of the residential area).

_

		Public Green Spa	aces	Not Availability with Green	Total
Exis	Districts	Existing Planned	Other	Spaces	
0.	Dyomsky	0.39 0.44	0.44	0.05	1.32
0.	Kalininsky	0.47 0.54	2.11	0.19	3.31
0.	Kirovsky	0.56 0.22	1.23	0	2.01
0.	Leninsky	0.25 1.06	0.75	0.04	2.10
0.	Oktyabrsky	0.94 0.01	1.90	0.51	3.36
0.	Ordzhonikidzevsky	0.62 0	0.55	0	1.17
0.	Sovetsky	0.57 0	0.06	0	0.63
3.	Total, Kha	3.80 2.27	7.04	0.79	13.90
22	Total, %	27.3 16.3	50.6	5.7	100
3.	Total, Kha	3.80 2.27	7.04	0.79	

Table 5. Residential area size with access to green spaces within a 15 min walk in relation to the road network.

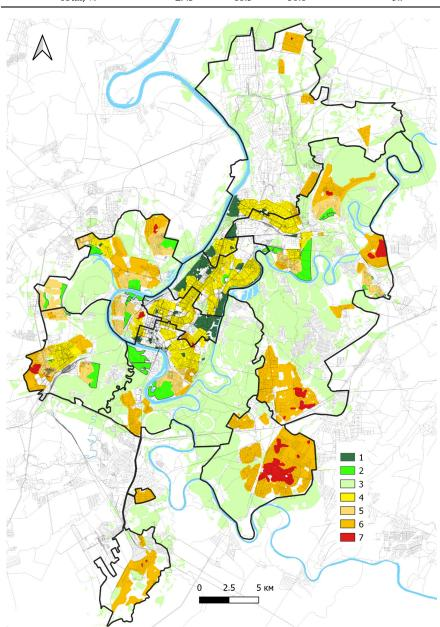


Figure 6. Availability of green spaces within a 15 min walk in relation to the road network. Map key: 1—existing public green spaces; 2—planned public green spaces; 3—other existing green spaces. Residential areas with green spaces within a 15 min walk: 4—at the expense of existing public green spaces; 5—at the expense of planned public green spaces; 6—at the expense of other existing green spaces; 7—without green spaces.

3.5. Green Space Accessibility, Taking into Account the Fragmented Greenery

The analysis of greenery fragmentation revealed that most green spaces within the residential area are less than one ha in size (Table 6). In most situations, large fragments/areas are located on the periphery of the city.

Fragment area, ha	Quantity, pcs.	Total Fragment area, ha	Share of Total Fragments, %	Share of Fragment Areas, %	Sum of Perimeters, m	Edge Density *, m/ha
0.01–1	771	107.2	70.7	0.4	124,860	2526.9
1.1-10	197	670.2	18	2.6	236,217	420.5
10-100	99	3375.3	9.1	13.4	445,483	155.8
100-1000	20	6633.3	1.8	26.3	472,866	80.2
1000-5000	4	14,454.4	0.4	57.3	681,082	47.5
Total	1091	25,240.4	100	100	1,960,508	1877.5
			1		(1	

Table 6. Green space fragmentation inside the city.

* Edge density-the average value ratio of perimeter to fragment size, m/ha.

Taking the road network into consideration and the fact that the relaxation of inhabitants, the continuous fragments of green space of at least one ha in size are necessary, only 85.9% of the residential area is covered by all types of green space (Table 7). The percentage of residential areas where inhabitants cannot reach green spaces within a 15 min walk rises to 14.1%.

Table 7. Residential area size with access to green spaces within a 15 min walk in relation to the road network and the fragmentation of greenery.

Districts	Availability with Green Spaces	Not Availability with Green Spaces	Total
Dyomsky	1.25	0.07	1.32
Kalininsky	2.81	0.50	3.31
Kirovsky	1.84	0.17	2.01
Leninsky	2.02	0.08	2.10
Oktyabrsky	2.66	0.70	3.36
Ordzhonikidzevsky	1.00	0.17	1.17
Sovetsky	0.36	0.27	0.63
Total, Kha	11.94	1.96	13.90
Total, %	85.9	14.1	100

Although the city has a significant number of squares and parks, the amount of greenery in most of them is less than one ha. As a result, there is a percentage rise in residential areas where inhabitants cannot reach a green space within 15 min (Figure 7). Residents of the city are less able to access green areas, and this trend is most pronounced in the city's northern (Ordzhonikidzevsky and Kalininsky) and centre historical (Sovetsky) districts. The Oktyabrsky district has the largest share of residential areas, whose citizens do not have access to green spaces. Although there are rather large leisure parks, such as the park "Kashkadan", which has an area of 34.5 ha, all of its green space is smaller than one ha.

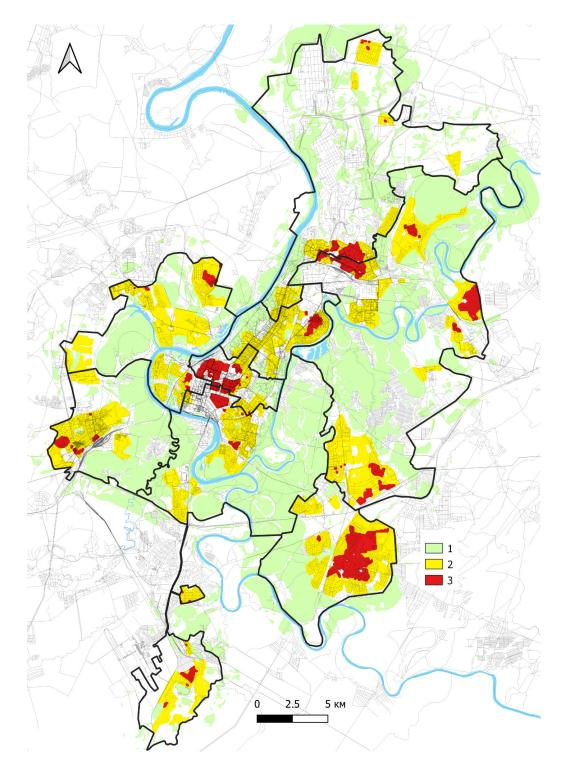


Figure 7. Availability of green spaces within a 15 min walk in relation to the road network and the fragmentation of greenery. Map key: 1—green space larger than 1 ha, 2—residential areas with green spaces within a 15 min walk, and 3—residential areas without green spaces.

4. Discussion

Estimating the number of green stands involves rationing these. The London Department for Communities and Local Government has set a standard of 40% green infrastructure as a percentage of the city's total land [58,61]. However, the notion of green infrastructure goes beyond green spaces. For instance, according to the European Commission for Environmental Protection, green infrastructure is a strategic network of natural and

"seminatural" complexes combined with all environmental features capable of delivering a wide range of ecosystem services. Its components include territories within protected areas and their buffers, sustainable ecosystems beyond protected areas, natural complexes able to serve as ecological corridors, restored habitats, artificial transitions, urban landscaping features (parks, green walls and roofs, watertight sidewalks), and aquatic areas to help sustain priority ecosystems [62].

In Russia until 2016, there was a rule that set the norm of green spaces for various purposes at least 40% within the boundaries of urban development and not less than 25% within the limits of the residential sector [63]. These recommendations are not included in the updated version of the standard [59]. In Russia, the area of public green spaces is regulated legislatively. Thus, for the largest and large cities, this area should be at least 10 m² per person, and in the residential areas of those cities, it should be at least 6 m². Large forest parks equal to or greater than 0.5 km in width must represent at least 10% of the public green space. In addition, public green spaces must be designed and equipped with small architectural forms such as fountains and pools, stairs, ramps, retaining walls, pavilions, and lamps [59]. It should be noted that in general Russia is the largest forested (56 m² per capita) country in the world; thus, the initial conditions of existing or future city greenery were/will be favourable.

The World Health Organization recommends the minimum availability of green space per inhabitant to -9 m^2 per person and the ideal -50 m^2 per person [9]. Each city resident should have a green space within a 15 min walk [60,61]. The 15 min walking distance to green areas has also been defined as an indicator of urban environmental quality at the European level. In most European cities, over half of the population has access to green spaces following this criterion [64].

In parallel, European cities have standards for providing and making green spaces accessible. For example, in Germany: in Berlin, it is -6 m^2 , in Leipzig, it is -10 m^2 per person. The Senate Department for Urban Development and Environment (Berlin) recommends that every resident should have access to a green area of at least 0.5 ha at a distance of 500 m [65]. The Dutch project "Guide to the Green City" recommends that each household is less than 500 m from the green area [66]. In the Belgian city of Ghent, each resident must have a public green area of at least 10 m² less than 400 m from the house [67]. In the United Kingdom, criteria relating to the size and distance of public green spaces have been established regarding their attraction to residents and biodiversity conservation. Based on the established criteria, no one resident should live over 300 m from the nearest natural green area of at least 2 ha; less than 2 km from the house, there should be at least one approachable area of 20 ha of green space; within 5 km, there should be an accessible area of 100 ha; within a 10 km radius, there should be an accessible area of 500 ha. Local protected areas should also be at least 1 ha per 1000 inhabitants [68–70]. The amount of public green space that residents wish to visit regularly should be at least 2 ha. These small green spaces can be more attractive if they are connected through walkways [71].

In Russia, following existing law, urban residents should have access to green spaces, considering the number of stories of urban development. Analysis of the structure of urban land has shown that 35% of Ufa's territory comprises green areas. The calculated 35.5% of Ufa City's total area that is made up of green space is broadly comparable with another study [56]. These statistics show that Ufa is one of the greenest Russian millionaire-cities, with green space making up 30.9% of the densest residential areas. Only the cities of Perm (where green space makes up 35.9% of the urban area) and Yekaterinburg (with an index of 31.0%) are somewhat superior to Ufa in this parameter [72]. The details of estimating the extent of the city may be used to explain why our data and the "TerraTech" survey data differ (35.5% versus 30.9%). The Dyomsky district, which makes up approximately 8% of the city's total size, and several comparatively significant urban microdistricts (Zaton, Shaksha, and others) that are located relatively distant from the city's centre territory were excluded from the "TerraTech" research, which only considered the densest residential areas.

In Ufa, three sizable refineries have been built and are now in operation: the Ufa oil refinery in 1937, the Novo-Ufa oil refinery in 1951, and the Ufa oil refinery named after the XXII Congress in 1954. Refineries had to be built because of the 1930s Volga-Urals oil field's discovery of sizable oil reserves near the city of Ishimbay (~150 km from Ufa) [73]. These enterprises have an annual raw material processing capability of up to 23.5 million tonnes of oil [74]. A huge number of pollutants are released into the city's atmosphere because of extensive oil refining. The city of Ufa ranks the top among Russian cities' millionaires in terms of emissions from stationary sources (Table S1). Ufa also ranked top in terms of emissions per stationary source and emissions per unit area of the city (per densest residential area). Three refineries produce 76.9% of all air emissions from stationary sources in the city of Ufa [55]. Sulphur dioxide (33,466 tonnes, 24.5% of all emissions) and volatile organic compounds (70,995 tonnes, 51.9% of all emissions) account for most air emissions [75].

The green spaces in the city of Ufa are negatively impacted by considerable toxicant emissions. Most urban tree plantings are currently in a depressed state. Deciduous green plantations, particularly poplar [76], birch [77], and linden stands [78], are the most depressed. According to estimates, the condition of coniferous trees in the city is likewise generally poor [79].

The walking accessibility of green spaces varies significantly in large cities. Residents do not have sufficient access to green spaces, according to studies conducted in major Chinese cities, including Shanghai [80], Beijing [81], Hangzhou [82], Shenzhen [83], and Wuhan [84]. According to a 2011 study of 7036 participants in 148 cities across 30 provinces of China, 47.45% of urban residents resided within 500 m and 77.28% within 1 km of green spaces [20]. For ten urbanised areas in the US, an unbalanced spatial distribution of green spaces and their asymmetric distribution has been determined [85]. Only a tiny percentage of residents had extremely high levels of access to green spaces, and the unequal distribution of these areas was mostly related to conventional socioeconomic divisions. A study based on The Trust for Public Land's [86] data also uncovered significant disparities in the quality and accessibility of urban park systems in 99 of the top 100 most populated US cities. The socioeconomic status and ethnic composition of cities are the key factors influencing these discrepancies [87].

The availability of green spaces for urban residents is inconsistent, according to a meta-analysis of 299 EU cities' green areas [19]. Low forest cover and the history of these towns may both be used to explain why southern European cities have a lower than average availability of green space. Due to the significant amount of wooded land and Northern Europeans' positive attitude towards urban living, which appreciated the presence of trees nearby, the availability of green space in Northern European cities was higher than usual. Historical disparities in green space accessibility, such as those found in post-socialist cities, are more closely associated with highly segregated regions with concentrations of urban poor and new upscale housing construction [88]. Additionally, urban expansion decreases the availability of green space since it is linked to the destruction of vegetation brought on by new construction [21]. Such deforestation could lead to the development of soil degradation processes. For example, research conducted in Ufimsky district (adjacent to Ufa city) showed that only forested areas protect soil from erosion (runoff and soil loss), regardless of intensive rainfall or snowmelt [89].

Is it feasible to design a 15 min city where all urban infrastructure, including green areas, is accessible to all citizen groups [90] regardless of where they live in the city? For the most part, local officials should not have too much trouble creating "new" infrastructure. It is possible to build new retails, transportation hubs, and other municipal infrastructure without drastically altering the urban layout of a specific city area. However, several issues make it difficult to create additional green spaces in cities. The first requirement for creating green spaces is the availability of sizable areas free of urban development. This is a serious restriction since urban land is expensive. Second, due to the lengthy growth of trees [91], it takes a while to create green spaces. The abundance of green spaces and

their accessibility to urban residents are also greatly influenced by the city's location, its proximity to a particular type of terrestrial ecosystem and relief. The dispersion of urban development and the urban environment's structure, as well as the city's history, are all equally crucial factors.

In comparative studies on urban greening and the availability of green spaces, the following research limitations should be taken into account. This is a potential change of regulatory laws, city boundaries, the evolution of buildings (construction/demolition), and greenery (aging, cutting down, and planting), using (and its availability) data (city documentation, remote sensing data (RSD), etc) and software. For example, the limitations related to software. Many GIS programmes are utilised in scientific research and are available as both freeware and commercial software [92]. For our study, we used GIS (QGIS software, ver. 3.16.10-Hannover) that was available under an open-source licence. Algorithms and procedures for creating a GIS project will vary when using programmes other than those we use. The usage of open access maps and documents is an extra limitation. Finding publicly accessible urban planning materials is a limitation in this instance. Regional limits on the placement of material in open access (legislative restrictions [93]) may be a limitation for the city of Ufa and the country as a whole (the other Russian cities). We based the findings on publicly available urban planning materials. Language features also limit the options for exploring and utilising documents (finding information and translating it from Russian to English).

The limitations related to RSD. The seasons (autumn–winter and spring–summer) are the main limitation in this situation. The summer season (June–August), when green space growth is at its peak, is the only time when satellite images that may be utilised for analysis should be taken. Furthermore, satellite photos with the least amount of cloud cover must be chosen, which limits the search for usable space data for analysis. Another limitation factor is availability (open access) and quality/resolution of RSD; most probably that use of unmanned aerial vehicles (UAV) and special tool scanning (e.g., LiDAR) could provide a rapid/actual data acquisition with high quality. However, in this case, the size of the analysed city/area could be faced as an extra limitation.

Most green spaces in Ufa are in suburban areas. The sufficiency of residents with all types of green spaces, both in the city and in administrative districts, complies with existing standards. However, it is worth noting that the availability of public green spaces in some districts of the city is below the standard of 10 m² per person. In most cases, residents cannot access public green spaces within 400 m of multi-story residential areas and low-rise residential areas within 800 m. If all green areas are considered, accessibility is guaranteed within a 15 min walk. However, in reality, some of the available green areas may have natural or artificial barriers or limited usage. Consequently, further research should focus on assessing the true availability of green spaces for urban residents.

5. Conclusions

If we consider all the greenery of the city, including not only forests, forest parks, gardens, and squares but also interdistrict stands, limited use, and for special purposes, situated in the territories of hospitals, schools, industrial companies, allotments and backyards, as well as the territory of sanitary and protective areas, graveyards, and tree nurseries, then the city of Ufa is rightfully regarded as one of the greenest cities in Russia. Greenery occupies approximately 35% of the city area, but most of it is located outside the city centre. Less than 5% of the land is a public green space and is unequally distributed among the city's administrative districts. Taking into consideration the road and pathway network as well as the fragmented greenery, the inhabitants of 14.1% of Ufa's residential areas have no access to green spaces (greater than one ha) within a 15 min walk. Recreation facilities are primarily located in the downtown area.

Municipalities must consider the existence of green spaces while developing urban infrastructure and building new residential neighbourhoods. Ideal city planning—when any area allotting for creating green spaces, construction of infrastructure, and residential areas is considered complex. In Ufa city, land-use planning documents show that additional public green space is being envisaged in the northeastern, southern, southwestern, and western parts of the city.

Cities are changing continually, new residential areas are being created (in some cases old areas/buildings are abandoned/demolished), and new green spaces need to be designed, old—renovated. Laws, regulations, and standards for urban and landscape planning are also evolving. Therefore, the monitoring of green space availability in cities and policy issues related to it are needed.

Thus, the qualitative, quantitative, and spatial indicators of urban greenery considered not only provide a mean characterisation of the city's greenness, which is generally optimistic, but also deepen the study of the structure of green spaces and identify places where there are not enough green spaces and where activities are required to create green spaces.

Supplementary Materials: The following supporting information can be downloaded at: https: //www.mdpi.com/article/10.3390/f14071297/s1, Table S1: The key indicators characterising major Russian cities (with a population of more than one million).

Author Contributions: Conceptualization, I.R. and G.Z.; methodology, I.R., G.Z. and Z.R.; software, I.R. and Z.R.; validation, I.R., Z.R. and A.D.; formal analysis, Z.R. and A.D.; investigation, I.R., G.Z., Z.R., A.D., M.K. and G.G.; resources, A.D.; data curation, A.D. and G.G.; writing—original draft preparation, I.R. and G.Z.; writing—review and editing, I.R., M.K. and G.Z.; visualization, G.G.; supervision, I.R. and G.Z.; project administration, I.R. and G.Z.; funding acquisition, G.Z. All authors have read and agreed to the published version of the manuscript.

Funding: This work is a part of the research project of the Ufa Institute of Biology, Ufa Federal Research Centre, Russian Academy of Sciences, Russia (the Ministry of Science and Higher Education of the Russian Federation, grant no. 123020700152-5 (FMRS-2023-0008)).

Data Availability Statement: Data available upon request.

Conflicts of Interest: The authors declare no conflict of interest.

References

- 1. Ma, B.; Zhou, T.; Lei, S.; Wen, Y.; Htun, T.T. Effects of urban green spaces on residents' well-being. *Environ. Dev. Sustain.* 2019, 21, 2793–2809. [CrossRef]
- Vidal, D.G.; Dias, R.C.; Teixeiram, C.P.; Fernandes, C.O.; Filho, W.L.; Barros, N.; Maia, R.L. Clustering public urban green spaces through ecosystem services potential: A typology proposal for place-based interventions. *Environ. Sci. Policy* 2022, 132, 262–272. [CrossRef]
- 3. Hansen, R.; Rall, E.; Chapman, E.; Rolf, W.; Pauleit, S. *Urban Green Infrastructure Planning: A Guide for Practitioners*; Green Surge: Munich, Germany, 2017.
- 4. Tzoulas, K.; Korpela, K.; Venn, S.; Yli-Pelkonen, V.; Kaźmierczak, A.; Niemela, J.; James, P. Promoting ecosystem and human health in urban areas using Green Infrastructure: A literature review. *Landsc. Urban Plan.* **2007**, *81*, 167–178. [CrossRef]
- 5. Nowak, D.J.; Hirabayashi, S.; Doyle, M.; McGovern, M.; Pasher, J. Air pollution removal by urban forests in Canada and its effect on air quality and human health. *Urban For. Urban Green.* **2018**, *29*, 40–48. [CrossRef]
- 6. Schindler, M.; Le Texier, M.; Caruso, G. How far do people travel to use urban green space? A comparison of three European cities. *Appl. Geogr.* 2022, 141, 102673. [CrossRef]
- 7. Economist Intelligence Unit. *European Green City Index: Assessing the Environmental Impact of Europe's Major Cities;* Siemens AG: Munich, Germany, 2009.
- Rakhmatullina, I.R.; Rakhmatullin, Z.Z.; Kulagin, A.Y. Remote monitoring of green plants of Ufa in 1988-2018. RUDN J. Ecol. Life Saf. Sect. Ecol. 2020, 28, 263–274. [CrossRef]
- Urban Green Spaces and Health. A Review of Evidence; World Health Organization (WHO) Regional Office for Europe: Copenhagen, Denmark, 2016. Available online: https://apps.who.int/iris/handle/10665/345751 (accessed on 5 January 2023).
- 10. Thompson, G. (Ed.) Nature Nearby: Accessible Natural Greenspace Guidance; Natural England: Sheffield, UK, 2010.
- 11. Tarzia, V. (Ed.) *European Common Indicators: Towards a Local Sustainability Profile;* Ambiente Italia Research Institute: Milano, Italy, 2003.
- 12. Planning Guidance of 15-Minute Community-Life Circle: Planning and Construction Guidance, Action Guidelines; Shanghai Urban Planning and Land Resources Administration: Shanghai, China, 2016. (In Chinese)
- Hou, L.; Liu, Y. Life circle construction in China under the idea of collaborative governance: A comparative study of Beijing, Shanghai and Guangzhou. *Geogr. Rev. Jpn. Ser. B* 2017, 90, 2–16. [CrossRef]

- 14. Wu, H.; Wang, L.; Zhang, Z.; Gao, J. Analysis and optimization of 15-minute community life circle based on supply and demand matching: A case study of Shanghai. *PLoS ONE* **2021**, *16*, e0256904. [CrossRef]
- Green and Thriving Neighbourhoods: A Pathway to Net Zero, Featuring the '15-Minute City'. C40 Cities and Arup Group Guidebook. 2021. Available online: https://www.c40.org/wp-content/uploads/2021/10/C40-Arup-GTN-Guidebook_2021.pdf (accessed on 15 January 2023).
- Influence of Covid-19 on China's Urban Planning and Design Regulations: A Systematic Review of Recent Policy and Regulatory Changes; World Bank: Washington, DC, USA, 2021. Available online: https://openknowledge.worldbank.org/handle/10986/37738 (accessed on 15 January 2023).
- Luo, J.; Zhai, S.; Song, G.; He, X.; Song, H.; Chen, J.; Liu, H.; Feng, Y. Assessing inequity in green space exposure toward a "15-minute city" in Zhengzhou, China: Using deep learning and urban big data. *Int. J. Environ. Health Res.* 2022, 19, 5798. [CrossRef] [PubMed]
- Ministry of Construction and Housing and Communal Services of the Russian Federation. Territories of Urban and Rural Settlements. Rules of Planning, Construction and Improvement of Residential Micro-Regions. Code of Practice 476.1325800.2020; Ministry of Construction and Housing and Communal Services of the Russian Federation: Moscow, Russia, 2020. (In Russian)
- 19. Kabisch, N.; Strohbach, M.; Haase, D.; Kronenberg, J. Urban green space availability in European cities. *Ecol. Indic.* **2016**, *70*, 586–596. [CrossRef]
- Wu, L.; Kim, S.K.; Lin, C. Socioeconomic groups and their green spaces availability in urban areas of China: A distributional justice perspective. *Environ. Sci. Policy* 2022, 131, 26–35. [CrossRef]
- Xu, C.; Haase, D.; Pauleit, S. The impact of different urban dynamics on green space availability: A multiple scenario modeling approach for the region of Munich, Germany. *Ecol. Indic.* 2018, 93, 1–12. [CrossRef]
- 22. Shen, Y.; Sun, F.; Che, Y. Public green spaces and human wellbeing: Mapping the spatial inequity and mismatching status of public green space in the Central City of Shanghai. *Urban For. Urban Green.* **2017**, *27*, 59–68. [CrossRef]
- Grunewald, K.; Richter, B.; Behnisch, M. Multi-Indicator Approach for characterising urban green space provision at city and city-district level in Germany. Int. J. Environ. Res. Public Health 2019, 16, 2300. [CrossRef] [PubMed]
- Liu, J.; Zhang, L.; Zhang, Q.; Li, C.; Zhang, G.; Wang, Y. Spatiotemporal evolution differences of urban green space: A comparative case study of Shanghai and Xuchang in China. *Land Use Policy* 2022, *112*, 105824. [CrossRef]
- 25. Roodsari, E.N.; Hoseini, P. An assessment of the correlation between urban green space supply and socio-economic disparities of Tehran districts—Iran. *Environ. Dev. Sustain.* **2022**, *24*, 12867–12882. [CrossRef]
- 26. Oldfield, J.; Shaw, D. The Development of Russian Environmental Thought: Scientific and Geographical Perspectives on the Natural Environment; Routledge: London, UK, 2015.
- Graybill, J.K.; Dixon, M. Cities of Russia: Chapter 6. In *Cities of the World: Regional Patterns and Urban Environments*, 6th ed.; Brunn, D., Graybill, J.K., Hays-Mitchell, M., Zeigler, D.J., Eds.; Rowman and Littlefield: Lanham, MD, USA, 2016; pp. 232–275.
- Dushkova, D.; Ignatieva, M.; Hughes, M.; Konstantinova, A.; Vasenev, V.; Dovletyarova, E. Human dimensions of urban blue and green infrastructure during a pandemic. Case study of Moscow (Russia) and Perth (Australia). *Sustainability* 2021, 13, 4148. [CrossRef]
- Haase, D.; Dushkova, D.; Haase, A.; Kronenberg, J. Green infrastructure in post-socialist cities. Evidence and experiences from Eastern Germany, Poland and Russia. In *Post-Socialist Urban Infrastructures*; Tuvikene, T., Sgibnev, W., Neugebauer, C.S., Eds.; Routledge: London, UK, 2019; Volume 1, pp. 105–124, ISBN 978-08-153-9265-1.
- Kuklina, V.; Sizov, O.; Fedorov, R. Green Spaces as an Indicator of Urban Sustainability in the Arctic Cities: Case of Nadym. *Polar Sci.* 2021, 29, 100672. [CrossRef]
- 31. Danilina, N.; Tsurenkova, K.; Berkovich, V. Evaluating urban green public spaces: The case study of Krasnodar region cities, Russia. *Sustainability* **2021**, *13*, 14059. [CrossRef]
- Tretyakova, I.N.; Noskova, N.E. Scotch pine pollen under conditions of environmental stress. *Rus. J. Ecol.* 2004, 35, 20–26. [CrossRef]
- Popovicheva, O.; Kistler, M.; Kireeva, E.; Persiantseva, N.; Timofeev, M.; Kopeikin, V.; Kasper-Giebl, A. Physicochemical characterization of smoke aerosol during large-scale wildfires: Extreme event of August 2010 in Moscow. *Atmos. Environ.* 2014, 96, 405–414. [CrossRef]
- Kukarskih, V.V.; Devi, N.M.; Bubnov, M.O.; Komarova, A.V.; Agafonov, L.I. Radial growth of Scots pine in urban and rural populations of Ekaterinburg Megalopolis. *Dendrochronologia* 2022, 74, 125974. [CrossRef]
- 35. Veselkin, D.V. Urbanization increases the range, but not the depth, of forest edge influences on *Pinus sylvestris* bark pH. *Urban For. Urban Green.* **2023**, *79*, 127819. [CrossRef]
- Blonskaya, L.N.; Zotova, N.A. Range of wood vegetation in the balance of territories for different purposes in UFA. *Vestnik BSAU* 2014, 1, 80–82. (In Russian)
- Muftakhova, S.I.; Blonskaya, L.N.; Sabirzyanov, I.G.; Konashova, S.I.; Timeryanov, A. Age dynamics of growth and development of *Populus pyramidalis* in city planting. *Int. J. Environ. Stud.* 2020, 78, 77–86. [CrossRef]
- Iskhakov, F.F.; Serova, O.V.; Adigamova, A.A.; Timirshina, K.E. The ecological state of the recreational areas in Ufa. Proc. RAS Ufa Sci. Cent. 2017, 4-1, 42–45. (In Russian)
- 39. Zaitsev, G.A.; Kulagin, A.Y. Scots Pine and Petrochemical Pollution: Dendro-Ecological Characteristics, Adaptive Potential and Use; Nauka: Moscow, Russia, 2006. (In Russian)

- 40. List of Cultural Heritage Sites (Buildings, Constructions, etc.) of Federal Significance on the Territory of the Republic of Bashkortostan Included in the Unified State Register of Cultural Heritage Objects (Historical and Cultural Monuments) of the Peoples of the Russian Federation on 1 February 2020. Available online: https://okn.bashkortostan.ru/upload/uf/2aa/OKN_ FZ_na_01.02.2020.pdf (accessed on 17 January 2023). (In Russian)
- 41. List of Cultural Heritage Sites (Buildings, Constructions, etc.) of Regional Significance on the Territory of the Republic of Bashkortostan Included in the Unified State Register of Cultural Heritage Objects (Historical and Cultural Monuments) of the Peoples of the Russian Federation on 1 February 2020. Available online: https://okn.bashkortostan.ru/upload/uf/ad8/OKN_ RZ_na_01.02.2020.pdf (accessed on 17 January 2023). (In Russian)
- Pietrzyk-Kaszyńska, A.; Czepkiewicz, M.; Kronenberg, J. Eliciting non-monetary values of formal and informal urban green spaces using public participation GIS. *Landsc. Urban Plan.* 2017, 160, 85–95. [CrossRef]
- 43. Stessens, P.; Canters, F.; Huysmans, M.; Khan, A.Z. Urban green space qualities: An integrated approach towards GIS-based assessment reflecting user perception. *Land Use Policy* **2020**, *91*, 104319. [CrossRef]
- 44. Land Use and Development of the City of Ufa of the Republic of Bashkortostan. Decision of the Council of the City District of Ufa of the Republic of Bashkortostan from 22 August 2008, no 7/4, as amended by the Decision of 23 December 2020, no 72/8. Available online: https://gorsovet-ufa.ru/upload/iblock/570/5704c20b633f8c2759aa1d8a60e5d123.doc (accessed on 20 January 2023). (In Russian)
- 45. Neuenschwander, N.; Wissen Hayek, U.; Grêt-Regamey, A. Integrating an urban green space typology into procedural 3D visualization for collaborative planning. *Comput. Environ. Urban Syst.* **2014**, *48*, 99–110. [CrossRef]
- 46. Liu, O.Y.; Russo, A. Assessing the contribution of urban green spaces in green infrastructure strategy planning for urban ecosystem conditions and services. *Sustain. Cities Soc.* **2021**, *68*, 102772. [CrossRef]
- 47. Map of City Planning Zones of the Territory of the Ufa City Urban District of the Republic of Bashkortostan. Associated document with Land Use and Development of the City of Ufa of the Republic of Bashkortostan (Decision of the Council of the City District of Ufa of the Republic of Bashkortostan from 22 August 2008, no 7/4, as Amended by the Decision of 23 December 2020, no 72/8). Available online: https://ufacity.info/guaig/documents/Genplan/Генплан_Решение_Прил2.pdf (accessed on 20 January 2023). (In Russian)
- Town Planning Code of Russia. Dated 29 December 2004, N 190-FZ (as Amended and Added, Entered into Force on 11 January 2023. Available online: http://www.consultant.ru/document/cons_doc_LAW_51040/ (accessed on 17 January 2023). (In Russian)
- Fitzpatrick, K.; Brewer, M.A.; Turner, S. Another look at pedestrian walking speed. *Transp. Res. Rec. J. Transp. Res. Board* 2006, 1982, 21–29. (In Russian) [CrossRef]
- Schimpl, M.; Moore, C.; Lederer, C.; Neuhaus, A.; Sambrook, J.; Danesh, J.; Ouwehand, W.; Daumer, M. Association between walking speed and age in healthy, free-living individuals using mobile accelerometry—A cross-sectional study. *PLoS ONE* 2011, 6, e23299. [CrossRef]
- 51. Toda, H.; Maruyama, T.; Tada, M. Indoor vs. outdoor walking: Does it make any difference in joint angle depending on road surface? *Front. Sports Act. Living* **2020**, *2*, 119. [CrossRef]
- Murtagh, E.M.; Mair, J.L.; Aguiar, E.; Tudor-Locke, C.; Murphy, M.H. Outdoor walking speeds of apparently healthy adults: A systematic review and meta-analysis. Sports Med. 2020, 51, 125–141. [CrossRef]
- 53. Franěk, M.; Režný, L. Environmental features influence walking speed: The effect of urban greenery. Land 2021, 10, 459. [CrossRef]
- 54. Fossum, M.; Ryeng, E.O. The walking speed of pedestrians on various pavement surface conditions during winter. *Transp. Res. D Transp. Environ.* **2021**, *97*, 102934. [CrossRef]
- 55. State Report "On the State of Natural Resources and Environment of the Republic of Bashkortostan in 2021"; Ministry of Environmental Management and Ecology of the Republic of Bashkortostan: Ufa, Russia, 2022. (In Russian)
- Sixteen Green Megalopolises. Available online: https://geonovosti.terratech.ru/upload/iblock/6d0/5ltmgea44amz9ck12bu3t6 wyh42xiw1e.pdf (accessed on 6 January 2023). (In Russian)
- 57. Reut, A.A. Scientific, educational and educational activities of the Southern Ural Botanical Garden-Institute UFRC RAS. *Hortus Botanicus* **2018**, *13*, 754–758. [CrossRef]
- Planning Policy Statement: Eco-towns. A Supplement to Planning Policy Statement 1. Department for Communities and Local Government: London, UK, 2009. Available online: http://www.communities.gov.uk/publications/planningandbuilding/ppsecotowns (accessed on 23 January 2023).
- 59. Urban Development. *Urban and Rural Planning and Development. Code of Practice* 42.13330.2016; Ministry of Construction and Housing and Communal Services of the Russian Federation: Moscow, Russia, 2016. (In Russian)
- Health Indicators of Sustainable Cities in the Context of the Rio+20 UN Conference on Sustainable Development. World Health Organization (WHO). 2012. Available online: https://cdn.who.int/media/docs/default-source/environment-climate-changeand-health/sustainable-development-indicator-cities.pdf (accessed on 17 January 2023).
- 61. Klimanova, O.A.; Kolbovsky, E.Y.; Illarionova, O.A. *Green City Infrastructure: State Assessment and Development Design*; KMK Scientific Publications Association: Moscow, Russia, 2020. (In Russian)
- Spatial Analysis of Green Infrastructure in Europe. European Environment Agency (EEA) Technical report 2/2014; Publications Office of the European Union: Luxembourg, 2014. Available online: https://www.eea.europa.eu/publications/spatial-analysis-ofgreen-infrastructure (accessed on 20 January 2023).

- 63. Urban Planning. *Planning and Development of Urban and Rural Areas. Code of Practice* 2.07.01-89; Ministry of Construction and Housing and Communal Services of the Russian Federation: Moscow, Russia, 1989. (In Russian)
- Stanners, D.; Bourdeau, P. Europe's Environment: The Dobris Assessment; Office for Official Publications of the European Communities: Copenhagen, Denmark, 1995.
- Availability of Public, Near-residential Green Spaces. Senate Department for Urban Development and the Environment: Berlin, Germany. 2012. Available online: https://www.berlin.de/umweltatlas/en/land-use/public-green-spaces/2012/summary/ (accessed on 20 January 2023).
- 66. Roo, M.; Kuypers, V.H.M.; Lenzholzer, S. *The Green City Guidelines: Techniques for a Healthy Liveable City*; The Green City: Wageningen, The Netherlands, 2011.
- 67. Van Herzele, A.; Wiedemann, T. A monitoring tool for the provision of accessible and attractive urban green spaces. *Landsc. Urban Plan.* **2003**, *63*, 109–126. [CrossRef]
- 68. Box, J.; Harrison, C. Natural spaces in urban places. Town Ctry. Plan. 1993, 62, 231–235.
- 69. Harrison, C.; Burgess, J.; Milward, A.; Dawe, G. Accessible Natural Greenspace in Towns and Cities: A Review of Appropriate Size and Distance Criteria; English Nature Research Reports: Peterborough, UK, 1995.
- Pauleit, S.; Slinn, P.; Handley, J.; Lindley, S. Promoting the natural greenstructure of towns and cities: English nature's accessible natural greenspace standards model. *Built Environ* 2003, 29, 157–170. [CrossRef]
- Coles, R.; Bussey, S. Urban forest landscapes in the UK—Progressing the social agenda. Landsc. Urban Plan. 2000, 52, 181–188. [CrossRef]
- Klimanova, O.; Illarionova, O.; Grunewald, K.; Bukvareva, E. Green infrastructure, urbanization, and ecosystem services: The main challenges for Russia's largest cities. *Land* 2021, 10, 1292. [CrossRef]
- 73. Kontorovich, A.E.; Eder, L.V.; Filimonova, I.V.; Mishenin, M.V.; Nemov, V.Y. Oil industry of major historical centers of the Volga-Ural petroleum province: Past, current state, and long-run prospects. *Russ. Geol. Geophys.* **2016**, *57*, 1653–1667. [CrossRef]
- 74. Refinery Complex PJSC ANK "Bashneft" ("Bashneft-Novoil", "Bashneft-Ufaneftehim", "Bashneft-UNZP"). Available online: https://www.rosneft.ru/business/Downstream/refining/neftekompleksbashneft/ (accessed on 28 January 2023). (In Russian)
- 75. Information on Atmospheric Air Protection. Available online: https://rpn.gov.ru/open-service/analytic-data/statistic-reports/ air-protect/ (accessed on 28 January 2023). (In Russian)
- 76. Kagarmanov, I.R.; Urazgildin, R.V. Forest plantations of Ufa: The state and prospects of reconstruction with the use of poplar. *Vertical* **1997**, *2*, 97–101. (In Russian)
- 77. Boyko, A.A. Assessment of the stability of the birch development in the conditions of aerotechnogenic pollution of the environment. In *Materials of the II Competition of Scientific Works of Young Scientists and Postgraduates of the Ufa Scientific Center of the Russian Academy of Sciences of the Republic of Bashkortostan*; Zaitsev, G.A., Ed.; Gilem: Ufa, Russia, 2004; pp. 40–42. (In Russian)
- 78. Seydafarov, R.A. The characteristics and interconnections of adaptive response of *Tilia cordata* affected by technogenesis. *Tyumen State Univ. Her.* **2013**, *12*, 62–67. (In Russian)
- Zaitsev, G.A. Adaptations of conifers to technogenic environment as exemplified by Scots pine (*Pinus sylvestris* L.). Skvortsovia Int. J. Salicol. Plant Biol. 2020, 6, 54–56.
- Xie, B.; An, Z.; Zheng, Y.; Li, Z. Healthy aging with parks: Association between park accessibility and the health status of older adults in urban China. Sustain. Cities Soc. 2018, 43, 476–486. [CrossRef]
- 81. Wu, J.; He, Q.; Chen, Y.; Lin, J.; Wang, S. Dismantling the fence for social justice? Evidence based on the inequity of urban green space accessibility in the central urban area of Beijing. *Environ. Plan B Urban Anal. City Sci.* **2018**, 47, 626–644. [CrossRef]
- 82. Wei, F. Greener urbanization? Changing accessibility to parks in China. Landsc. Urban Plan. 2017, 157, 542–552. [CrossRef]
- You, H. Characterizing the inequalities in urban public green space provision in Shenzhen, China. *Habitat Int.* 2016, 56, 176–180. [CrossRef]
- Wu, J.; Chen, H.; Wang, H.; He, Q.; Zhou, K. Will the opening community policy improve the equity of green accessibility and in what ways?—Response based on a 2-step floating catchment area method and genetic algorithm. *J. Clean. Prod.* 2020, 263, 121454. [CrossRef]
- Nesbitt, L.; Meitner, M.J.; Girling, C.; Sheppard, S.R.J.; Lu, Y. Who has access to urban vegetation? A spatial analysis of distributional green equity in 10 US cities. *Landsc. Urban Plan.* 2019, 181, 51–79. [CrossRef]
- The Trust for Public Land. ParkScore 2017. Available online: http://parkscore.tpl.org/historic/2017_ParkScoreRank.pdf (accessed on 17 January 2023).
- Rigolon, A.; Browning, M.; Jennings, V. Inequities in the quality of urban park systems: An environmental justice investigation of cities in the United States. *Landsc. Urban Plan.* 2018, 178, 156–169. [CrossRef]
- Csomós, G.; Farkas, Z.J.; Kolcsár, R.A.; Szilassi, P.; Kovács, Z. Measuring socio-economic disparities in green space availability in post-socialist cities. *Habitat Int.* 2021, 117, 102434. [CrossRef]
- Komissarov, M.A.; Gabbasova, I.M. Snowmelt-induced soil erosion on gentle slopes in the southern Cis-Ural region. *Eurasian Soil Sci.* 2014, 47, 598–607. [CrossRef]
- Willberg, E.; Fink, C.; Toivonen, T. The 15-minute city for all? Measuring individual and temporal variations in walking accessibility. J. Transp. Geogr. 2023, 106, 103521. [CrossRef]
- 91. Piovesan, G.; Biondi, F. On tree longevity. New Phytol. 2021, 231, 1318–1337. [CrossRef]

- 92. Shekhar, S.; Xiong, H.; Zhou, X. (Eds.) Encyclopedia of GIS; Springer: Berlin/Heidelberg, Germany, 2017. [CrossRef]
- 93. Federal Law "On Providing Access to Information on the Activities of Government Bodies and Bodies of Local Self-Government". Dated 09 February 2009, N 8-FZ (as Amended and Added, Entered into Force on 14 July 2022). Available online: https://www.consultant.ru/document/cons_doc_LAW_84602/ (accessed on 18 January 2023). (In Russian)

Disclaimer/Publisher's Note: The statements, opinions and data contained in all publications are solely those of the individual author(s) and contributor(s) and not of MDPI and/or the editor(s). MDPI and/or the editor(s) disclaim responsibility for any injury to people or property resulting from any ideas, methods, instructions or products referred to in the content.